University of New Mexico UNM Digital Repository

Alamogordo News, 1900-1913

New Mexico Historical Newspapers

1-14-1905

Alamogordo News, 01-14-1905

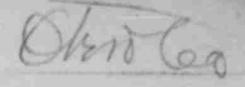
Alamogordo Print. Co.

Follow this and additional works at: https://digitalrepository.unm.edu/alamogordo news

Recommended Citation

Alamogordo Print. Co.. "Alamogordo News, 01-14-1905." (1905). https://digitalrepository.unm.edu/alamogordo_news/58

This Newspaper is brought to you for free and open access by the New Mexico Historical Newspapers at UNM Digital Repository. It has been accepted for inclusion in Alamogordo News, 1900-1913 by an authorized administrator of UNM Digital Repository. For more information, please contact disc@unm.edu.



1046 ALAMOGORDO

Vol. IX, No. 4.

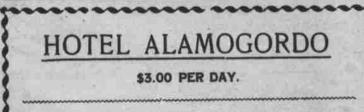
Alamogordo, Otero County, New Mexico, Saturday Morning, January 14, 1905.

Subscription Price, \$1.50









SPECIAL RATES BY THE WEEK OR MONTH. ALL OUTSIDE ROOMS.

Porter Meets All Trains.



Gent's Furnishings, Shoes, Hats, Neckwear and Shirts. Suits made to order, Shirts made to order and Underwear made to order. Samples on display large enough to see what you are buying. Good goods, everything guaranteed. Sold by one who knows how.



timber to assure a continuous output for twenty years to come.

"In the Sacramento Mountains there "In the Sacramento Mountains there were many snow falls this winter insur-ing an effectual water supply for the prisoners, who are kept here, for court ing an effectual water supply for the next year with its attendant good crops. "Otero County generally is prosperous. Its ranchers have plenty of feed with the best prospects for next year's growth of hay and range grass. Our is obliged to know the Paalms. It's all sister cities, Cloudcroft, and Tularosa, he has to do.

are both prosperous and growing. "Several valuable mineral finds have lately been made. Perhaps the most Interesting of these is the discovery of soda in large quantities. In all proba-bility a plant for the treatment of this soda will be installed the coming year." Papa, that everything is settled in re-gard to my wedding? Mr. Truesce-Xes, my dear, everything-but the bills! -Chicago Journal.

No comments necessary. Price 25c per box.

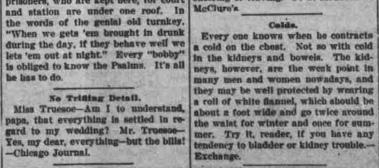
"Inclosed find money order for one dol-lar, for which please send me it's worth in Simmons Liver Purrifier, put up in tin boxes. I have used the modicine for thirty years."

THOS. H. REILLY. When a real meek man gets good and Jonesville, Ls. mad, he comes mighty near having ry. fits.-Atchieon Globe,

lets 'em out at night." Every

No Triffing Detail.

of icebergs of every size and shape that drift by day after day, charm of a lady named Coxedge, a resident ing the eye and cooling the summer of the island. The dock is remarkable phere. Sometimes they ground in the harbor mouth and prevent ships entering or leaving .- P. T. McGrath in McCluro's.



A Mean Bank. "Madam, you've already overdrawn "What's that?"

"You haven't any more money in the bank."

"The idea! A fine bank, I think, to be out of money because of the little he out of money because of the little Fre drawn! Well, I'll go somewhere





BAKING POWDER 25 OUNCES FOR 25c.

IS POSITIVELY GUARANTEED

by the manufacturers to be pure and healthful and absolutely free from adulterations of any nature whatsoever. Food prepared with it is free from Rochelle Salts,

Lime, Alum and Ammonia.

JAQUES MANUFACTURING COMPANY

CHICAGO

NEW YORK

KANSAS CITY

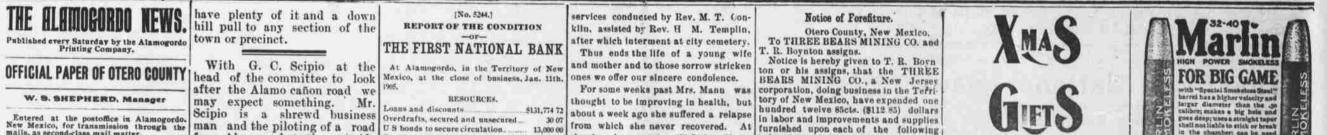
Bear tiful Books,

Holiday Presents,

brac, Manicure Sets

Perfumes, Brica-

and Booklets.



Entered at the postoffice in Al New Mexico, for transmission the mails, as second-class mail matter. through the

SUBSCRIPTION RATES. Per Year..... Six Months.

ADVERTISING BATES.

SPECIAL NOTICE.



Figure any way you will. it is the Judge knows exactly by foothills is the cheapest and the best. Rock crushing is all right, but we think it would be a little too much for our financial good men to talk about Alamo-good men to talk about Alamostrength. The cost of a crushing outfit would gravel lots of roadway not to mention, as Mr. George Warnock says, the cost of blasting rock and getting some to crusher. Then by wagon any time without having money tied up in a machine and lying

idle. Hauling gravel would give employment to quite a number of men and teams thus giving food to both man and beast market. This gravel mixed or Ala mogor do-let's keep him on top of our adobe soil say not more than six inches deep would in time become as hard as a quarry and then by occasional patching at a small cost we would have roads always. This plan of building roads was ema plan of building roads was em-

been the cheaper it certainly would have been done. By all means give us teams and wagons. The gravel is all right and we

of the Sacramentos could well be termed one of the crowning acts of his life. This road would Due from National Banks not regive an income to Alamogordo as lasting as the foothills by bringing the Sacramento moun-²⁰⁰₁₂₀₀₁ tain farmers nearer Alamogordo's

market. The plant to work the great soda deposits near Alamogordo Redemption fund with US Treasurer

No person is authorized to contract any bills or dobts against The Alamogordo gordo Printing Company, or to collect or receipt for any accounts due The Alamogordo News or the Alamogordo Printing Company without written au-thority from the undersigned. W. S. SMEPMERD, Manager. We see the biggest thing yet for Alamogordo We are just ho. Destroyments the second seco is almost an assured thing. This be the biggest thing yet for National Bank notes outstanding Alamogordo. We are just be-

> When Judge Mann goes abroad he never lets an opportunity

gining to grow.

slip to advertise his home-Alagentlemen, but the plan to haul gravel by wagons from the near. it is the Judge knows exactly gordo.

Millions in the soda deposits. a \$125,000 hotel, wagon road up Alamo cañon to the east side, E. P. & N. E. shops to be improved hauling we can stop or begin and enlarged, the Greig sanitarium proposition a probability and if your money is invested in town lots you are on the safe

side.

Now that Hon. W. A. Hawkins after three years of lingering illness.

played between Fort Worth and Dallas over a black waxy soil side ranchmen and farmers a and has given satisfaction and good route to market and if the the Fort Worth-Dallas road is Alamogordo Board of Trade will along the Texas & Pacific rail- make special efforts there will

from Alamogordo to the east side Premiums on U. S. Bonds. Bonds, securities, etc. Banking house, furniture and fixtures 25,758 44 Other real estate owned . serve agents Die from approved reserve agents Checks and other cash items Notes of other National Banks

Fractional paper currency, nickels and cents Lawful money reserve in bank, viz Specie.

Legal-tender notes 8.377 00 (5 per cent of circulation) 650.00 5240.511 21

100 05

10,000 00 Wharton, J. L. Lawson and F. J. Wellep.

4.376.47 12,400 00 Due to other National Banks. 823 98 Individual deposits subject to check. 171,989 11 Time Certificates of Deposit. 3,000 00 947 50 fice of the Probate Clerk, at Alamogordo, ertified checks ...

Cashier's checks outstanding 174 15 \$240,511 21 12th, 1905, the following resolutions Total. Territory of New Mexico (County of Otero 1 88;

I, Benj, Sherrod Cashier of the above named bank, do solemnly swear that the above statement is true to the best of my

knowledge and belief. BRNJ. SHERROD, Cashler. Subscribed and sworn to before me this 13th day of January, 1905. T. L. LANE.

Notary Public, Otero County , N. M. -Attest:

H. J. ANDERSON, A. P. JACKSON, Wm. A. HAWKINS,

OBITUARY.

Mrs. Lens Beard Mann was born at C. P. Downs, Secretary. Bloomtield, Ind., July, 1866, died at Alamogordo, N. M., January 11, 1905.

idence on Friday afternoon at 2 o'clock, drug store.

from which she never recovered. At furnished upon each of the following 200 00 the time she was taken Ill Judge Mann lode mining claims, to wit. The Charleston Lode Mining Claim, situated in the Silver Hill Mining Dis 7,300 00 was in Santa Fe attending supreme court and upon hearing of his wife's 646 45

trict, county of Otero, Territory of New serious illness he took a special from Mexico, adjoining the east side line of 20.979 58 Santa Fe to Alamogordo and was with the Lucky Lode Mining Claim, a more

 30,379.38
 Static Fe to Atamogordo and was with 15,554 06
 the bis wife when the end came. Besides the children and husband Judge Mann's father and mother were present at the death back The and mother were present at the
 the Lucky Lode Alining Claim, a more complete discription of the said Charles-ton Lode Mining claim will be found in the notice of location, recorded in book of mining claims, No. 1, page 419.

 death bed. The mother of the deceased, records of Otero county, New Mexico

Mrs. Geo. W. Beard, arrived Friday and, The Philadelphia Lode Mining Claim Mrs. Geo. W. Beard, arrived Friday morning from Central City, Neb., to attend the funeral. The father, Geo. W. Beard of Las Cruces, was ill and not able to be present. The pall bearers were: Byron Sherry, W. A. Hawkins, John Franklin, J. E.

adelphia Lode Mining Claim Denny tained in the notice of location, record ed in book of mining claims, No. 1 page Decords of Otero county, New ed in book of mining claims, No. 1 page 421. Records of Otero county, New Mexico, as will appear by proof of labor filed in the office of the probate cierk, ex-officio recorder, of said county, in order to hold said premises under the provisions of Sec. 2324 revised statutes of the United States, being the amount required to hold the same for the year ending December 31st, 1903. And if within ninety days from the service of At a meeting of the Court and County, officials of Otero County, held in the of-New Mexico, and Thursday, January

17th, 1905, the following resolutions were adopted: Whereas, Death has invaded the household of Judge Edward A. Mann and taken from him his beloved wife; therefore be it Resolved, That we, the Court and County officials of Otero County, New Mexico, extend to the bereaved husband

Never Disappoints.

Cures Grip In Two Days.

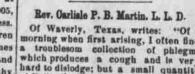
Dated at Brice, New Mexico, Jan. 3, 1905.

and the members of his family our First pub. 1-7 05 run 90 days. deepest sympathy and heartfelt sorrow in this the hour of their sad affliction; Resolved, That we will attend the "Many extensively advertised re-medies are failures when put to the test. Hunts Lightning Oil is an exception. Confidence in it is never misplaced-dis-

funeral services of the deceased; Resolved, That a copy of these resolutions be forwarded to Judge Mann.


Resolutions of Respect.

Byron Sherry, Chairman.



To Cure a Cold in One Day

Take Laxative Bromo Quinine Tablets. 6. 7. Low on every Seven Millon house sold in past 12 months. This signature, G. 7. Low box. 25c.



Toilet Sets, etc. M. H. WEBB EL PASO, TEXAS. ANYBODY with the first and the sentence I. JERZYKOWSKI "In'T L VEN SI" they book ran **Merchant Tailor** STEVENS RIFLES, PISTOLS AND SHOTGUNS Fine Tailoring a Specialty Next to Post Office, Alumogordo. G. A. COLLINS 112 San Francisco St., Santa Fe, New Mexico. Civil and Irrigation Engineer. Surveying and Mapping, Estimates Furnished. STEVENS FIREARMS 50 YEARS us lines and hide Parts J. STEVENS ARMS & TOOL CO. P. O. Box 4092 Chicepse Falls, Mass., U. S. A. cientific American We beg to announce to the people

We beg to announce to the people of Alamogordo that we are now in position to deliver Dawson Coal to any part of the city at a big reduction over last year's price. If you are interested in both the comfort and economical nide of the question you will ask us about THE BIG CUT IN THE PRICE OF COAL. Phone 46, Thomas & Seaman.



A749

judicial district she had resided here. Funeral took place from the family res-

LOCAL AND SO-FORTH

T A Mulchead formariy with R Pierce Company is now with the E F N E water service.

A prospective baver was to see O. F. Hartsfield's mins this week. The gen-leman spoke very favorably of the prop-

Regular communications of Sacra-mento Lodge No. 24, A F. & A. M., Thursday night on or before each full moon at 7:50 sharp.

E M Abbots received a message from This to failt um the

Talk with A. P. Jackson about grav-eling streets if you want to get some practical suggestions. Mr. Jackson has graveled some street way at his own ex-

matism.

we offer One Hundred Dollars Leward for any case of Catarrh that cannot be cured by Ball's Catarrh Cure. F. J. CHENEY & CO. Toledo, O. We, the undersigned, have known F. J. Cheney for the last 15 years, and be-lieve him perfectly honorable in all bus-tees transactious and financially able Spoiled Her Beauty. Harriet Howard, of 206 W. 34th St.

iness transactions and financially able to carry out any obligations made by his firm. Waldibg, Kinnan & Marvin, Wholesale Druggists, Toledo. O. Hall's Catarrh Cure is taken intern-ally, acting directly upon the blood and nuccus surfaces of the system. Testimonials sent free. Price 75 cents per bottle. Sold by all druggists. Take Hall's Family Pills for constipa-tion

"It did not kill me but I think it would if it had not been for Hunt's cure. I was tired, miserable and well nigh used up when I commenced using it for an old and severe case of Ectema. One . it yot and one box cured

> cur r g mankind CLIFTON LOWRENCE Helens, O. T.

At Presbyterian church Sunday, Jan. At presofterial cource Sunday, our 15. Sanday school at 10 a. m., sermon at 11 a m. and 7:30 p. m., Junior C R. at 3 p. m., Schor C. E. at 7 p. m. Sub-ject for morning sermon, "Baptism of Children." For evening, "Winning Souls for Christ." All invited.

A Grim Tragedy

is daily enacted, in thousands of homes, as Death claims, in each one, another as Death claims, in each one, another victim of Consumption or Pneumonia. But when Coughs and colds are proper-ly treated, the tragedy is averted. F. G. Hunty, of Oaklandon, Ind., writes: My wife had the consumption, and three doctors gave her up. Finally she took Dr. King's New Discovery for Consump-tion, Coughs and Colds, which cured her, and to day she is well and strong." duse r. lieves. Guaranteed at 50c and \$1.00 ov all Druggists. Trial bottle free.

Rev. R. P. Pope has been up on the Fresnal looking after a church building at Highrolis. Bro. Pope says the Bap-tists up there deserve more than a shack in which to worship.

The justice of peace and constable election Monday resulted as follows: For justice of the pace Wm. O'Biely 410, M. Phillips 85, Judge Baly a. For constable. Sam Ninume 446. C O Kream-er 55. O'Biely remived at court house box 215 and at Chituahuita box 105. Ninume at court house box 105. Mr. Barnes made a strong fight to

Greatly in Demand.

clew to the guilty parties.

Trials of Winter.

Fraternal sanitarium and to be

the territory, but could not convince Nimmo at courthouse box 397, at hushults box 97. the gentlemen of the board that the cattle below the 35th parallel were as

Pleasent And Most Effective. valuable as those above. The main ar-

Mr. Barnes was able to prove that to i N Jackson, ex county treasurer, and stie init Toresiay for Caldwell Tex se, their old home The move was on account of Mrs Jackson's health. Talk with A. P. Jackson about grav-Chaves county had berds of cattle just

head in favor of northern New Mexico. However, the double standard was ad-

practical suggestions. Mr. Jackson has graveled some street way at his own ex-pense. W H Jackson, formerly manager of the O M Lee & Co City Meat Market left Treeday for Hot Springs, Ark., where he goes for treatment for rheu-matism. However, the double standard was ad-hered to. The contentation of the gentlemen was for an \$8 a head rate, and Presi-dent McDonald presented the conditions stores, 25c., guaranteed. How's This? Nonday's election was not a political ditions in support of this most able and logical way. The reduction, while not be being and Sam Nimmo are men asked for, will be a being catarrh Cure. ditions in support of this value in a

The reduction, while not all the cow men asked for, will be a material aid to them as it cuts down the tax on every cow in the territory just about 7 cents per head, based on an average of

3-2 assessment all over the territory.

Messrs. Barnes and McDonald have Oldest established house in Alamogordo

Monday's justice of the peace and constable election was not without its will receive the benefit of their labors it The attorneys of Alamogordo and the compaign lie and Judge O'Beilly was compared by the target. The report was that Judge clerk's office Thursday at 10 a. m. out of respect and to make arrangements to attend the funeral of Mrs E A Mann. campaigo lie and Judge O'Reilly was seems as if the cattlemen could do no

To Oure a Gold in One Day. others do the work and he enjoy the Tableta. All druggists refund the money if it fails to cure. E. W. Grove's signature is on each box. 25c.

Pleasant unfurnished rooms in Avis Block for rent. Apply to Benj. Sher Some thief or thievet has taken from

Scipio's hardware store one Colts 45 rod. va und at \$15 and three boxes of knives. The boxes containing knives had from one or more and it is not known just how many knives were stolen. It is Billiard Balls. Billiard balls are made of Zanzibar bow many knives were stolen. It is thought that the revolver was taken lvory, the other ivory, known as the Bombay ivory, being too liable to crack at one time and the knives another. No or chip. The Zanzibar ivory is soft and therefore lasts better. The regu-

lation ball is two and three-eighths Do not permit yourself to be a victim to a cold or cough. They lead to pneu-monio, consumption and elsewhere. Be wise; use Simmons Cough Syrup. It inches in diameter, and a set of four Six spring of purest water, 30 costs about \$30. They are rough turned-that is, turned a little larger than the balls are to be when finished-and good houses-a bargain. cures conghs' heals the lungs and will keep you right have to enjoy the beau-ties of spring. are stored away in open crates for from sixteen to twenty-two months to

season the ivory after being turned and to allow any shrinkage to take Board of Trade Meeting. place before the balls are finished. If Special session of Board of Trade the balls were not seasoned in this Wednesday night with good attendance. Quite a bit of important business was considered. J. R DeMier made his re-

vicinity of Alamogordo for the location Smithius; in Italian, Giovanni Smithi

way they would be liable to shrink after they were finished, and, as they only shrink in the direction of the port of his St. Louis visit where he grain, they would become oval instead went to consult with the Fraternal of remaining round, as they should be, and it would be necessary to have them A. J. King, Jas. H. Laurie and J. R. turned again. DeMier were appointed as a committee

Many John Smiths.

In Latin, John Smith is Johanus

Ithas:


Inan St

Baurud Can

ware jar.

buy.

The ancient Egyptians wor man body and a cat's head. He have it taken at a uniform rate all over shrine was at the once famous city of the territory, but could not convince Bubastis. Hither an average of 700, 000 devotees resorted annu district delegation taking all the dead district delegation used the sphere of cats which had "quitted the sphere of T. J. Chamqers, Ed. Vindicator, Lib-erty, Texas, writes Dec. 25. 1602: "with pleasure and unsolicited by you. I bear testimony to the curative power of Bal, isrd's Horehound Syrup. I have need it in my family and cheerfully affirm it is the most effective and pleasantest reme-dy for osurds and colds I have ever maed "35c 50c and \$100. Sold by F. C. Boiland mains of these countless thousands of cats are to be seen, each wrapped in linen and sealed up in a red earthen-



The Ruling Passion. A gambler, on his deathbed, having seriously taken leave of his physician, who told him that he could not live beyond 8 o'clock next morning, ex-


erted the small strength he had left to call the doctor back, which having ac-complished with difficulty, for he could hardly exceed a whisper, "Doctor," said he, "T'll bet you 5 guineas f live till 9."- London Tit-Bits.



Mrs. Stowe's letter shows every woman how a home is undemed by female weakness and how completely Wine of Cardni cures that sick-ness and brings health and happi-ness again. Do not go on suffer-ing. Go to your druggist today and secure a \$1.00 bottle of Wine of Cardui. ANNE CARDU

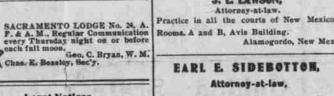
INS. CECELIA STOWE, Ornior, Hatre Hous Club

176 Warren Avenue, Outcoso, Ini., Oct. 22, 1902. For nearly four years I suffered from ovarian troubles. The do-ter insisted on an operation as the only way to get well. I, however, strongly objected to an operation. My husband feit disheartened as well as I, for home with a sick woman is a disconsolate place at best. A friendly drongsist advised him to get a bottle of Wine of Cardni for me to try, and he did so. Degran to improve in a few days and my recovery was very rapid. With-in eightson weeks I was another being.



PHYSICIANS AND SURGEONS. Office: Upstairs in the Gilbert Building ne 13. Alamogordo, N. M. GEO. C. BRYAN, M. D. PRACTICE LINITED To General Surgery and Diseases of Women Office Hours: 3 to 5 in the afternoon new First Nat. Bank building

C. H. Waldschmidt, PHYSICIAN and SURGEON. Office over Rolland's Drug Store. acres in cultivation. Good fences Alamorgordo, mmmmmmm A. J. Smith, Highrolls. J. L. LAWSON,



Legal Notices. Alamogordo,

Notice For Publication. J. E. WHARTON, Land Office at Las Cruces, N. M. Jan. 5, 1905. Notice is hereby given that the following-named settler has filed notice of his intention

For Sale Cheap.



Mountain Pine

and Red Spruce

Laths, Mine Props, Posts,

Poles, etc.

MBER



New Mex

Attorney at Law,

Alamogordo, New Mexico



day.

UNITED STATES LAND OFFICE, LAS CRUCES, NEW MEXICO.
LAS CRUCES, NEW MEXICO.
MAINE MARKING, NOTICE OF APPLICATION NOB TAL.
Marken MEXICO, NOTICE OF APPLICATION NOB TAL.
Marken MEXICO, NOTICE OF APPLICATION NOB TAL.
Marken MEXICO, Notice of a statistic of the source of the

tersection of lines 2-3 of the Shoo-Fly Lode of this survey and 1-2 survey No. 593 Providence Lode, belong ing to Claimant herein. Chiseled 1-1180 on side facing claim with s cross ϕ mark at point for corner. A mound of stone 18 inches high the base abarenide

A mound of stone is increasings two feet base alongside. The 1-4 corner of the North bound-ary line of Section 3 Township 22 S., Range 8 E, N. M. M bears S. 72 Deg. 16 Min. E., 730.8 feet distant.

Thence North 38 Deg. 20 Min, West variation 12 Deg. E. along line 2-1, Survey No. 593, Providence Lode as located on the ground, 300 feet to south end center, which is identical with the south end center of the location.

A porphyry stone \$x12x24 inches set 12 inches in the ground, chiseled S on side facing claim. C. T. R.

Then 300 feet in same direction to corner No. 2 which is identical with the S. W. Corner of the location. A the S. W. corner of the location. A porphyry stone 6xSx24 inches set 12 inches in the ground chiseled 2 on side facing claim, with a cross 1180 \clubsuit mark at point for corner. Mound of stone 18 inches high two feet base alongside.

Thence N. 39 Deg. 23 Min. E. variation 12 Deg. E. 1499.6 feet to corner No. 3.

A porphyry stone 4x10x24 inches set 12 inches in the ground, chiseled 3 on side facing the claim, with r 1180 cross + mark at point for corner Mound of stone 18 inches high, two

feet base, alongside, The N. W. Corner of the location. Mound of stone bears N. 38 Min. E 11 feet distant.

Thence from corner No. 3 S. 38 Deg 30 Min. E., variation 12 Deg. E. 300 feet to north end center.

A porphyry stone 6x6x24 inches set 12 inches in the ground, chiseled on side facing claim.

C. T. R. From which the north end center

of the location, a mound of stone bears N. 39 Deg. E. 10 feet distant. Thence in same direction 300 feet to corner No. 4.

A porphyry stone 4x12x24 inches set 12 inches in the ground, chiseled 4 on side facing claim with a cross 1180 + at point for corner. Mound of stone 18 inches high, 2 feet base. alongside. The N. E. corner of loca-tion mound of stones bears S. 41 Deg

E. 10 feet distant. Thence S. 40 Deg. 09 Min. W. variation 12 Deg. E. along line 4 - 1 o' survey No. 591, James Fiske Lode claimant herein, as located on the ground, 1119.06 feet to corner No. f which is identical with a corner of the location, which is also corner No 1 of survey No. 591, James Fisk Lode belonging to claimant, as located or the ground, also with corner No. 2 Shoo-Fly Lode of this survey. A porphyry stone 4x6x10 above the ground

S, S9 Deg. 11 Min. W. 1464.3 feet from | said section 3. % corner on N. line of said Section 3. Corner No. 4 is identical with the South West corner of the location. A porphyry stone 5x12x30 inches set 15 inches in the ground, chiseled

4 on side facing claim, with a cross 1180 ♦ mark at point for corner. Mound of stones 18 inches high, 2 feet base, alongside. Thence N. 38 Deg. 30

Min. W. variation 11 Deg. 30 Min. E., 300 feet to south end center; A porphyry stone 5x9x24 inches set 12 inches in the ground, chiseled S on North face, from which the C. T. R. south end center of the location, mound of stones, bears S. 45 Deg. 28 Min. W., 40 feet distant. At 566.2 feet intersects North boundary line of Section 3, Township 22 S., Range 8 E. at N. 89 Deg. 11 Min. E., 340 feet from the N. W. corner of said sec-tion 3, and S. 89 Deg. 11 Min. W.,

2279 feet from ¼ corner on said North boundary line of said Section 3. At 600 feet corner No. 1, the place of be

ginning Total net area of the Garnet Lede. sighteen and 79-100 (18.79) acres. This claim forms a portion of un surveyed Township 21 S., Range 8 East, and a part of the N. W. ¼ of Section 3, Township 21 S., Range 8 East, N. M. P. B. & M.

The location of this Mine is re-corded in the office of the Probate Clerk and Register of Deeds of the County of Otero, New Mexico, on Page 506 of Book 16 of Mining Lo ations.

Adjoining claims and their owners are as follows: On the North, the MaBelle Lode, of this survey, owned by claimant herein, also by an unsurveyed claim, name unknown, G. S. Moffett, Claimant. On the South by the Monarch Lode, unsurveyed, Germain De Menles, Claimant; East by the Providence patented lode, owned by Claimant herein; West by the New York lode, unsurveyed, P. A. Kelley, Claimant. No conflicting

laims known. Claimed along the center of the vein 1372 feet and 300 feet on each side of the vein; Claimed from the liscovery point along the presumed curse of the vein on the surface N. 15 Deg. 28 Min. E. 235 feet to North and center, and south 45 Deg. 28 Min. W. 1137 feet to the South end center of the claim. No. 3-The Shoo-Fly Lode.

Claimant applies for 1500 linear feet along the vein, lode or center of the Shoo-Fly Lode claim and 300 feet on each side of said vein, lode or center, except as hereinafter disclaimed.

Beginning at Corner No. 1. which 's identical with the N. E. corner of the location; also with Corner No. 2 survey No. 591, James Fisk patented lode, owned by claimant herein, as located on the ground. A granite stone 10x10x12 inches above the ground, chiseled 2 and 1 on sides 118(acing claims, 591 1180 with a pross + mark at point for corner. Mound of stone 18 inches high, 2 feet tase, alongside, from which the 1/4 corner of the north line of Section 3, Township 22 S., Range 8 East, of the N. M. P. B. & M., a porphyry stone 6x8x10 inches above ground. thiseled 1/4 on N. face bears S. 7 Deg. 09 Min. W., 437.8 feet distant. Thence N. 79 Deg. 15 Min. W. vari-ution 11 Deg. 59 Min. E., along line 2 - 1 of survey No. 591, James Fisk Lode, as located on the ground, 283.6 feet to North end center, which is identical with the North end center of the location. A porphyry stone 5x8x24 inches, set 12 inches in the ground, chiseled N on South tround, chiseled N on South face. Thence 305 C. T. R. feet in same tirection to corner No. 2, which is dentical with the N. W. corner of the location; also with corner No. 1. Tames Fisk patented lode, as located on the ground. Also with corner No. 5 of the MaBelle Lode of this sur-vey, a porphyry stone, 4x6x10 inchvey, a porpayry stone, 4x6x10 incn-is above the ground, chiseled 1 5 and 2 on sides facing 591 1180 1180 claims, with a rross ♣ mark at point for corner. Mound of stones 18 inches high, 2 feet base alongside. Thence S, 37 feet base along feet base alongside. Thence S, 37 feet base along feet balong feet base along feet balong feet Deg. 06 Min. W., variation 12 Deg. E, along line 3 - 1 MaBelle Lode of this along line 3 - 1 MaBelle Lode of this survey, and at 380.4 feet intersects line 2 - 1 of survey No. 593 of the Providence Lode, as located on the ground, at N. 38 Deg. 30 Min. 278.6 feet from corner No. 2 thereof as located on the ground; A porphyry stone 12x12x12 inches above the ground, chiaseled 2 on W. face. At Guest from 592 corners No. 2 in some 12A12X12 inches above the ground, chiaeled 2 on W. face. At 699.3 feet from 593 corner No. 2 in-tersects North boundary line of Sec-tion 3. Township 22 S., Range 8 E. at N. 89 Deg. 11 Min. 1672.3 feet from the N. W. corner of said Section 5 and S. 89 Deg. 11 Min. W. 945.7 feet from the ½ corner on North bound-ary fine of said sectior 3 at 1500 feet Corner No. 3, Limestone 8 x 12 x 24 inches set 12 inches in the ground, chiseled 3 on side facing claim with a 1180 cross 4 mark at point for corner. Mound of stone 18 inches high, 2 feet base, alongside; from which the S. W. corner of the location, mound of stones bears S. 38 Deg. W., 12 feet distant. Thence S. 79 Deg. 15 Min. E., varia-tion 11 Deg. 45 Min. E. at 138.7 feet Intersects line 2 - 3 of survey No. 593. 3 notches on East and 3 notches on West faces, bears S. 84 Deg. 23 Min. W., 320.2 feet distant. Thence from corner No. 1, N. 45 Deg. 28 Min. E., variation 12 Deg. E., 1372 feet to corner No. 2; A porphyry stone 4x10x24 inches set 12 inches in the ground, chiseled 2 on side facing claim, with a cross 1180 \oplus mark at polat for corner. Mound of stones 18 inches high, 2 feet base, along side. From which N. W. Corner of Inestion mound of stones, hears N. incention mound of stones, bears N. face, from which C. T. R. the south 25 Deg. 30 Min. W., 9 feet distant. end center of the location a mound end center of the location, a mound

Total net area of Shoo-Fly Lode, claimed, 13.388 acres. All that part of the Providence pat-

ented lode that lies within the bound-aries of the Shoo-Fly Lode, to-wit: 4.776 acres, is hereby disclaimed as a part of the Shoo-Fly Lode.

This claim is located on the N. W. % of Section 3, Township 22 S., Range 8 East, and Township 21 S. Range 8 E., unsurveyed, of the N. M. P. B.

& M The location of this Mine is recorded in the office of the Probate Clerk and Register of Deeds of the County 10 Otero, New Mexico, on Page 533 of Book 16 of Mining Loca-

Adjoining and conflicting claims

To Weak People :---

If you are thin, pale, lack energy, suffer with indigestion, nervousness and irritability, cannot sleep, and have no appetite, we guarantee that Vinol will make for you rich, red blood and restore your health and strength. If you will try Vinol and it does not help you, we agree to return your money. This shows our faith and fairness. Will you try it? Respectfully,

OW. E. WARREN & CO., Druggists



* BEAUTIFUL ALAMOGORDO *

Land Office at Las Cruces, within sixty days from the date of the first legal pub-18.164 acres, less area in conflict with survey No. 593, Providence patented lode; as located on the ground, 4.776 acres. Net area of Shoo-Fly lode, as claimed, 13.388 acres.

> FALL & MOORE, Att'ys., for applicant, Las Cruces, N. M., First Inst'n. 12 3 04

> > THE HOME OF VINCL

SPECIAL REPRESENTATIVE in this

ing. Salary \$21 weekly, with Expenses advanced each Monday by check direct from headquarters. Horse and buggy furnished when necessary; position per-manent. Address Blew Bros. & Co.,

Adjoining and conflicting claims and the owners thereof are as follows: 10-8-64.



The prettiest and most progressive town in southern New Mexico.

The Alamogordo Improvement Company Has for sale and lease fine garden tracts, fruit orchards, farms and town property at Alamogordo, Tularosa, La Luz and in the

Fertile Sacramento Mountains.

INVEST NOW AND DOUBLE YOUR MONEY

There is more Improvement going on in these towns than any oth-

ers in all New Mexico.

Apply to

The Alamogordo Improvement Co.,

among which are Guadalajara, Lake Chapala and Aguascalientes, which are high and dry, and every day in the year pleasant and every night cool.

FOR INFORMATION APPLY TO W. D. MURDOCK,

THE

Gen. Passenger Agent, Mexico City.



southwest, with all modern convenlences at reasonable rates, where you can keep cool and happy.

Private Baths. Passenger Elevator. Electric Bells.

100 Rooms. Hot and Cold Water

the city.

CHAS. & A. C. DeGROFF. **Owners and Proprietors.**

For Drunkanness, Opium, Morphine and Other Drun Using

NICHOLAS GALLES, Register.

WANTED.

county and adjoining territories, to rep-resent and advertise an old established business house of solid financial stand-

chiseled and on sides 1180 591 facing claim.

Thence S. 37 Deg. 16 Min W. varia tion 12 Deg. E. alongside 2-3 Shoo-Fly Lode of this survey, 380.4 feet to corner No. 1, place of beginning.

Length along the course of the veir and the center of said Lode claim 1499.6 linear feet and 300 feet on each side of the center ½ of the vein. Claimed from the discovery point along the presumed course of the veh on the surface S. 39 Deg. 23 Min. W 140 feet to S. end center, and N 39 Deg. 23 Min. E. 1359.6 feet to the north end center of the claim Said claim contains a total net area of Nineteen and (.936) acres (19.936)

This claim is located on unsurveyed land in Township 21 south Range 8 East of the N. M. P. B. & M. The location of this mine is record-

ed in the office of the Probate Clerk and Register of Deeds of Otero County. New Mexico, on Page 506 of Book 16 of Mining Locations.

Adjoining claims and owners are as follows:

tollows: On the north by the Battle-ax Lode. unsurveyed, W. B. Gibbs and Henry Cramer, Claimants. On the south by Providence patented lode and by the Garnet Lode of this survey, both owned by claimants herein. East by James Fisk patented lode and by the Shoo-Fly lode of this survey, both owned by claimants herein. On the West by an unsurveyed lode claim name unknown, owned by G. E. Mof-fet, claimant. No conflicting claims

No. 2-Claimant applies for 1372 linear feet along the vein, or lode being the cen-ter of the Garnet Lode Mining Claim and three hundred feet in width or each side of said vein or lode, said Garnet Lode claim being fully de scribed as follows:

Beginning at Corner No. 1. A porphyry stone 6x2x24 inches, set 12 inches in the ground, chiseled 1 on side facing claim with a Φ 1180 mark at point for corner. Mound of stone 18 inches high, 2 feet base, alongside. From which the S. W.

alongside. From which the S. W. corner of the location mound of stones bears S. 46 Deg. W. 90 feet distant. The N. W. Corner of Section 3. Township 22 S., Range 8 E. of the N. M. P. B. & M., a porphyry stone 4x9x18 inches above ground, chiseled 3 notches on East and 3 notches on

