# Spread and distribution pattern of *Sinanodonta woodiana* in Lake Balaton

Á. Benkő-Kiss<sup>(1)</sup>, Á. Ferincz<sup>(2)</sup>, N. Kováts<sup>(2)</sup>, G. Paulovits<sup>(3),\*</sup>

Received December 19, 2012 Revised February 17, 2013 Accepted March 5, 2013

# ABSTRACT

Key-words: Lake Balaton, Sinanodonta woodiana, biodiversity, biological invasion The exotic Chinese pond mussel (Sinanodonta woodiana) is the biggest bivalve in Europe, it was first reported from Lake Balaton in 2006. In 2011 summer relative abundance and biomass of S. woodiana and native unionids were recorded at 21 sampling sites, in order to analyse the speed of dispersion of the Chinese pond mussel and to reveal its possible ecological impacts on native unionids. GPS coordinates of the sampling sites were recorded, spatial distribution of the data shows that high abundances and biomass are characteristic along the northern shore of the lake. In the western part of the lake, in the Keszthely Basin, its biomass may amount to as much as 50-80% of the total unionid biomass. In this basin, comparing these data to the distribution of unionids measured in 1992/93, the impact of S. woodiana seems high, as A. cygnea has been replaced by S. woodiana and the ratio of A. anatina reduced from 17.8% to 8.6%. Taking into consideration that S. woodiana has so rapidly developed high relative abundance and biomass close to the supposed source of introduction and it has a high spread potential in the lake, future increase in population size (and dominance) can be expected.

## RÉSUMÉ

### Schéma de propagation et distribution de Sinanodonta woodiana dans le lac Balaton

Mots-clés : lac Balaton, Sinanodonta woodiana, biodiversité, invasion biologique L'anodonte chinoise (*Sinanodonta woodiana*) est le plus grand bivalve en Europe, elle a été signalée dans le lac Balaton en 2006. En été 2011, l'abondance relative et la biomasse de *S. woodiana* et des Unionidés indigènes ont été estimées dans 21 sites d'échantillonnage, afin d'analyser la vitesse de dispersion de l'anodonte chinoise et de révéler ses impacts écologiques possibles sur les Unionidés indigènes. Les coordonnées GPS des sites d'échantillonnage ont été enregistrées, la distribution spatiale des données montre que les fortes densités et biomasses sont rencontrées le long de la rive nord du lac. Dans la partie ouest du lac, dans le bassin de Keszthely, sa biomasse peut s'élever jusqu'à 50–80% de la biomasse totale des Unionidés. Dans ce bassin, en comparant ces données à la distribution des Unionidés mesurée en 1992/93, l'impact de *S. woodiana* semble élevé, *A. cygnea* a été remplacée par *S. woodiana* et le ratio de *A. anatina* réduit de 17,8%

<sup>(1)</sup> University of Szeged, Faculty of Agriculture, Institute of Farming and Rural Development, 6800 Hódmezövásárhely, Andrássy str. 15.

<sup>(2)</sup> University of Pannonia, Department of Limnology, 8200 Veszprém, Egyetem str. 10.

<sup>(3)</sup> Balaton Limnological Institute, Centre for Ecological Research, Hungarian Academy of Sciences, 8237 Tihany, Klebelsberg K. str. 3.

<sup>\*</sup> Corresponding author: paulovits.gabor@canet.hu

à 8,6%. Prenant en considération le fait que *S. woodiana* a si rapidement développé une grande abondance relative et une forte biomasse à proximité de la source supposée de l'introduction et qu'elle a une grande capacité de dispersion dans le lac, l'augmentation future de la taille de la population (et sa prépondérance) peut être attendue.

Chinese pond mussel, *Sinanodonta (Anodonta) woodiana* (Lea, 1834) has been reported as being invasive worldwide. The species is native to South-East Asia, and the Amur Basin in Eastern Russia (Graf, 2007; Watters, 1997). It has been accidentally imported to Europe along with Chinese white carp stocks. It is the biggest freshwater mussel in Europe, and has been observed in different habitats (rivers, lakes, channels, reservoirs) in Hungary and Europe since 1960. Its first occurrence in Hungary was reported by Petró (1984). It has been reported from other European countries as well, among others from Austria (Reischutz, 1998); Czech Republic (Beran, 1997), France (Girardi and Ledoux, 1989), Germany (Glöer and Zeittler, 2005), Italy (Manganelli *et al.*, 1998), Poland (Bohme, 1998), Romania (Sárkány-Kiss, 1986) and from Slovakia (Košel, 1995).

Its invasion success is attributed to its parasitic larvae, termed glochidia. These larvae are incubated in the female's modified gill chambers. Ripe glochidia of *S. woodiana* are released mainly in June–August. They are parasiting host fish, spending 7–10 days on it in 20–22 °C. Host specificity is low and European native fish species might serve as potential hosts (Douda *et al.*, 2012). It has been experimentally proven that glochidia might attach to juvenile fish, causing direct mortality (Báskay *et al.*, 1996), resulting in economic loss in fish hatcheries.

Due to its high growth ratio and reproductive potential, *S. woodiana* can become a serious competitor of native bivalves (Pou-Rovira *et al.*, 2009), which are a highly threatened group showing serious decline worldwide in the last decades (Bogan, 2008).

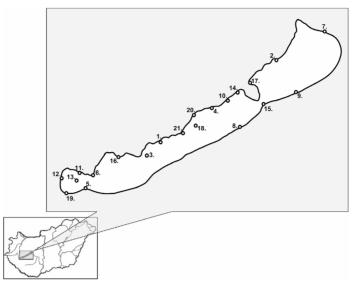
The species is quite tolerant to high siltation rates and relatively high water temperatures (Zettler and Jueg, 2006; Paunovic *et al.*, 2006; Kraszewski and Zdanowski, 2007). It was experimentally shown that filtration rate of *S. woodiana* is higher in comparison to *Unio douglasiae* at higher temperature (Kim *et al.*, 2011). Competition of *S. woodiana* is most possibly favoured by its overall stress-tolerance, assessed by biochemical markers such as cholinesterase enzyme activity (Corsi *et al.*, 2007).

Lake Balaton is the largest shallow freshwater lake in Central Europe. In addition to being a unique water body, it is also a multi-purpose lake which performs both economic and ecosystem services, these functions are most likely to be threatened by biological invasions. In the lake, *S. woodiana* was first reported in 2006 (Majoros, 2006). A detailed survey was carried out in 2011, to map its distribution, to describe its growth rate and spread potential and to make some conclusions about its ecological impact experienced so far.

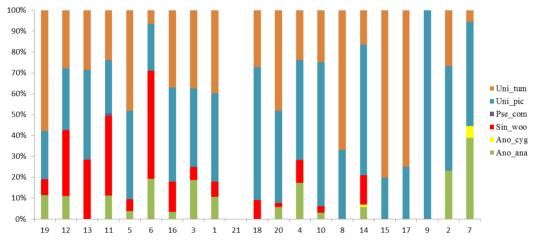
In 2011 summer, between 22–24 June, 21 sampling sites were investigated around the lake (Figure 1). The collection of the molluscs was done by scuba-diving method. With every dive, a  $40 \times 40$  cm surface was sampled, specimens (including native unionids) were collected by hand. Each sample consisted of 5 sub-samples, individual numbers and biomass data were summed to derive data given for each sampling site. After identification, the following parameters were recorded: length, width, height, (with 0.1 mm accuracy), living weight, wet weight, shell weight (with 0.1 g accuracy). No mussels were found at site 21, from the other 20 sampling sites, altogether 775 specimens were collected.

Figures 2 and 3 show relative abundances and relative biomass of unionids recorded in the 21 sampling sites. The highest *S. woodiana* ratio (in living weight) was found in site 6 (84.3%), and in sites 11, 12 (61.9 and 68%, respectively). Considering relative abundances, also site 6 seems the most 'infected', with 51.6%. Relatively high abundances were found at sites 11, 12 and 13: 38.0%, 31.5% and 28.6%, respectively.

Figure 4 shows the distribution of size classes. The population has the biggest specimens in the Western Basin, a specimen with the maximum length (130 mm) was also found here in the Western Basin, at site 12.

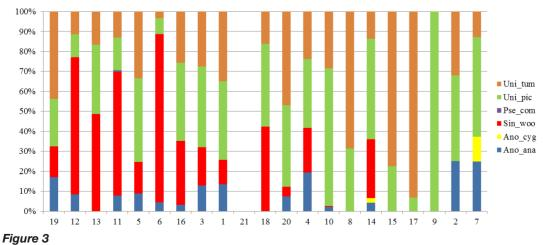


#### Figure 1 Location of sampling sites.

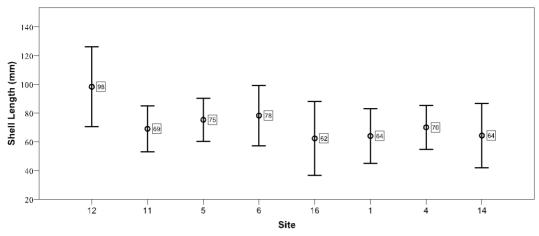


#### Figure 2

Relative abundances of native unionids vs. Sinanodonta woodiana in the sampling sites (abbreviations were constructed from the Latin names of the species, using the first 3 characters of genus and species names, like Sin\_woo= Sinanodonta woodiana).







#### Figure 4

Size distribution of Sinanodonta woodiana specimens in the sampling sites. (Only those sites are depicted where at least 3 specimens were found).

The distribution pattern clearly shows that the centre of introduction must have been on the west side of the lake. Most probably, *Sinanodonta woodiana* was introduced to the western basin along with vector fish from fishponds. It is generally agreed that exports of fish for commercial purposes (mainly carp species from East Asia) can be the main pathway of human-mediated dispersal (Watters, 1997).

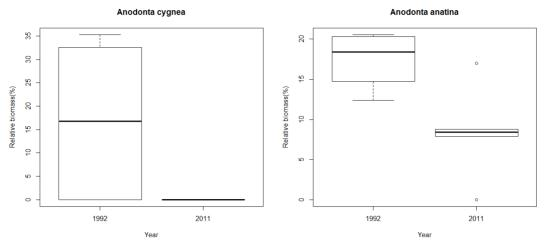
*S. woodiana* has developed an increasing population since the first observation (2006) in Lake Balaton. The biggest relative abundances and biomass could be found in the south part of the lake (Keszthely Basin), in some sites reaching 50-80% of the total unionid biomass. The experiences gained in other Hungarian areas (Tisza River, Körös River and ponds in the Southern region) showed, that the species might reach 80-90% of total biomass of unionid mussels in a few years (unpublished data). At this moment, this is not the case in Lake Balaton, however, the presence and biomass of *S. woodiana* will most likely increase in the future. Virtually, its impact on biodiversity is high but two possibilities have to be taken into consideration: (1) individual number/biomass of *S. woodiana* increase total number/biomass of unionids without disturbing native species' populations or (2) *S. woodiana* replaces native unionids.

In 1992-1993, a comprehensive study was conducted in Lake Balaton (Kiss, 1994), aiming at getting a general overview about community structure of unionids in the lake. Though this study used less sampling sites (only 11), in case of Keszthely Basin, where highest abundances of S. woodiana were detected during the 2011' survey, a good match was found between location of sampling sites. Means of relative abundance data of different sampling years (1992/93 and 2011) were compared using Mann-Whitney U-test. Analyses have been performed using R statistical environment (R Development Core Team, 2009). Using the 1992/93' survey as an indicative baseline dataset, it can be hypothesised that in the Keszthely Basin appearance of S. woodiana negatively influenced two native Anodonta species: Anodonta cygnea seems to be replaced by Sinanodonta woodiana and the ratio of Anodonta anatina reduced from 17.8% to 8.6% Although the decrease in the relative abundance ratio of A. anatina was obvious, the change is not significant (Mann-Whitney U test, U = -0.731; P = 0.548). As S. woodiana usually grows bigger than other unionids, the decrease of A. anatina in biomass is more significant: from 14.9 to 7.5% (Mann-Whitney-test: U = -2.173; P = 0.0317) (Figure 5). However, we have to stress that no direct relationship is proven between S. woodiana and the two species: it is also possible that A. cygnea has disappeared due to other environmental factors, and S. woodiana has just taken the 'empty' niche. Nevertheless, the fact that two native species have been negatively influenced, raises the likelihood of direct impact. S. woodiana exerts its ecological impact on native unionid community especially by competition: in Italy it has almost completely replaced A. anatina in some channels in North-Italy (Fabbri and Landi, 1999) or in Venezia province (Niero, 2003). Other authors

		_	TATATATETATET.						
Held, 1         17.57176         Held, 1           46.810641         17.57176         13.4           46.873873         17.95716         13.4           46.873873         17.95716         25.1           46.87852         17.527174         12.8           46.87845         17.527174         12.8           46.782852         17.527174         12.8           46.716508         17.3256661         8.8           46.74912         17.3256661         8.8           46.703068         18.116910         24.8           46.703068         18.116910         24.8           46.833407         17.829145         0.0           46.8333407         17.829145         0.0           46.802585         18.015319         0.0           46.8333602         17.792319         2.2           46.75336         17.297091         4.3           46.75335         17.298264         0.0           46.745332         17.298264         0.0           46.881250         17.297091         4.3           46.7483         8.4         4.3           46.73733         17.288209         0.0           46.881250         17.436252 <td< th=""><th>`</th><th></th><th>woodiana</th><th>_</th><th>complanata</th><th>picto</th><th>pictorum</th><th>tumidus</th><th>dus</th></td<>	`		woodiana	_	complanata	picto	pictorum	tumidus	dus
46.810641         17.57176         13.4           46.810641         17.57176         13.4           46.973873         17.57176         13.4           46.782852         17.527174         12.8           46.87874         17.57176         13.4           46.87874         17.526661         8.8           46.716508         17.326661         8.8           46.74912         17.321489         4.4           46.74912         17.321489         4.4           46.74912         17.321489         4.4           46.74912         17.321489         4.4           46.833407         17.829145         0.0           46.833407         17.829145         0.0           46.833407         17.829145         0.0           46.75336         17.792319         2.2           46.75336         17.792319         2.2           46.75336         17.298264         0.0           46.75331         17.298264         0.0           46.745392         17.247483         8.4           46.745392         17.247483         8.4           46.740510         17.863019         0.0           46.73733         17.4363252         3.1<	E	1839)	(Lea, 1834)		(Rossmasler, 1835)	(Küstle	(Küstler, 1853)	(Zelebor, 1851	; 1851)
46.810641       17.57176       13.4         46.973873       17.57176       13.4         46.87874       17.57174       12.8         46.87874       17.57166       19.3         46.87874       17.57174       12.8         46.87874       17.351489       14.4         46.716508       17.351489       4.4         46.716508       17.351489       4.4         46.74912       17.351489       4.4         47.03068       18.116910       24.8         47.03068       18.115319       0.0         46.833407       17.829145       0.0         46.89295       18.015319       0.0         46.89295       17.792319       22.2         46.75336       17.298264       0.0         46.75335       17.298264       0.0         46.7537139       17.298264       0.0         46.745392       17.298264       0.0         46.745392       17.436252       3.1         46.74633       17.436252       3.1         46.740510       17.863019       0.0         46.881250       17.436252       3.1         46.881250       17.4365342       17.0         <	RA RB	RA	RB R	RA RB	8 RA	RB	RA	RB	RA
46.973873       17.95716       25.1         46.782852       17.527174       12.8         46.7874       17.527174       12.8         46.7874       17.526651       8.8         46.74912       17.351489       4.4         46.74912       17.351489       4.4         46.74912       17.351489       4.4         47.03068       18.116910       24.8         47.03055       18.015319       0.0         46.833407       17.829145       0.0         46.8333407       17.829145       0.0         46.89295       17.792319       2.2         46.75336       17.792319       2.2         46.75336       17.792319       2.0         46.745392       17.792319       2.2         46.745392       17.298264       0.0         46.745392       17.298264       0.0         46.745392       17.298264       0.0         46.73139       17.298264       0.0         46.78485       17.436252       3.1         46.881250       17.9082       0.0         46.881250       17.4687876       0.0         46.881250       17.4687876       0.0         4	10.8 0.0	0.0	12.3 7.	7.2 0.0	0.0	39.4	42.2	34.9	39.8
46.782852       17.527174       12.8         46.87874       17.742505       19.3         46.716508       17.326661       8.8         46.74912       17.351489       4.4         46.73068       18.116910       24.8         47.03068       18.116910       24.8         46.74912       17.829145       0.0         46.833407       17.829145       0.0         46.833407       17.829145       0.0         46.833407       17.829145       0.0         46.833407       17.829145       0.0         46.75336       17.792319       2.2         46.745392       17.792319       2.2         46.745392       17.298264       0.0         46.737139       17.298264       0.0         46.737139       17.298264       0.0         46.73733       17.436252       3.1         46.881250       17.436252       3.1         46.881250       17.436252       3.1         46.881250       17.436252       3.1         46.881250       17.687801       0.0         46.881250       17.687801       0.0         46.881250       17.683342       17.0	23.3 0.0	0.0	0.0 0.0	0.0	0.0	43.0	50.0	31.9	26.7
46.87874       17.742505       19.3         46.716508       17.326661       8.8         46.716508       17.326661       8.8         46.74912       17.326661       8.8         47.03068       18.116910       24.8         47.03055       18.015319       0.0         46.833407       17.8275145       0.0         46.833407       17.820802       7.9         46.902585       17.098602       7.9         46.902585       17.308602       7.9         46.75336       17.308602       7.9         46.75335       17.298264       0.0         46.737139       17.298264       0.0         46.737139       17.298264       0.0         46.737139       17.298264       0.0         46.737139       17.298264       0.0         46.881250       17.436252       3.1         46.81250       17.436252       3.1         46.881250       17.4683019       0.0         46.881250       17.4683226       7.4         46.886367       17.6833226       7.4         46.86367       17.6833226       7.4         46.86367       17.643801       0.0   <	18.8 0.0	0.0	19.3 6.3	3 0.0	0.0	40.4	37.5	27.5	37.5
46.716508       17.326661       8.8         46.74912       17.351489       4.4         46.74912       17.351489       4.4         46.74912       17.351489       4.4         46.833407       17.829145       0.0         46.833407       17.829145       0.0         46.833407       17.829145       0.0         46.833407       17.829145       0.0         46.833407       17.792319       2.2         46.75336       17.792319       2.2         46.75335       17.298264       0.0         46.737139       17.298264       0.0         46.737139       17.298264       0.0         46.881250       17.47483       8.4         46.910510       17.827091       4.3         46.881250       17.436252       3.1         46.881250       17.436252       3.1         46.841323       17.683342       17.0         46.841323       17.6833226       7.4         46.866367       17.683226       7.4         46.866367       17.683226       7.4	17.4 0.0	0.0 2	22.4 10	10.9 0.0	0.0	34.5	47.8	23.8	23.9
46.74912       17.351489       4.4         47.03068       18.116910       24.8         47.03068       18.116910       24.8         46.833407       17.829145       0.0         46.833407       17.829145       0.0         46.833407       17.829195       0.0         46.833407       17.82919       2.2         46.83340       17.792319       2.2         46.745392       17.792319       2.2         46.745392       17.247483       8.4         46.737139       17.208602       7.9         46.737139       17.247483       8.4         46.745392       17.247483       8.4         46.745392       17.247483       8.4         46.745392       17.247483       8.4         46.737139       17.247483       8.4         46.81250       17.90822       0.0         46.881250       17.436252       3.1         46.881250       17.436252       3.1         46.841323       17.4362723       17.0         46.86367       17.687876       0.0         46.866367       17.683342       17.0         46.866367       17.6833226       7.4	3.8 0.0	0.0	15.9 5.8	8.0.0	0.0	41.9	42.3	33.4	48.1
47.03068       18.116910       24.8         46.833407       17.829145       0.0         46.833407       17.829145       0.0         46.902585       18.015319       0.0         46.902585       17.792319       2.2         46.7336       17.308602       7.9         46.75336       17.298264       0.0         46.737139       17.298264       0.0         46.737139       17.298264       0.0         46.737139       17.298264       0.0         46.910510       17.827091       4.3         46.81250       17.436252       3.1         46.881250       17.436252       3.1         46.881250       17.436252       3.1         46.881250       17.687342       17.0         46.881250       17.687342       17.0         46.86367       17.683342       17.0         46.866367       17.6833226       7.4         46.866367       17.643801       0.0         46.866367       17.643801       0.0	19.4 0.0	0.0	84.3 51	51.6 0.0	0.0	8.1	22.6	3.2	6.5
46.833407       17.829145       0.0         46.902585       18.015319       0.0         46.902585       17.792319       2.2         46.7336       17.308602       7.9         46.75336       17.298264       0.0         46.737139       17.298264       0.0         46.737139       17.298264       0.0         46.737139       17.298264       0.0         46.910510       17.827091       4.3         46.910510       17.827091       4.3         46.81250       17.436252       3.1         46.881250       17.436252       3.1         46.841323       17.687876       0.0         46.841323       17.687342       17.0         46.86367       17.683342       17.0         46.866367       17.683342       7.4         46.866367       17.683342       7.4         46.862367       17.643801       0.0	38.9 12.4	5.6 (	0.0 0.0	0.0	0.0	50.1	49.9	12.7	5.6
46.902585         18.015319         0.0           46.89295         17.792319         2.2           46.75336         17.792319         2.2           46.75336         17.298264         0.0           46.737139         17.298264         0.0           46.737139         17.298264         0.0           46.910510         17.298264         0.0           46.910510         17.298264         0.0           46.881250         17.436252         3.1           46.881250         17.436252         3.1           46.97333         17.687876         0.0           46.841323         17.687876         0.0           46.841323         17.683342         17.0           46.866367         17.263342         17.0           46.886367         17.683226         7.4           46.82809         17.643801         0.0	0.0 0.0	0.0	0.0 0.0	0.0	0.0	31.5	33.3	68.5	66.7
46.89295       17.792319       2.2         46.75336       17.308602       7.9         46.75335       17.308602       7.9         46.75392       17.247483       8.4         46.737139       17.298264       0.0         46.910510       17.827091       4.3         46.910510       17.9082       0.0         46.881250       17.436252       3.1         46.841323       17.687876       0.0         46.841323       17.687876       0.0         46.841323       17.687876       0.0         46.841323       17.687876       0.0         46.846367       17.687876       7.4         46.866367       17.683342       17.0         46.82609       17.643801       0.0	0.0 0.0	0.0	0.0 0.0	0.0	0.0	100.0	100.0	0.0	0.0
46.75336       17.308602       7.9         46.745392       17.247483       8.4         46.737139       17.298264       0.0         46.737139       17.298264       0.0         46.81250       17.298264       0.0         46.81250       17.9082       0.0         46.81250       17.9082       0.0         46.8485       17.436252       3.1         46.927223       17.687876       0.0         46.841323       17.687876       0.0         46.841323       17.687876       7.4         46.86367       17.683876       7.4         46.866367       17.683226       7.4         46.82809       17.643801       0.0	3.1 0.0	0.0	0.3 3.1	1 0.0	0.0	69.1	68.8	28.4	25.0
46.745392       17.247483       8.4         46.737139       17.298264       0.0         46.910510       17.827091       4.3         46.881250       17.9082       0.0         46.737133       17.9082       0.0         46.841250       17.436252       3.1         46.970513       17.436252       3.1         46.971233       17.687876       0.0         46.841323       17.687876       0.0         46.841323       17.687876       0.0         46.841323       17.687876       0.0         46.841323       17.687876       7.4         46.86367       17.683342       17.0         46.866367       17.6833226       7.4         46.82809       17.643801       0.0	11.3 0.0	0.0	61.9 38.0	0.0	9 1.4	16.4	25.4	12.9	23.9
46.737139       17.298264       0.0         46.910510       17.827091       4.3         46.881250       17.9082       0.0         46.78485       17.436252       3.1         46.97223       17.436252       3.1         46.97223       17.687876       0.0         46.841323       17.687876       0.0         46.841323       17.687876       0.0         46.841323       17.683342       17.0         46.86367       17.6833226       7.4         46.86367       17.683226       7.4         46.82809       17.643301       0.0	11.1 0.0	0.0	68.8 31.5	.5 0.0	0.0	11.6	29.6	11.2	27.8
46.910510       17.827091       4.3         46.881250       17.9082       0.0         46.881250       17.436252       3.1         46.78485       17.436252       3.1         46.927223       17.687876       0.0         46.841323       17.687876       0.0         46.841323       17.68342       17.0         46.841323       17.683342       17.0         46.84050       17.6833226       7.4         46.866367       17.683226       7.4         46.82809       17.6433801       0.0	0.0 0.0	0.0 4	48.7 28	28.6 0.0	0.0	34.7	42.9	16.6	28.6
46.881250       17.9082       0.0         46.881250       17.436252       3.1         46.927223       17.436252       3.1         46.927223       17.687876       0.0         46.841323       17.687876       0.0         46.841323       17.683342       17.0         46.841323       17.683342       17.0         46.82809       17.683226       7.4         46.82809       17.6433801       0.0	5.9 2.3	1.2 2	29.5 14.1	.1 0.0	0.0	50.2	62.4	13.7	16.5
46.78485         17.436252         3.1           46.927223         17.863019         0.0           46.841323         17.687876         0.0           46.710050         17.687876         0.0           46.841323         17.687876         0.0           46.84337         17.683226         7.4           46.86367         17.683226         7.4           46.82809         17.643801         0.0	0.0 0.0	0.0	0.0 0.0	0.0	0.0	22.6	20.0	77.4	80.0
46.927223         17.863019         0.0           46.841323         17.687876         0.0           46.710050         17.683342         17.0           46.866367         17.683226         7.4           46.82809         17.643801         0.0	3.4 0.0	0.0 3	32.2 14	14.6 0.0	0.0	39.1	44.9	25.6	37.1
46.841323         17.687876         0.0           46.710050         17.263342         17.0           46.866367         17.683226         7.4           46.82809         17.643801         0.0	0.0 0.0	0.0	0.0 0.0	0.0	0.0	6.7	25.0	93.3	75.0
46.710050         17.263342         17.0           46.866367         17.683226         7.4           46.82809         17.643801         0.0	0.0 0.0	0.0 4	42.3 9.1	1 0.0	0.0	41.6	63.6	16.1	27.3
46.866367         17.683226         7.4           46.82809         17.643801         0.0	11.5 0.0	0.0	15.5 7.7	7 0.0	0.0	23.8	23.1	43.7	57.7
46.82809 17.643801 0.0	5.8 0.0	0.0	4.8 1.	1.9 0.0	0.0	41.0	44.2	46.9	48.1
	0.0 0.0		0.0 0.0	0.0	0.0	0.0	0.0	0.0	0.0
Mean (%) 7.6 8.6	8.8 0.7	0.3 2	21.8 11.0	0.0	0.1	35.5	41.7	29.6	33.4

**Table I** Sampling sites, relative abundances (RA) and relative biomasses (RB) of mussels in Lake Balaton (2011).

Á. Benkő-Kiss et al.: Knowl. Managt. Aquatic Ecosyst. (2013) 408, 09



#### Figure 5

Decrease in biomass of A. cygnea and A. anatina in the Keszthely Basin, comparing 1992/93' and 2011' data.

(Paunovic *et al.*, 2006) also suggest that dominance of *S. woodiana* over native species can be a result of competition.

As concluding remarks, taking into consideration that *Sinanodonta woodiana* has so rapidly developed high relative abundance and biomass close to the supposed source of introduction and it has a high spread potential in the lake, future increase in population size (and dominance) can be expected in areas where the bottom is suitable for establishment.

## ACKNOWLEDGEMENTS

This study has been implemented through the CENTRAL EUROPE Programme (European Lakes Under Environmental Stressors, 2CE243P3). Special thanks go to Mr Pál Bui for the figures and maps.

### REFERENCES

- Báskay I., Dobó Z. and Pénzes B., 1996. Az amuri kagyló okozta glochidiózis vizsgálata. Állattani Közlemények, 9–14. (Glochidiosis caused by the mussel Anodonta woodiana woodiana Lea, 1834, in Hungarian).
- Beran L., 1997. First record of *Sinanodonta woodiana* (Mollusca, Bivalvia) in the Czech Republic. *Acta Societatis Zoologicae Bohemoslovenicae Praha*, 61, 1–2.
- Bogan A.E., 2008. Global diversity of freshwater mussels (Mollusca, Bivalvia) in freshwater. *Hydrobiologia*, 595, 139–147.
- Bohme M., 1998. Ein neuer Fundort der Chinesischen Teichmuschel (Sinanodonta woodiana) in Mitteleuropa. *Heldia, 2*, 166.
- Corsi I., Pastore A.M., Lodde A., Palmerini E., Castagnolo L. and Focardi S., 2007. Potential role of cholinesterases in the invasive capacity of the freshwater bivalve, *Anodonta woodiana* (Bivalvia: Unionacea): A comparative study with the indigenous species of the genus, *Anodonta* sp. *Comp. Biochem. Physiol. C* 145, 413–419.
- Douda K., Vrtílek M., Slavík O. and Reichard M., 2012. The role of host specificity in explaining the invasion success of the freshwater mussel *Anodonta woodiana* in Europe. *Biol. Invasions*, DOI:10.1007/s10530-011-9989-7.
- Fabbri R. and Landi L, 1999. Nuove segnalazioni di molluschi, crostacei e pesci esotici in Emilia-Romagna e prima segnalazione di Corbicula fluminea (O.F. Müller, 1774) in Italia (Mollusca Bivalvia, Crustacea Decapoda, Osteichthyes Cypriniformes). Quaderno di Studi e Notizie di Storia Naturale della Romagna 12, 9–20.

- Girardi H. and Ledoux J.C., 1989. Présence d'*Anodonta woodiana* (Lea) en France (Mollusques, Lamellibranches, Unionidae). *Bulletin Mensuel de la Société Linnéenne de Lyon 58*, 186–290.
- Glöer P. and Zeittler M.L., 2005. Kommentierte Artenliste der Süßwasser-mollusken. Deutschlands Malacologische Abhandlungen 23, 3–23.
- Graf D.L., 2007. Palearctic freshwater mussel (Mollusca: Bivalvia: Unionoida) diversity and the comparatory method as a species concept. P. Acad. Natl. Sci. Phil. 156, 71–88.
- Kim B.H., Lee J.H. and Hwang S.J., 2011. Inter- and intra-specific differences in filtering activities between two unionids, *Anodonta woodiana* and *Unio douglasiae*, in ambient eutrophic lake waters. *Ecol. Eng. 37*, 1957–1967.
- Kiss Á. 1994. Unionidae fajok előfordulása, biomasszája és növekedése a Balatonban. Report for the Balaton Research Foundation, pp. 15. (Distribution, biomass and growth of Unionidae species in Lake Balaton, in Hungarian).
- Košel V., 1995. The first record of Anodonta woodiana (Mollusca, Bivalvia) in Slovakia. Acta zoologica Universitatis Comenianae Bratislava 39, 3–7.
- Kraszewski A. and Zdanowski B., 2001. The distribution and abundance of the chinese mussel *Anodonta* woodiana (Lea, 1834) in the heated Konin lakes. *Arch. Pol. Fish.* 9, 253–265.
- Majoros G., 2006. Az amuri kagyló [Anodonta (Sinanodonta) woodiana (Lea, 1834)] megtelepedése a Balatonban és elszaporodásának várható következményei. *Halászat, 99*, 143–150. (Establishment of the Chinese pond mussel [Anodonta (Sinanodonta) woodiana (Lea, 1834)] in Lake Balaton and possible impacts of its proliferation, in Hungarian).
- Manganelli G., Bodon M., Favilli L., Castagnolo L. and Giusti F., 1998. Checklist delle specie della fauna d'Italia, molluschi terrestri e d'acqua dolce. *Errata ed addenda, 1. Bollettino Malacologico, 33*, 151–156.
- Niero I., 2003. Sulla presenza in Veneto e centro Italia di Anodonta woodiana woodiana (Lea, 1834) (Mollusca, Bivalvia). *Bollettino del Museo Civico di Storia Naturale di Venezia, 54,* 29–33.
- Paunovic M., Csányi B., Simic V. and Stojanovic B.C.P., 2006. Distribution of *Anodonta (Sinanodonta)* woodiana (Lea, 1834) in inland waters of Serbia. *Aquat. Invas.*, *1*, 154–160.
- Petró E., 1984. Occurence of Anodonta woodiana (Lea, 1834) (Bivalvia: Unionacea) in Hungary. Állattani Közlemények, 71, 181–191.
- Pou-Rovira Q., Araujo R., Boix D., Clavero M., Feo C., Ordeix M., Zamora L., 2009. Presence of the alien chinese pond mussel *Anodonta woodiana* (Lea, 1834) (Bivalvia, Unionidae) in the Iberian Peninsula. *Graellsia*, 65, 67–70.
- Reischutz P.L., 1998. Vorschlag fur deutsche Namen der in Osterreich nachgewiesenen Schnecken- und Muschelarten. Nachrichtenblam der Ersten Forarlberger Malakologischen Gesellschaft, 6, 31–44.
- R Development CoreTeam, 2009. R: a language and environment for statistical computing. Vienna, Austria: R Foundation for Statistical Computing. *Available at:* http://www.R-project.org.
- Sárkány-Kiss A., 1986. Anodonta woodiana (Lea, 1834) a new species in Romania (Bivalvia: Unionacea). Travaux du Museum d'Histoire. Naturelle "G.Antipa", 28, 15–17.
- Watters G.T., 1997. A synthesis and review of the expanding range of the Asian freshwater mussel Anodonta woodiana (Lea, 1834) (Bivalvia: Unionidae). Veliger, 40, 152–156.
- Zettler M.L. and Jueg U., 2006. The situation of the freshwater mussel *Unio crassus* (Philipsson, 1788) in north-east Germany and its monitoring in terms of the EC Habitats Directive. *Mollusca* 25, 165–174.