- 1 Beyond equilibrium: Re-evaluating physical modelling of fluvial systems to
- 2 represent climate changes
- 3 Edwin R.C. Baynes^{1,*}, Wietse I. van de Lageweg^{1,+}, Stuart J. McLelland¹, Daniel R.
- 4 Parsons¹, Jochen Aberle^{2, 7}, Jasper Dijkstra³, Pierre-Yves Henry², Stephen P. Rice⁴,
- 5 Moritz Thom⁵, Frederic Moulin⁶
- 7 Geography and Geology, School of Environmental Sciences, Faculty of Science and Engineering,
- 8 University of Hull, Hull, HU6 7RX, UK.
- 9 ² Department of Civil and Environmental Engineering, Norwegian University of Science and
- 10 Technology, Trondheim, Norway.
- 11 ³ Marine and Coastal Systems, Department Ecology and Sediment Dynamics, Deltares,
- 12 Boussinesqueg 1, Delft, the Netherlands.
- ⁴ Department of Geography, Loughborough University, Loughborough, LE11 3TU, UK.
- ⁵ Forschungszentrum Küste, Leibniz Universität Hannover/TU Braunschweig, Hannover, Germany.
- 15 ⁶ Institut de Mecanique des Fluides de Toulouse (IMFT), Université de Toulouse, CNRS-
- 16 INPT-UPS, Toulouse, France.
- 17 Leichtweiß Institute for Hydraulic Engineering and Water Resources, Technische Universität
- 18 Braunschweig, Braunschweig, Germany
- ^{*} Now at: Université de Rennes, CNRS, Géosciences Rennes UMR 6118, F-35000 Rennes, France
- ⁺ Now at: Antea Group Belgium, Rodelveldlaan 1, 2600 Antwerpen, Belgium

19

23 Abstract

24

25

26

27

28

29

30

31

32

33

34

35

36

37

38

39

40

41

42

43

44

45

46

47

The interactions between water, sediment and biology in fluvial systems are complex and driven by multiple forcing mechanisms across a range of spatial and temporal scales. In a changing climate, some meteorological drivers are expected to become more extreme with, for example, more prolonged droughts or more frequent flooding. Such environmental changes will potentially have significant consequences for the human populations and ecosystems that are dependent on riverscapes, but our understanding of fluvial system response to external drivers remains incomplete. As a consequence, many of the predictions of the effects of climate change have a large uncertainty that hampers effective management of fluvial environments. Amongst the array of methodological approaches available to scientists and engineers charged with improving that understanding, is physical modelling. Here, we review the role of physical modelling for understanding both biotic and abiotic processes and their interactions in fluvial systems. The approaches currently employed for scaling and representing fluvial processes in physical models are explored, from 1:1 experiments that reproduce processes at real-time or time scales of 10⁻¹-10⁰ years, to analogue models that compress spatial scales to simulate processes over time scales exceeding 10²-10³ years. An important gap in existing capabilities identified in this study is the representation of fluvial systems over time scales relevant for managing the immediate impacts of global climatic change; $10^1 - 10^2$ years, the representation of variable forcing (e.g. storms), and the representation of biological processes. Research to fill this knowledge gap is proposed, including examples of how the time scale of study in directly scaled models could be extended and the time scale of landscape models could be compressed in the future, the use of lightweight sediments, and innovative approaches for representing vegetation and biostabilisation in fluvial environments at condensed time scales, such as small-scale vegetation, plastic plants and polymers. It is argued that by improving physical modelling capabilities and coupling physical and numerical models, it should be possible to improve understanding of the complex interactions and processes induced by variable forcing within fluvial

- 48 systems over a broader range of time scales. This will enable policymakers and environmental
- 49 managers to help reduce and mitigate the risks associated with the impacts of climate change in rivers.
- 50
- 51 Keywords: fluvial, climate change, physical modelling, scaling, review, floods, ecosystems, tipping
- 52 point
- 53

1. Introduction

Global climate change is a grand challenge facing the Earth across numerous spatial and temporal scales (IPCC 2014; EEA 2017) and the supply of water through the river networks is critically important for the Earth's population (de Wit and Stankiewicz 2006). Expected impacts of climate change in fluvial and fluvially-affected systems such as river deltas and estuaries (Figure 1) include altered hydrological regimes and sediment fluxes (Nijssen et al. 2001; Syvitski et al. 2005), variations in biota distribution and growth patterns (Harley et al. 2006), and more frequent extreme events such as storm surges (Lowe & Gregory 2005), river floods (Garssen et al. 2015) and droughts (Garssen et al. 2014). Understanding and adapting to these potentially irreversible and detrimental impacts associated with new rates of environmental change and shifts in the frequency and magnitude of events associated with climate change is therefore a fundamental priority for potentially vulnerable fluvial environments, especially in regions where the human population is dependent on the local water supply (de Wit and Stankiewicz 2006). In fact, management of fluvial environments presents challenges in a changing climate, and requires an improved understanding of the feedbacks and interactions between the driving mechanisms at work.

71

72

73

74

75

76

77

78

79

80

81

82

83

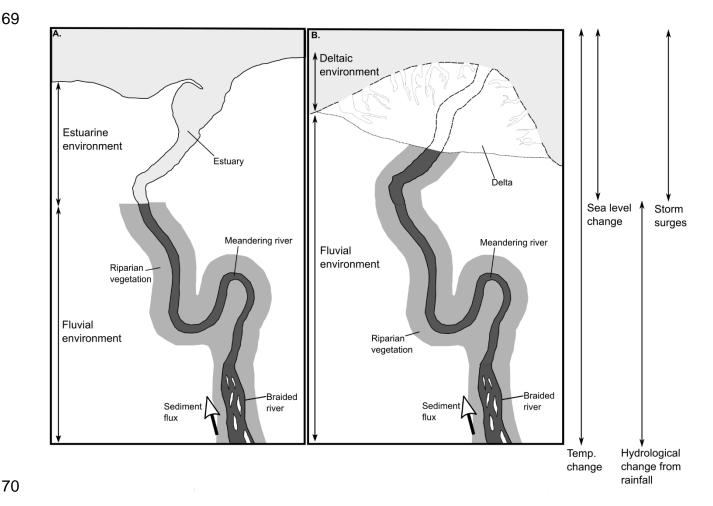


Figure 1: Schematic diagram to highlight the environments within the scope of this review paper, with an estuarine environment shown in (A) and a deltaic environment shown in (B). Potential climate change impacts in these systems are identified. See Table 1 for details of expected changes in the environments induced by climate change.

Physical modelling is an important tool in research on fluvial systems and an established technique for the design and testing of hydraulic structures. The high degree of experimental control in physical scale models allows for the simulation of varied, or rare, environmental conditions and hence measurements of conditions which cannot be measured in the prototype (i.e. the real site to be modelled). Moreover, physical modelling provides an essential link between field observations and theoretical, stochastic and numerical models which are required to predict the impact of environmental changes on aquatic ecosystems (Thomas et al. 2014). Physical modelling can therefore play a key role in the development of a better understanding of climate change impacts by improving our ability to predict these impacts and, in turn, help adaptation to climate change-related challenges (Frostick *et al.* 2011; Frostick *et al.* 2014).

Table 1: Details of expected climate change induced impacts on fluvial and fluvial-affected estuarine and deltaic environments. Physical modelling studies can be used to understand these processes and test possible adaptation strategies.

Climate induced	Predicted change	Associated impact on estuarine	Source
change in forcing		and fluvial environments	
Global mean surface temperature	By 2100: 0.3-1.7 °C temp rise (scenario RCP2.6*) 2.6-4.8 °C temp rise (scenario RCP8.5*)	Implications for vegetation growth in all environments	IPCC (2014)
Sea level rise	By 2100: 0.26-0.55 m (scenario RCP2.6) 0.45-0.82 m (scenario RCP8.5) 70% of coastlines worldwide experience change within 20% of global mean	Drowning of estuarine environments. Encroachment of saline water and associated impacts on biota. Increased aggradation of river deltas, accelerated channel and floodplain deposition and to higher channel avulsion frequency	IPCC (2014), Jerolmack (2009)
Storm surges	Largest increase in 50 year return period storm-surge height at UK coastline = 1.2 m (Scenario A2)	Increased risk from hazards (e.g. coastal flooding, coastal erosion) associated with storm surge events	Lowe and Gregory (2005)
Precipitation	Scenario RCP8.5: Increase in mean precipitation in high latitudes and equatorial Pacific. Decrease in mean precipitation in mid-latitudes Increase in extreme precipitation over most of mid-latitude landmasses and wet tropical regions become more intense and more frequent	Rivers: increased frequency and magnitude of higher peak flows, and possible prolonged drought periods with associated impacts for riparian vegetation distribution. Potential shifts in timing of seasonal hydrological regimes.	IPCC (2014), (Garssen <i>et al.</i> 2014; Garssen <i>et al.</i> 2015)
Waves	Latitude dependent: 0.6-1 m increase in 20 year return period wave height between 1990-2080 in NE Atlantic. Wave with 20 year return period in 1990 will have 4-12 year return period in 2080	Modification of the dynamics of estuarine and coastal systems	Wang <i>et al.</i> , (2004)

^{*} RCP2.6 and RCP8.5 refer to two end-member Representative Concentration Pathways for anthropogenic greenhouse gas emissions. RCP2.6 refers to a stringent mitigation scenario, and RCP8.5 refers to a scenario with very high greenhouse gase emissions (IPCC, 2014).

Physical scale models are a key tool to simulate and investigate complex processes and feedback mechanisms, with experimental designs that reflect the spatial and temporal scale of the problem under investigation. Such techniques have been used for more than 100 years to investigate the interaction among flow, sediment transport, morphology, and interactions with biota, enhancing the understanding of many different and complex sediment transport and morphological processes across different spatial and temporal scales (Kleinhans et al. 2015).

Physical modelling for climate change adaptation faces the challenge of incorporating, and scaling, non-linear responses across a range of temporal and spatial scales resulting from long-term changes in event frequency and magnitude. Until today, most physical models of the impact of climate change on the aquatic environment have been based on stationary boundary conditions reflecting a possible future climate state, with a simplified representation of the systems (i.e. single grain size sediment, or no biotic elements). Focusing solely on the final stage of a future scenario neglects that climate change may be a progressive process which develops over time (IPCC 2014; EEA 2017). In particular, the morphology of riverine, deltaic and estuarine environments will develop and change over time in response to long-term changing boundary conditions. To address the challenges related to climate change, it is crucial to develop an understanding of the complexity of the systems, and how the environments adapt over longer periods of time, whether this change is gradual or sudden, and how they behave under a different climate regime.

This review will examine current techniques and capabilities in physical modelling experiments for representing climate change induced impacts on aspects of fluvial systems such as hydrodynamics, sediment transport and morphodynamics. Firstly, this review provides a technical discussion of different modelling approaches and the formal scaling laws that they obey (section 2), before identifying the challenges that physical models face for representing variable forcing and the impacts of climate change within experiments (section 3). Section 4 provides detailed examples of recent 7

innovative approaches at the forefront of the physical modelling of environmental systems and howthese facilities might be developed in the future.

2. Scaling approaches and challenges in representing different time

scales in physical modelling

Figure 2 presents a schematic overview of different model types and their ability to replicate the relevant spatial and temporal scales of the prototype. In the discussion below, we explain the essence of each of these approaches, the scaling laws that they must successfully achieve and provide some examples of their application for the understanding of fluvial processes and systems.

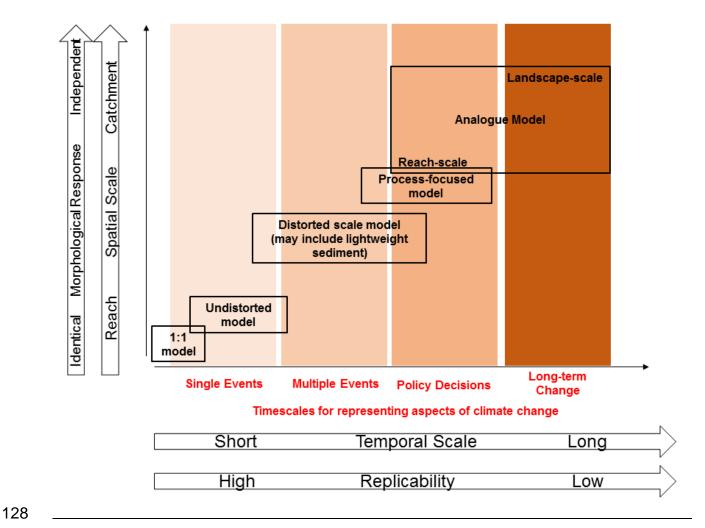


Figure 2. The relative application of different approaches for physical modelling, with different approaches being more appropriate for modelling processes over different spatial and temporal scales. Developed from Peakall et al. (1996).

In scaled models, the time passes generally faster than in the prototype, which makes them attractive for the study of climate change impacts. However, as will be outlined below, their design and the interpretation of results can be challenging because the hydrodynamic time scales are generally quite different from those for morphodynamic fluvial adjustments (Tsujimoto 1990), and the scaling of biota is even more uncertain. Models based on both geometrical and dynamic similarity (i.e. by scaling important force ratios; see below) are a well-established approach for designing hydraulic structures at larger spatio-temporal scales while distorted models (models with different geometrical scale ratios in the horizontal and

vertical directions), and relaxed-scale analogue models attempt to reproduce some selected
properties of the prototype (Peakall *et al.* 1996).

142

143

144

145

146

147

148

149

150

151

152

153

154

155

156

157

158

159

160

161

162

163

164

165

The scaling laws used to design physical models can be derived based on a dimensional analysis (Buckingham 1914; Barenblatt 2003). An important prerequisite for the design of a physical model is the dynamic similarity that ensures a constant prototype-to-model ratio of the masses and forces acting on the system (Einstein and Chien 1956; Yalin and Kamphuis 1971; Hughes 1993; Frostick et al. 2011), i.e. that the derived dimensionless parameters are equal in model and prototype. Important force ratios defining these dimensionless numbers can be obtained by considering inertia, gravity, viscosity, surface tension, elasticity and pressure forces, respectively. A perfect dynamic similarity for all possible force ratios cannot normally be achieved for model scales that deviate from the prototype scale since the same fluid (water) is used in both prototypes and models. This means that it is not possible to design a downscaled model so that the relative influence of each individual force acting on a system remains in proportion between prototype and model as outlined by e.g., de Vries, (1993); de Vries et al. (1990); Ettema & Muste (2004); Heller (2011); Hudson (1979); Hughes (1993); Sutherland & Whitehouse (1998) and Yalin (1971). Scale models need therefore to be designed in a way that maintains important force ratios whilst providing justification for neglecting other force ratios. Neglecting force ratios will result in scale effects if the model is operated at boundary conditions where the neglected force ratios are important; in other words, there will be a divergence between up-scaled model measurements and real-world observations. Scale effects become more significant with increasing scale ratio and their relative importance depends on the investigated phenomenon (Heller 2011), i.e. scale effects will have to be accepted.

In the following discussion of the different modelling approaches, it is assumed that the model studies are carried out with water as model fluid so that the ratio of fluid properties in model and prototype such as fluid density ρ_r , fluid dynamic and kinematic viscosity μ_r and ν_r , 10

respectively are equal to 1; the subscript r denotes the ratio between model (m) and prototype (p). Moreover, scale effects due to fluid temperature will not be considered although it is worth mentioning that Young and Davies (1991) used heated water (30° C) in their experiments in order to achieve closer similarity in Reynolds numbers. Finally, although beyond the scope of this review, experiments using dense fluids have been used to study grains at the threshold of motion (e.g. oil (Best 1998) and glycerol (Guerit $et\ al.\ 2014$)), and scaling for morphological processes in extra-terrestrial environments is also possible (e.g., aeolian dunes on Mars and Venus (Claudin and Andreotti 2006); morphological development on Mars (Kraal $et\ al.\ 2008$; Dietrich $et\ al.\ 2017$).

2.1.1:1 Physical models

Models that replicate the prototype with no reduction in dimensions can be described as 1:1 physical models (Figure 2). 1:1 models are mainly used to study physical processes at the smallest spatial and temporal scales under controlled conditions. Examples include experiments aimed at replicating flow turbulence structures in open channels to predict incipient motion and sediment transport (Shields 1936; Zanke 2003; Nikora *et al.* 2001; Hofland, Battjes, and Booij 2005; Grass 1971). Full-scale replication of the larger components of rivers such as channels, levees and bars requires a lot of space with associated high operational costs and these experiments are therefore rare. An example of a 1:1 model is provided by the Smart Levee project in which a river dike is replicated (Figure 3, http://www.floodcontrolijkdijk.nl/en/experiments). The full-scale physical model allows for experiments on piping, micro- and macro-stability, and flow slide in the absence of scale effects.



Figure 3. Example of a physical model of a river dike taking a 1:1 approach (http://www.dijkmonitoring.nl/en/projects/).

2.2. Undistorted models

Geometrical similarity means that all scales with dimensions of length x, y, z are equal: $r_x = r_y = r_z$ (Figure 2), and in *undistorted models* the geometry of the model is consistent with the geometry of the prototype. The most commonly used scaling approach for fluid flow in *undistorted models* is Froude-scaling, which requires similarity in the Froude number in model and prototype:

198
$$Fr = U/(gh)^{0.5}$$
 (1)

where U denotes the mean flow velocity, g the gravitational acceleration, and h the water depth. This scaling law, ensuring the constant ratio between inertia and gravitational forces in model and prototype, is most significant for open channel flows and ensures that the water surface will be adequately replicated in the model (Kobus 1978).

Considering a uniform open-channel flow with a fixed bed in a wide channel, i.e. a width to depth ratio > 30 so that the hydraulic radius can be replaced by the water depth h, dimensional analysis results in four important dimensionless parameters, which are the Froude number as defined above, the flow Reynolds number Re = Uh/v, the relative roughness k/h (with k = roughness length scale, which is often expressed in terms of the grain diameter d), and the slope S. Requiring Froude number similarity in model and prototype means that the flow Reynolds-number (Re) will differ between the model and prototype (it can be shown that for Froude-scaled models $Re_m < Re_p$). To avoid corresponding scale effects, the flow in both model and prototype needs to be fully turbulent so that viscosity effects are negligible. The roughness (or friction losses) can be scaled considering similarity in the Darcy-Weisbach friction factor or alternatively in the Chézycoefficient or Manning number, and the model slope equals by definition the prototype slope in undistorted models. Movable bed models represent a two-phase flow with a solid (particles) and fluid phase (Yalin 1959). While the flow is generally Froude-scaled, the similarity in sediment movement depends on a set of additional dimensionless parameters which are the grain Reynoldsnumber Re* = v_*d/v , densimetric Froude number (Shields-number) Fr* = $\rho v_*^2/[(\rho_s - \rho)gd]$, relative sediment density ρ_s/ρ , relative submergence h/d, and relative fall speed v_s/v_* (see Yalin 1971; Hughes 1993; Peakall et al. 1996 for details). Peakall et al. (1996; 2007) argued that the 90th percentile of the sediment grain size (D_{90}) should be used in the calculation of the grain Reynolds-number (Re*), as the coarsest grains contribute the most to the definition of the hydraulic conditions due to their impact on the roughness of the sediment surface. Recently, Kleinhans et al. (2017) argued that percentiles lower than the D_{90} can be used when the sediment mixture contains a wide range of grain sizes, as long as the percentile used protrudes above the viscous flow sublayer to contribute to roughness. In these definitions, ρ_s denotes the sediment density, v_* the shear velocity, and v_s the fall velocity.

203

204

205

206

207

208

209

210

211

212

213

214

215

216

217

218

219

220

221

222

223

224

225

226

227

To obtain perfect similitude for sediment transport processes in model studies using water as fluid (i.e., $\rho_r = v_r = 1$), all these quantities would have to be equal in the model and prototype resulting in:

$$232 Re_{*r} = d_r v_{*r} = 1 (2)$$

233
$$Fr_{*r} = \frac{v_{*r}^2}{(\rho_s - \rho)_r d_r} = 1$$
 (3)

$$234 \rho_{sr} = 1 (4)$$

$$235 \qquad \frac{h_r}{d_r} = 1 \tag{5}$$

236
$$\frac{V_{s,r}}{V_{\star_r}} = 1 = \frac{\sqrt{L_r}}{t_r}$$
 (6)

Equations (2) – (6) were formulated for unidirectional flow conditions for which the shear velocity can be determined via $v_* = (ghS)^{0.5}$ so that, for example, equation (3) can be written as:

240
$$\operatorname{Fr}_{r} = \frac{h_{r}^{2}}{(\rho_{s} - \rho)_{r} L_{r} d_{r}} = 1$$
 (7)

A general problem encountered in the scaling of shear velocity v- (or bed shear stress) is that this similitude assumes a flat bed. This is not necessarily the case because the bed topography of most riverine environments is characterized by bedforms or other morphological features (Hughes 1993), i.e. scale effects may be induced if such morphological features are not adequately reproduced or if d_r deviates from the vertical scale ratio h_r (Gorrick and Rodríguez 2014). Based on the similarity in Fr it becomes possible to derive the hydraulic time scale t_r (Kobus 1978):

$$248 t_r = \frac{L_r}{\sqrt{h_r}} (8)$$

For a non-distorted model $t_r = L_r^{0.5}$, indicating that time related to bulk flow processes in the model passes faster than in the prototype.

The mechanism for suspended sediment transport differs from the mechanism for bed load transport. This is reflected by the criterion defined by equation (6) corresponding to the ratio of settling velocity to shear velocity, i.e. the Rouse number, which is most important for suspension-dominated models. Such models are more common in coastal modelling applications than in alluvial river studies and require the reproduction of the uplift of particles due to turbulence induced by waves or currents, and their subsequent transport in the water column. In this context it is worth mentioning that, in the case of waves, such models require the consideration of different physical parameters in equations (2) - (6) than fluvial bed load models, such as the characteristic velocity $(gH_b)^{-0.5}$ instead of the shear velocity v^* and the breaking wave height H_b instead of water depth h (Hughes 1993).

Assuming Froude-similarity for the flow and inserting the corresponding hydraulic time scale given by equation (8) into equation (6) yields:

$$263 h_r = L_r (8)$$

i.e. the dynamics of the suspended load transport can only be modelled exactly using an undistorted model. Considering all scaling criteria, it is therefore only possible for one transport mode to be modelled following similarity criteria while the other mode will be affected by scale-effects (Hughes 1993). Nonetheless, physical model experiments that simulate both modes of sediment transport have been attempted (Grasso *et al.* 2009). If movable bed models need to be distorted, the distortions should not be so large that the type of sediment transport changes (i.e. from bed load to suspended load or *vice versa*).

When maintaining the similarity in sediment density $(\rho_s,_r = 1 \text{ or } (\rho_s - \rho)_r = 1)$, undistorted models fulfill the criteria given by eqns. (3) to (5) while violating the fall velocity (equation 6) and the grain-Reynolds number criterion (equation 2). The latter corresponds for this model type to $Re_T = L_r^{1.5}$ indicating that they should be operated in hydraulic rough conditions, i.e. $Re_T > 70$, to avoid scale effects arising through viscous forces as Re_T in prototype conditions

will be larger than in the model. Recent work has indicated that the value of $Re^* > 70$ to define hydraulically rough conditions may be overly conservative, with the value potentially as low as 15 (Kleinhans et al., 2017). An important limitation of this type of model in regard to the scale factor arises from the requirement to scale the sediment with the same factor as the model length scale. If, for example, fine sand is already present in the field, then this restriction could easily result in the requirement to use potentially cohesive sediments representing a problem due to the different properties of cohesive sediments compared to granular material. To minimize this problem, special materials may be used such as Ballotini® (non-cohesive glass microspheres with diameters as small as 45 μ m) or different model types as described below.

2.3. Distorted physical models

Distorted models are characterised by different horizontal and vertical length scales so that $S_r \neq 1$ (Figure 2). The distortion leads directly to scale effects in the flow field (see e.g. Lu *et al.* 2013; Zhao *et al.* (2013) and geometric similarity may be replaced by geometric affinity (De Vries 1993). Distortion is not acceptable in a model where the vertical velocity components are important, but vertically distorted models are acceptable for uniform, non-uniform and unsteady flow conditions with relatively slow vertical motion (Novak *et al.* 2010). For example, considering scale models of rivers, the horizontal dimensions involved are commonly much larger than the vertical dimensions and this will lead to unrealistic scale models if the vertical scale ratio (h_r) is selected equal to the horizontal length scale ratio (L_r) (De Vries 1993). Additional care needs to be taken in regard to potential scale effects due to water surface tension if the water depth in the model is low (Hughes 1993; Peakall and Warburton 1996; Van Rijn *et al.* 2011) or if the model is operated with varying background water levels (e.g., to simulate tidal effects) because the effect of wetting and drying bank material will change its behaviour (e.g., Thorne and Tovey, 1981).

The key issue in reproducing mobile bed morphology is sediment mobility. Particle size cannot be reduced to the same degree as the other x, y, z dimensions of the experiment relative to the prototype because properties such as incipient motion and cohesion of silt and clay are significantly different from those of sand and gravel (Lick and Gailani 2004). Given the small water depth and flow velocities in this model type, sediment mobility is typically lower than in the prototype or may even be below the beginning of sediment motion. Three methods have classically been applied to overcome this issue (Kleinhans et al. 2014): i) a vertical distortion of the model leading to increased gradients and a decrease of surfacetension effects (Peakall et al. 1996); ii) tilting of the bed, which further increases the gradient; or iii) the introduction of lightweight sediment. Vertical exaggeration of the model compared to the prototype has a range of effects on sediment transport, morphodynamics and resultant stratigraphy. Stronger bed gradients combined with small water depths affect the threshold for the beginning of sediment motion (Shields 1936; Vollmer and Kleinhans 2007), which cascades into differences in sediment sorting patterns between the model and the prototype (Solari and Parker 2000; Seal et al. 1997; Toro-Escobar et al. 2000; Wilcock 1993; Peakall et al. and Best 2007; Stefanon et al. 2010). In addition, it can be shown analytically that wavelengths, migration rates and amplitudes of river bars are a function of channel width-to-depth, sediment mobility as well as channel curvature, width variations and sinuosity (Struiksma 1985; Seminara and Tubino 1989; Talmon et al. 1995). This implies that any vertical distortion in the scale model will alter the morphology and resultant stratigraphy as seen in the prototype. The introduction of lightweight sediments results in similarity in both Re* and Fr* while violating intentionally the sediment density as well as the relative roughness criterion. As indicated by the name, this type of models makes use of model sediments with a lower density than the prototype sediment. For models focusing on bed load transport it may be reasonable to relax the criterion defined by equation (6). Low (1989) found in experiments

301

302

303

304

305

306

307

308

309

310

311

312

313

314

315

316

317

318

319

320

321

322

323

324

325

326

with lightweight materials of different specific densities $1 < \rho_s/\rho < 2.5$ and a grain diameter of d = 3.5 mm that the specific volumetric bed load transport rate q_s was related to $v \cdot r/v_{s,r}$ by a simple power relation and that $q_s \sim v^{*6}$ and $\sim v_s^{-5}$. Zwamborn (1966) argued that the Fr^* criterion (equation 3) is essentially the same as the $v \cdot r/v_{sr}$ -criterion and that a good similarity in river morphology can be expected between model and prototype if the latter criterion is used together with an appropriate friction criterion and near similarity in Re^* . More details in regard to the scaling laws considering or neglecting the fall-speed dependency for such models can be found in Hughes (1993) and Van Rijn et al. (2011).

2.4. Process-focused physical models

Here we introduce the term process-focused physical models (Figure 2) to describe *Densimetric Froude models* that relax the similitude in *Re*• (Eq. 2) whilst maintaining similarity in *Fr*• (Eq. 3), but do not have a particular target natural prototype in mind. These models allow the investigation of the processes and generic planform morphologies such as channel braiding by reproducing fundamental sediment transport processes such as bedload transport and exploring the sensitivity of processes and morphologies to different experimental conditions. Bed sediment must be mobile in the bedload regime to replicate gravel-bed rivers in nature and mobile in the suspension regime to replicate sandbed rivers, which is challenging due to cohesive effects for silt and clay if used to represent scaled down sand (Smith 1998; Hoyal and Sheets 2009). This class of models simplifies the representation of both discharge regimes and sediment properties using simple flow regimes (constant discharge or single events to represent annual floods) and a hydraulically rough bed to minimise scale effects, which conflicts with sediment mobility requirements. This conflict is generally solved by applying a poorly sorted sediment mixture in which the coarsest fraction ensures hydraulic rough conditions (Peakall *et al.* 2007; Van Dijk *et al.*

2012). Examples of process-focused models include the experiments aimed at river meandering by Friedkin (1945) and the braided river experiments by Ashmore (1988). Many practical applications of such models indicate their suitability in studying morphodynamic processes within river reaches as well as for coastal environments (Hughes 1993; Willson et al. 2007; Kleinhans et al. 2014).

There is an overlap between distorted models and process-focused models when similitude in Re_* may be close to specific natural protoype situations (Figure 2). Similarly, the point at which a process-focused model should be described as an analogue physical model is not always clear since it is not known when simplifications in sediment characteristics or discharge regimes make model behaviour differ significantly from a natural system.

2.5. Analogue physical models

The evolution of river morphodynamics over larger spatial and temporal scales is often investigated in so-called *analogue models* (Davinroy *et al.* 2012), which are designed to represent larger prototype environments over longer periods of time (Figure 2). *Analogue models* are designed to study analogies or 'similarity of process' between the model and prototype and are not designed to keep strict similarity in the above scaling criteria (Hooke 1968), although they can theoretically be classified according to the model types defined above. However, the aforementioned model types are generally stricter in terms of similarity criteria than *analogue models* for which the validation or 'effectiveness' (Paola *et al.* 2009) depends on the judgement of similitude in bed-sediment movement (Ettema & Muste 2004) or on the operator due to the lack of a specific methodology for describing the degree of morphodynamic and stratigraphic similarity in model studies (Gaines and Smith 2002). Yet, well-designed analogue models have been shown to be an essential tool for studying morphodynamic processes and stratigraphic expressions across a wide range of spatial

scales for different river channel morphologies and fluvially-affected coastal environments (Bruun 1966; Hudson 1979; Peakall *et al.* 2007; Green 2014; Bennett *et al.* 2015; Yager *et al.* 2015), despite violating the aforementioned scaling rules in many ways (Paola *et al.* 2009; Kleinhans *et al.* 2014; Peakall *et al.* 1996; Kleinhans *et al.* 2015).

Due to the large range in spatial and temporal scales covered by analogue models, two subgroups can be identified (Figure 2). First, analogue-reach scale models are process-focused physical models with an added degree of scaling relaxation. Examples include the introduction of alfalfa as vegetation into the models as a representation of vegetation effects in nature. A host of experiments has highlighted the important role vegetation can have in controlling bank erosion and river pattern formation under the simplest conditions (Tal & Paola 2007; Tal & Paola 2010; Braudrick et al. 2009; Van de Lageweg et al. 2010; van Dijk et al. 2013a). The addition of fine silica flour in the experiments of Peakall et al. (2007) and Van Dijk et al. (2013b) as the finest sediment into the models as a representation of cohesive silt and clay in nature can also be considered an analogue-reach modelling approach, and has been shown to lead to active meandering systems due to the added cohesion of incorporating fine grained material (Peakall et al., 1996; 2007; Kleinhans et al., 2014). The addition of nutshells has been used to represent low-density and highly-mobile sediment acting as floodplain filler (Tambroni et al. 2005; Hoyal and Sheets 2009; Van de Lageweg et al. 2016; Ganti et al. 2016). Similarly, a wide range of extracellular polymeric substances (EPS) has been introduced into models to represent biological cohesion (Hoyal & Sheets 2009; Kleinhans et al. 2014; Schindler et al. 2015; Parsons et al. 2016). For example, EPS has been used in analogue delta experiments to increase the range of natural morphodynamics processes that can be reproduced, by increasing the cohesion of the sediment material (Hoyal and Sheets, 2009). The polymer-sediment mix, developed at the ExxonMobil Upstream Research Company (Hoyal and Sheets, 2009) performed best in the presence of clay and sand, and the deltas produced during the experiments had geometries

377

378

379

380

381

382

383

384

385

386

387

388

389

390

391

392

393

394

395

396

397

398

399

400

401

characteristic of natural deltas composed of sandy noncohesive sediments, allowing experimental investigations of forcing factors such as sea-level rise on channel mobility and shoreline dynamics (Martin et al., 2009).

Second, analogue-landscape models represent the spectrum of scale models associated with the largest spatial and temporal scales shown towards the top right in Figure 2. Such models typically concern an entire landscape (e.g. delta or mountain range) and aim to explore its evolution across longer (e.g. geological) time scales. River-delta landscape experiments provide an example of this type of scale model (Figure 4). The analysis of this experimental data allowed the identification of a small, but significant, chance for the preservation of extreme events in the stratigraphy due to the heavy tailed statistics of erosional and depositional events (Ganti et al. 2011). This quantified understanding of the evolution of a river delta system under rising base level would only be possible using the analogue-landscape modelling approach, where processes characteristic of larger delta systems are replicated and monitored at high spatial and temporal resolutions that would be impossible in the field.

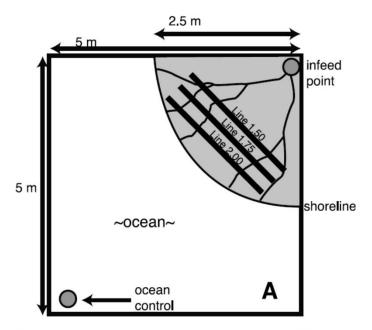




Figure 4. Example of an experiment using an analogue-landscape modelling approach (Sheets, Hickson, and Paola 2002; Ganti *et al.* 2011). (a) Schematic of the experimental set up. (b) Photography of the delta after 11 hours of experimental run time. From Ganti *et al.* (2011).

3. Challenges representing climate change impacts in physical models

The impacts of climate change, and more broadly, non-constant forcing, will affect fluvial systems over a range of time scales. Increased magnitude of individual events to millennial-scale shifts in long-term forcing dynamics such as the total volume and seasonal variations in annual precipitation and changes in the biological characteristics could have dramatic impacts on the state and

functionality of fluvial systems (Wobus, Tucker, and Anderson 2010). This section identifies the current challenges in representing these impacts on the fluvial environment using physical models.

3.1. Differing timescales of morphodynamic and hydrodynamic processes

Hydrodynamic processes usually occur at a much shorter time scale than morphodynamic processes and, as will be shown below, time scales related to different morphological processes do not necessarily coincide in physical models (Yalin 1971). This can, in turn, result in undesired scale-effects that become more significant with decreasing physical model scale (i.e. of the reproduction of the prototype) (Figure 2).

The determination of sedimentological time scales in movable-bed models is difficult and often subjective. In fact, the sedimentological time scale cannot be freely chosen as it results from the chosen scales of the other model parameters (Hentschel 2007) and, hence, depends on which scaling criteria are intentionally violated. Moreover, there is the need to distinguish between different time scales for different morphological processes such as individual grain movement ($t_{sg,r}$) and the evolution of the bed surface in the vertical ($t_{T,r}$) and horizontal (t_{Lr}) directions, respectively. Corresponding time scales are presented in general terms in Table 2.

Table 2. Time scales for bed load dominated models, $\rho r = \mu r = vr = 1$, and assuming $v^* = (ghS)^{0.5}$.

Time scale	Eq.	Criteria and comments	Source
$t_{sg,r} = d_r L_r^{0.5} h_r^{-1}$ $t_{sg,r} = L_r h_r^{-2}$	(10)	- individual grain movement	Yalin (1971)
$t_{sg,r} = L_r h_r^{-2}$	(11)	-individual grain movement - similarity in Re∗	Yalin (1971)
$t_{\eta r} = L_r h_r$	(12)	 similarity in dimensionless transport rate similarity in Re- porosity equal in model and prototype 	Yalin (1971)
$t_{\eta r} = L_r^{1.5} d_r^{-1} (1 - \phi)_r$	(13)	 similarity in dimensionless transport rate 	Hentschel (2007)
$t_{\eta r} = L_r^{2.5} h_r^{-2} (1 - \phi)_r (\rho_s - \rho)_r$	(14)	 - similarity in dimensionless transport rate - similarity in Fr⋅ 	Hentschel (2007))
$t_{\eta r} = L_r h_r^{1.5} d_r^{-7/6} (1 - \phi)_r$	(15)	 similarity in dimensionless transport rate similarity in Fr* near similarity in Re* 	Tsujimoto (1990)
$t_{Lr} = L_r^{1.5} h_r^{-1}$	(16)	- individual grain movement	Yalin (1971)

According to Yalin (1971), the movement of an individual bed load grain is governed by the geometrical scale of the particle diameter d and the kinematic scale v, respectively resulting in the time scales $t_{sg,r}$ defined by equations (10) and (11), where equation (12) results from the additional requirement of similarity in Re.

Considering the temporal development of a movable bed surface in a physical model, different scales in the horizontal and vertical directions need to be taken into account. For fluvial environments, the most common approach to derive the time scale for the formation of a movable bed surface is based on the comparison of the model response time to known prototype response times (Vollmers and Giese 1972; Kamphuis 1975; Einstein and Chien 1956). This is typically achieved by considerations of the variation of the bed surface level η in vertical direction with time and the volumetric sediment transport rate q, i.e. the Exner equation (Paola and Voller 2005; Coleman and Nikora 2009). Thus, the corresponding time scale can be defined according to Tsujimoto (1990) and Hughes (1993):

$$t_{\eta r} = \frac{L_r h_r \left(1 - \phi\right)_r}{q_r} \tag{17}$$

where ϕ denotes the porosity of the bed material. A similar formulation can be obtained considering the movement of river dunes assuming their geometrical similarity in model and prototype. Introducing the dimensionless volumetric bed load transport rate $q_* = q / (v_* d)$, equation (17) can be rewritten according to:

465
$$t_{\eta r} = \frac{L_r h_r (1 - \phi)_r}{q_{r} q_r v_{r}}$$
 (18)

- Assuming similarity in q^* in model and prototype (i.e. $q^*_r = 1$), equation (18) represents the basis for equations (12) to (15) in Table 2 for which it was assumed that $v^*_r = (h_r S_r)^{0.5} = h_r L_r^{-1}$ O.5. Note that for geometrically similar grains with a similar grain-size distribution $(1 \phi)_r = 1$ (Hentschel 2007). Also, for practical purposes, the sediment transport rate is often determined from existing bed load formulae. Using such relationships in equation (18), instead of a measured q^* , can result in different time scale calculations.
- 472 Equation (16) in Table 2 was derived by Yalin (1971) and describes the time scale related 473 to the evolution of the mobile bed surface in horizontal direction. This equation is based on 474 single grain movement considerations and the relation of the diameter scale with the 475 longitudinal scale.
- 476 Comparing the different time scales given in Table 2 it becomes apparent that

$$477 t_{\eta r} < t_{Lr} < t_r < t_{sar} (19)$$

i.e. the vertical evolution of the bed surface has the shortest time scale, followed by the longitudinal displacement of the grains and the hydrodynamic time scale. The longest time scale is for the individual motion of a grain (Peakall, Ashworth, and Best 1996). Other time scales than those discussed here may be derived based on the consideration of the evolution of morphodynamic features such as meander bend migration rate, floodplain

evolution and biological development (Tal and Paola 2007; Kleinhans *et al.* 2014, and references therein).

The time scales can also be linked to the bed-load models defined above. In *undistorted* similarity models with unidirectional flow $t_{sg,r} = t_{\eta r} = t_{Lr} = L_r^{0.5}$, which is equal to the hydraulic time scale t_r . Geometric similarity models therefore offer the opportunity to study the effects of hydrographs on bed evolution. The time scales for *distorted lightweight models* can be derived as $t_{sg,r} = (\rho_s - \rho)_r^{-2/3}$, $t_{\eta r} = h_r^3 (1-\phi)_r (\rho_s - \rho)_r^{-2/3}$, $t_{Lr} = h_r^2 (\rho_s - \rho)_r^{-1}$ thereby assuming $q_{r^*} = 1$ and that bed shear stress can be determined from the depth slope product.

The time scales for *process-focused models* are defined by equations (14) and (15) where the latter formulation by Tsujimoto (1990) was derived by considering the Manning-equation, i.e. by considering additional similarity in bed roughness. Time scales for models with suspended load were summarized by e.g. Hughes (1993) and Van Rijn *et al.* (2011), but in almost all cases a morphological time scale of suspended models was derived corresponding to $t_{\eta r} = h_r^{0.5}$ (where the vertical length scale characterizes wave characteristics). These similarity conditions can result in rather impractical scaling ratios, especially when considering both vertical and horizontal directions, and result in a challenge in developing strictly scaled models containing both sediment and water.

3.2. Representing variable forcing and sequences of events

Future climate regimes are anticipated to be characterised by increased variability and higher frequency and magnitude of extreme events such as river flooding (Table 1, Figure 5). Due to the difficulties in scaling unsteady flows and sediment transport in physical models (see section 3.1), there are few physical modelling studies exploring sequences of multiple floods (e.g. Braudrick *et al.*, 2009). In terms of improving our understanding of the impact of climate change on fluvial environments, it would be particularly relevant to investigate variations in hydrograph characteristics (i.e. duration, magnitude and frequency) over time scales that are similar to the system recovery time 26

for morphodynamics and vegetation. All systems have a characteristic time scale for recovery following a perturbation (Brunsden and Thornes 1979). This time scale can range from $>10^3$ years in erosive bedrock settings (e.g. canyons; Baynes et al. 2015) to $10^1 - 10^2$ years in alluvial depositional fluvial environments (e.g. sandur plains; Duller et al. 2014) due to the relative differences in the mobility of sediments, although larger systems typically take longer to fully recover following a perturbation (Paola 2000). This illustrates that the timing of sequences of flood events relative to the time scale of recovery is as important in driving evolution and change in fluvial environments as the magnitude of individual flood events (Figure 5). With an increased frequency of extreme events, this recovery timescale may be threatened, with subsequent events of possibly greater magnitude occurring before the system has fully recovered from the initial perturbation with potentially unknown consequences. Thus, the accurate representation of non-constant forcing and the relative importance of sequences of events within physical models remains an important goal for the development of the understanding of fluvial system response to future climate scenarios. Traditionally, flood events are represented in physical models at the event scale by triangular hydrographs with possibly an asymmetry between the rising and falling stages (e.g Lee, Liu and Cheng, 2004). The gradual increase and decrease of discharge are reproduced by stepped hydrographs with the number of steps for each hydrograph strongly dependent on the complexity of the flume control equipment (Lee et al. 2004; Ahanger et al. 2008). Sequences of flood events modelled on a particular system, or the long-term evolution of a system driven by a long-term shift in the magnitude or frequency of forcing are rarely

represented in physical models (Figure 5).

508

509

510

511

512

513

514

515

516

517

518

519

520

521

522

523

524

525

526

527

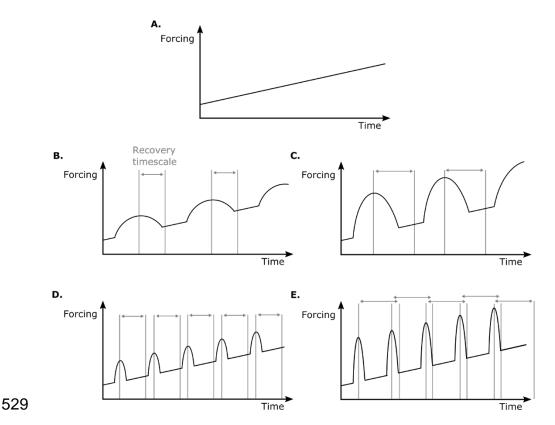


Figure 5. Conceptual diagram indicating different forcing regimes in fluvial and fluvially-affected systems such as river deltas and estuaries under climate change. (A) A progressive increase in a constant forcing over a long time scale (e.g. sea level rise, or increase in biostabilisation as a result of temperature increase). (B) A forcing regime characterised by infrequent and low-magnitude extreme events, superimposed on the progressive trend shown in (A). (C) A forcing regime characterised by higher magnitude extreme events, but of the same frequency, compared to (B). (D) A forcing regime characterised by extreme events of the same magnitude as (B), but occurring more frequently. (E) A forcing regime characterised by extreme events that are both more frequent and of a higher magnitude compared to (B). The typical time for the system to recover back to equilibrium conditions is shown in grey in B-E. Due to frequency and magnitude of the extreme events in (E), the system has never fully recovered before the subsequent extreme event, placing the system in a constant state of transience.

3.3. Representing biology and timescales of biological change

Currently, most hydraulic facilities are not well suited to work with living organisms. These facilities may therefore result in biota being stressed by one or more environmental factors including inappropriate water chemistry (salinity, pH, dissolved oxygen, inorganic carbon), water temperature, substrate (physical and chemical properties, soil saturation), lighting (composition, intensity, timing), and flow characteristics (depth, velocity, drag). The health and behaviour of living plants may also be affected by biological considerations, including insufficient nourishment (type, quantity, and 28

timing), competition for resources amongst individuals and, potentially, the introduction of pathogens. Johnson et al., (2014a) provide a review of these main stressors and their management in flume facilities. Of course, plants are often stressed in their natural environment by competition for resources and by other ecological and biological interactions. Their interactions with their environment are variable and complex, such that there is no ideal stress-free state that must be mimicked. Nevertheless, a basic goal of most experimental work will be to reproduce in the flume behaviours that are typical in nature and, in that case, low levels of stress are desirable, or the development of surrogates that accurately replicate plant/microbial activity and can be time scaled. Most plants are able to tolerate a range of environmental conditions, with fatality beyond limiting thresholds. As conditions become less optimal, but sub-lethal, the plant will adapt, potentially altering the way in which it interacts with the flow. We know very little about these adaptations and what they mean for hydraulic performance, but existing work suggests that the relations are likely to be complex, especially where multiple stressors are present (Puijalon et al. 2007). Demonstrating that vegetation is not physiologically or behaviourally stressed during experiments should be a standard element of any physical modelling experiment involving live plants. Without that assurance it is difficult to be confident that measured hydraulic and morphodynamic responses can be properly assigned to treatment effects, not abnormal behaviour caused by the physical modelling environment. While it may be relatively easy to detect serious ill-health or the death of a plant that is part of a flume experiment, earlier stages of decline that affect the plants interaction with the flow, may go undetected, potentially undermining the results obtained. This leads to the identification of two key challenges for investigating plant-flow-sediment interactions: i) developing protocols that can be used to monitor plant health or stress levels during physical modelling experiments, and ii) developing a fuller understanding of how

550

551

552

553

554

555

556

557

558

559

560

561

562

563

564

565

566

567

568

569

570

571

572

573

574

health and stress levels affect key plant structures, physiological responses and behaviours

that are relevant to flow and sediment interactions. Meeting these challenges would provide a basis for making objective decisions about how stressed a plant is and whether the level of stress is sufficient to affect its biomechanical behaviour as that affects its interactions with the flow and therefore the integrity of an experiment.

From a scaling perspective, of primary interest is the role of the hydraulics as a driving force for the growth and, hence, the geometrical and mechanical properties of plants and biofilms. Hydrological modifications, driven by climate change, especially in terms of flood intensity

and frequency, are very likely to also modify plant diversity and distribution (Garssen *et al.* 2015). Importantly, the time scales associated with plant and biofilm growth in the field are very large when compared to the time scales of physical modelling experiments in the laboratory. For photosynthetic biofilms in rivers, for example, growth cycles are associated with time scales of around 30 days, which correlates approximately to inter-flood periods in the field (see e.g. Boulêtreau *et al.*, (2010)). Macrophytes or riparian vegetation generally develop and grow over much longer time scales. For biofilms, another issue is the extreme versatility of this biological agent, whose growth and composition adapts very quickly to flow conditions during growth; for example, Graba *et al.*, (2013) demonstrated that in steady-flow growth experiments the biofilms optimized their mechanical properties to fit the imposed steady forcing, and were very easily detached by a slight increase of flow velocity. Incorporating flow unsteadiness associated with typical discharge fluctuations then

Plants and biofilms can be simplified and represented by some physical or chemical surrogates. As far as plants are concerned, the use of physical surrogates offers the opportunity to better control the interactions between aquatic vegetation and a changing hydraulic environment, without the issue of phenotypic plasticity typical from biotic systems (Read & Stokes 2006; Nikora 2010). However, the development of surrogates relies on the good understanding of the plant biomechanical properties and requires therefore extensive 30

becomes important for growing representative laboratory biofilms.

field data collection prior to the main experiments (Nikora 2010). Although recent works are relying more and more on plant surrogates (see Johnson *et al.*, (2014b) for a non-exhaustive list), only a few studies investigated the surrogate design process for complex shaped aquatic plants, such as the work carried out by Paul and Henry (2014), and this process is yet to be developed for freshwater aquatic vegetation.

4. Innovative approaches and required future developments to represent climate change impacts in physical models.

4.1. Bridging the timescale gap

The range of physical modelling approaches highlighted in Figure 2 have worked well for both small and large spatial and temporal scales. At the event scale, 1:1 physical models have proven invaluable tools to examine the effects of storm wave on flooding risk and safety (Figure 3). More extreme storm wave and river flood events are projected as a result of climate change (Table 1). The current hydraulic facilities are however expected to incorporate these more extreme events in their experiments seamlessly by adjusting their test scenarios to include the latest climate projections (e.g., wave height). Other than potentially running into size limitations of the hydraulic facility (i.e. larger events require larger facilities for 1:1 modelling), these more extreme events do not require additional scaling compared to default extreme event tests. This observation indicates that no problems are foreseen in representing more extreme events associated with climate change in hydraulic facilities.

Also at larger spatial (landscapes) and temporal (>10² years) scales, *analogue* models have worked well leading to agenda-setting research and understanding of landscape evolution processes (Hasbargen & Paola 2000; Turowski *et al.*, 2006; Tal & Paola 2007; Bonnet 2009). *Analogue* models can act as a tool for exploration, due to the ability to simplify aspects of a complicated system and explore the behaviour of targeted processes under controlled conditions (Bonnet 2009). The freedom

given by foregoing the strict scaling laws can potentially allow innovative experiments to develop an understanding of systems that are manipulated in ways that would not be possible using a strict scaling approach, such as coastal dynamics and response to sea-level rise (Kim et al. 2006) or the exploration of different sequences of events on the overall system behaviour (e.g., Ganti et al. 2011). It is important to note that *analogue models* are exclusively fit for these 'thought-provoking' experiments and hence our primary tool for investigating processes, interactions and feedbacks across longer ($>10^2$ years) time scales relevant for climate adaptation purposes (Figure 2). Intermediate time scales (10^1 - 10^2 years) have proven difficult to represent in physical models to date, leaving us with a timescale gap in physical modelling capabilities. Yet, in the context of climate change adaptation for planning and policy purposes, the evolution of fluvial systems due to climate change over intermediate time scales is most prevalent and urgent (Figure 2). Depending on the exact timescale or process of interest, undistorted, distorted and process-focused models may provide physical scaling approaches to study the fluvial system at hand. Undistorted and distorted scaled models are best suited to investigate individual and short-lived events due to the minimum compression of spatial and temporal scales (Figure 2). As a consequence, these types of physical models should be used to further our understanding of the projected changes in magnitude and frequency of short-lived events and process interactions, extending the individual event scale covered by 1:1 models. Similarly, process-focused and perhaps some distorted and analogue-reach physical models are best placed to condense the timescales represented in analogue models in an effort to study the effects of intermediate timescales of climate change in fluvial systems (Figure 2). At these interdecadal timescales, the effects of variable forcing, sequences of events and biological interactions are dominant (Garssen et al. 2014; Garssen et al. 2015) but poorly understood drivers of fluvial system behaviour. Bridging the intermediate timescale gap will thus require an effort to implement these drivers in the appropriate physical models for researchers to be able to study the effects of climate change across intermediate timescales. Below, we provide examples of studies on variable forcing, sequences of events, lightweight sediment and biology and we discuss how they can

625

626

627

628

629

630

631

632

633

634

635

636

637

638

639

640

641

642

643

644

645

646

647

648

649

be applied to better represent climate change at intermediate timescales specifically and expand the future physical modelling capability more generally.

653

654

655

656

657

658

659

660

661

662

663

664

665

666

667

668

669

670

671

672

673

674

675

651

652

4.2. Variable forcing and event sequences

Recently, Martin and Jerolmack (2013) have advanced the the knowledge of bedform dynamics for non-stationary flows, including the difference in the scaling of morphodynamic and hydrodynamic processes (Section 3.1). The processes associated with the growth of bedforms following an abrupt increase in discharge and their decay following an abrupt decrease in discharge are complex and very different (Martin and Jerolmack, 2013). The former relies on gradual collision and merging of small structures towards larger ones, while the latter relies on the formation of secondary small scale structures that cannibalize progressively the large structures formed earlier during the rising stage (Martin and Jerolmack 2013). The timescale of the bedform response under these conditions is proportional to the reconstitution time, defined as $T_r = V/q_s$ where V is the volumetric sediment displacement for the bedform adjustment and qs is the sediment flux (Martin and Jerolmack, 2013). The reconstitution time is a function of the equilibrium bedform heights, and celerities under the initial and secondary discharge magnitudes, such that taller and longer bedforms take longer to return to equilibrium following an abrupt change in discharge. Additionally, the mechanism and characteristics of the forcing change (i.e., discharge) was found to be important in setting the mechanism of bedform response on the channel bed (Figure 6). Dependent on the rate of a gradual increase and decrease in the discharge (Figure 6a-b), bedforms either respond through a phase of hysteresis or through a linear response of the length and height (Figure 6c-f). Under the 'fast flood wave' conditions, the timescale response of the bedform adjustment is shorter than the timescale of flood wave discharge, forcing the hysteresis response. These observiations following their experiments

under variable forcing allowed Martin and Jerolmack (2013) to propose a simple model framework for the quantitative prediction of bedform adjustment timescale and the occurrence of bedform hysteresis in natural rivers during individual or sequences of events. This innovative example demonstrates the future potential for physical models in advancing the understanding of the processes and response of fluvial systems under variable forcing conditions, aiding the understanding of the possible impacts of climate change. The identification of response timescales of morphodynamic processes to individual events (i.e, Martin and Jerolmack, 2013) can act as a starting point for evaluating the response to sequences of multiple events of different frequencies and magnitudes (Figure 6).

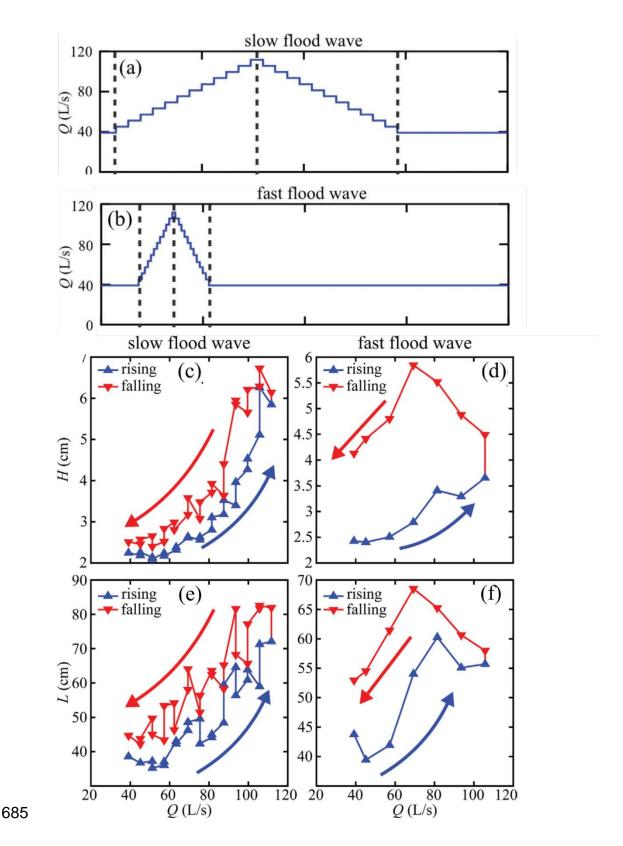


Figure 6. Comparison of bedform dynamics under different variable discharge regimes. (a) Hydrograph simulating a slow flood wave. (b) Hydrograph simulating fast flood wave. (c-d) Evolution of bedform height during the hydrographs. (e-f) Evolution of bedform length during the hydrographs. A clear hysteresis is apparent in the evolution of the bedforms during the fast flood wave, due to time lag of response of the bedforms is greater than the timescales of the flood waves. Adapted from Martin and Jerolmack (2013).

Differences in sediment transport rate for different magnitude and duration flood events would not necessarily mean that the order of events would not be important for experiments investigating sequences of events. However, the reorganisation of bed morphology either in terms of bedform size or bed structure through events will impact on the state of the system for the next event, which means that the order of events could be significant and this should be addressed in flume experiments that investigate longer time scales.

4.3. Lightweight sediments

Lightweight materials have been used to study local erosion processes such as scour development downstream of weir structures (e.g., Ettmer, 2006, and references therein), bridge piers and abutments (Fael et al., 2006; Ettmer et al., 2015) and the impact of jets (e.g. Rajaratnam & Mazurek 2002). The latter studies, in particular, made use of the fact that erosion processes are accelerated when lightweight sediments are used instead of natural fluvial sediments, i.e. that the equilibrium dimensions of the scour can be reached faster, allowing the time scales of study to be extended (Figure 2). At a larger scale, Willson et al., (2007) reported on a distorted scale model focusing on river and sediment diversions in the lower Mississippi river delta with $L_r = 1.12,000$ and h_r = 1:500 and a model sediment with a density ρ_s = 1050 kg/m³ covering 77 river miles and an area of about 3526 square miles. In this model, the flow was scaled via the Froude law and the lightweight sediment was scaled based on considerations for the incipient motion of the particles so that incipient motion and resuspension were similar in model and prototype. The resultant sediment time scale was given by the authors with 1:17,857 (one year of prototype time equals roughly 30 minutes of model time). This model was run for different scenarios, including sea-level rise, and used to enhance the general understanding of the impact of planned measures for US State and Federal Agencies (Willson et al., 2007). Such approaches, specificially using lightweight sediment to reduce the time scale of the environmental processes in the physical models can extend the timescale of scaled models

692

693

694

695

696

697

698

699

700

701

702

703

704

705

706

707

708

709

710

711

712

713

714

715

(Figure 2) to bridge the gap in modelling capabilities over the timescale relevant for climate change.

4.4. Representing biology

Time scales associated with the growth and behaviour of vegetation are inherently difficult to downscale in physical models using *undistorted* or *distorted* models. Therefore, it is more convenient to use living or artificial surrogates within the analogue modelling approach, where the effects of vegetation in the system are replicated, but not necessarily directly. Plant surrogates also offer new possibilities to test hypotheses in the context of changing fluvial systems. Johnson *et al.*, (2014b) detailed the various benefits and the limitations of using inert physical surrogates, and these points will therefore not be detailed here. Yet, surrogate development is still in its infancy and depends on a detailed knowledge of the morphology and biomechanics of the species of interest, and we present here some of the major issues yet to be tackled, in the context of changing fluvial systems.

The morphology and mechanics of aquatic plants can vary based on seasonal patterns. In flume experiments, the potential interaction between the different time scales such as the seasonal growth and the time between active and inactive hydrological regimes needs to be considered. In the case of experiments involving time compression (*analogue* or *process-focused models* always active/in flood, see e.g. Paola (2000)) effects due to seasonal changes of plant characteristics may be lost. A good understanding of the plant biomechanical properties requires the use of a solid dataset from real-life conditions (Nikora 2010), collected using well identified techniques (Henry 2014; Henry, 2018). Additionally, the required level of complexity of a plant surrogate is still uncertain, as it is critical not to simply redesign the plant structure (Denny 1988). The understanding of the existing structural organisation of a plant is key to the identification of the environmental factor that defined it, and should highlight the features to be reproduced in an experiment, depending

on the processes and scales to be investigated. The most important part in a design process, i.e. performance tests, should be conducted systematically to ensure that the dynamic behaviours of the surrogate correspond to the original criteria, i.e. the reproduction of the process observed in nature (flexibility, plant to plant interaction, effect on sediment transport). The application of models without scaling to address questions relating to climate change has some limitations because model time is no faster than prototype time, but for understanding some interactions between organisms and their surroundings, there are no satisfactory scaling relationships (e.g. Wilcock et al., 2008). Kui et al., (2014) present results from the StreamLab experiments that are used to elucidate the ecogeomorphic feedbacks between riparian tree seedlings and flood events. These 1:1 physical models investigate the use of flood releases to control invasive vegetation, however this type of model has the potential to improve our understanding of the response of trees and other organisms to extreme events that could be associated with climate change. In theory, it is possible to scale down plant properties within the distorted scale modelling approach, which may lead to a distortion in time and/or space of the hydraulic model (Johnson et al., 2014b). In practice, no such work has been published to the best of our knowledge, and investigations related to scaled plant properties are just about to start. The

For plants, several studies have relied on the use of *alfalfa* because of its size and growth time scale fit with a downscaling approach to physical modelling of sediment and flow dynamics and their interactions with vegetation. This analogue modelling approach leads to floodplains vegetated by a single species that resembles a very fast growing tree (Figure 7).

interaction of this new distorted 'plant time scale' with the other time scales applying to

sediment transport and larger morphological evolutions, is yet to be characterised but offers

a potentially important avenue for future work into the holistic evolution of river systems

under climate change forcing.

742

743

744

745

746

747

748

749

750

751

752

753

754

755

756

757

758

759

760

761

762

763

764

765

Vegetation is able to stabilise river banks, focus and organise the flow and hence convert the planform morphology from braided to single-thread (Gran and Paola 2001; Tal *et al.* 2004; Tal and Paola 2007; Tal and Paola 2010; Braudrick *et al.* 2009; Van de Lageweg *et al.* 2010; Van Dijk *et al.* 2013; Bertoldi *et al.* 2014). It should be noted, however, that vegetation alone does not lead to fully meandering channels (Desloges and Church, 1989) and fine grained material is also required (Santos et al., 2017a,b). Morphological trends associated with the colonisation of a floodplain by riparian vegetation are an increased sinuosity, lower lateral migration rates, a reduced number of channels, deepening of the channels, and a reduction in the wetted area, and potentially can provide insights into the large-scale evolution of river systems under climate-induced variability into vegetation patterns.



777 Figure

Figure 7. Example of a physical model in which the original fluvial braided plain has been colonised by small-scale alfalfa vegetation. Flow is from right to left and the panel is 6 m long and 2 m wide.

In addition to plant surrogates, it may be possible to use chemical surrogates to simulate aspects of biofilm mediated stabilization processes. Xanthan gum (a rheology modifier often used in the food industry) is one example of such a surrogate and has been employed in a number of studies to mimic natural biofilm behaviour (Black *et al.* 2001; Tolhurst *et al.* 2002). Even though it has been demonstrated that Xanthan gum is not a perfect analogue of natural biofilms (Perkins *et al.* 2004), primarily because natural biofilms are more complex, it is seemingly useful in studies on sediment erosion, with increasing quantities of Xanthan gum having a clear effect on the morphology of bedforms (Malarkey *et al.*, 2015; Schindler *et al.*, 2015; Parsons *et al.*, 2016; Figure 8). A recent experimental investigation compared the stabilisation effects for sand of Xantham Gum to three other chemical surrogates; Alginic Acid, Carrageenan and Agar (van de Lageweg et al., 2017). Alginic Acid and Agar had a 39

limited effect, as the erosion threshold for the sediment did not increase while the erosion threshold increased linearly for increased concentrations of Xantham Gum and Carrageenan (van de Lageweg et al., 2017), potentially providing a method of speeding up time scales of physical modelling experiments investigating biostabilization effects.

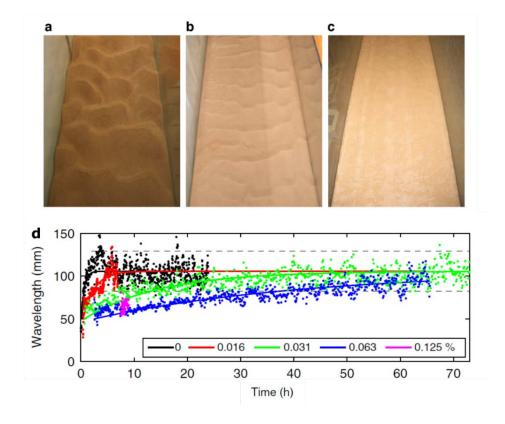


Figure 8. Effect of extracted extracellular polymeric substances (EPS) content on bedform morphology. (a) 0% EPS, (b) 0.125% EPS content, (c) 1% EPS content. (d) Ripple height development for different EPS contents (black: 0%, red: 0.016%, green: 0.031%, blue: 0.063%, pink: 0.125%). Adapted from Malarkey *et al.*, (2015).

4.5. Infrastructural developments

A potential barrier preventing the implementation of the innovative approaches discussed above are the physical limitations of the infrastructure associated with the available physical modelling facilities. An obvious example, given the potential stresses placed on growing plants and vegetation in the unnatural conditions of many physical modelling laboratories, is improved facilities designed for optimal biological growth. Potential developments include climate and light-controlled conditions,

nutrient delivery, and stress monitoring protocols during the set up and duration of experiments (Johnson et al., 2014a). An additional infrastructural development that is required relates to the measurement and monitoring techniques employed during physical modelling experiments. Especially as the understanding of the impact of climate change and variable forcing in fluvial systems requires a quantification of both short-term and longer-term dynamics (e.g. the impact of single storm events on top of the longer term impact of gradual sea-level rise). Monitoring and measuring remains a challenge for studies that aim to quantify and disentangle the impact from individual short-lived events to longer-term trends due to the lack of high resolution monitoring and quantification techniques that can operate over multiple time scales (Kim et al. 2006). It is recommended that future studies investigate deltaic and estuarine environments with combined fluvial and tidal currents, and the Metronome tidal facility at the University of Utrecht is an innovative facility that has been developed in recent years (Kleinhans et al. 2017). These experiments could provide the ability to observe, monitor and characterise the driving processes that lead to the transition between different equilibrium conditions, and the balance of different aspects of the fluvial landscapes and ecosystems in tidally-dominated environments. This would also improve the parameterisation of such processes in numerical models and associated predictions of how fluvial systems may respond to variations in climatic forcing.

4.6. Linkages with numerical simulations

It is anticipated that combining physical modelling and numerical modelling has the potential to be a robust way forward to address the current gap in the capability to model climate change adaptation. For example, physical modelling can be used to perform focussed sensitivity analyses on the impact of individual parameters in controlled environments, aiding the parameterisation of numerical models that simulate processes such as flow-vegetation interactions (Marjoribanks *et al.* 2015). Numerical models parameterised from empirical data have explored scenarios and provided projections for the evolution of fluvial landscapes (Coulthard, Hicks, and Van De Wiel 2007; Nicholas and Quine 2007; Attal *et al.* 2008; Nicholas 2013; Edmonds and Slingerland 2010; Schuurman *et al.* 2013; Liang *et al.*

806

807

808

809

810

811

812

813

814

815

816

817

818

819

820

821

822

823

824

825

826

827

828

829

830

2016) and sediment-vegetation interactions in these systems (van Oorschot *et al.* 2016). It may be noted that the development of the use of inert plant surrogates may also help and be done in parallel to numerical modelling studies replicating fluid flow around vegetation (Marjoribanks *et al.* 2014; Marjoribanks, Hardy, and Parsons 2015), whose effects can be included into larger numerical simulation addressing fluvial adaptation at a larger space and time scale.

Numerical models can be used to explore which combinations of variables are most worth studying in physical experiments and can aid with the planning of such experiments. Once accurately parameterised and calibrated in physical models, process-based numerical models could be upscaled to cover larger spatial scales and longer time periods that are appropriate for climate change adaptation (i.e. intermediate scales). Also, numerical model simulations can be useful predictive tools because they can cover multiple spatial and temporal scales and they can easily be forced with a multitude of climate change scenarios that would be impractical using physical models. However, these numerical simulations often contain associated uncertainty due to the inability to determine whether the observed behaviour is a result of true landscape dynamics or merely an artefact of the model set up. Physical models could potentially improve this confidence by replicating some of the same scenarios and comparing the behaviour and interactions between processes in both the numerical and physical simulations.

5. Conclusions

Physical modelling has contributed significantly to our understanding of fluvial systems. This is expected to continue into the future as different physical modelling approaches are well suited to investigate the response and potential adaptation to climatically driven changes in forcing over various timescales. Based on a review of the state-of-the-art in physical modelling of fluvial systems, this study highlights that: (i) physical modelling offers a prime opportunity for furthering the current

understanding of variability of forcing in fluvial systems. (ii) For the study of fluvial systems for climate change adaptation for policy purposes, the modelled time scales using 1:1, undistorted or distorted scale models need to be extended and the modelled time scales using process-focused or analogue need to be reduced in order to bridge a gap over the relevant decadal timescales. (iii) Representing the response of plants and organisms to changing conditions and the resulting feedback on physical processes requires more attention and better techniques than presently available, using both distorted scale and analogue surrogate modelling approaches. (iv) Coupling of physical modelling output with numerical model parameterisation and development is crucial for producing accurate predictions of how fluvial systems will respond in the future to a range of possible forcing scenarios over multiple time scales.

Within the context of climatic change in fluvial environments, future focus and investment is recommended towards the physical modelling of the detailed interactions between riverine biology, hydrology and morphology, non-constant forcing and an understanding of the impacts of single events, multi-decadal oscillations and longer term trends. This will enable the development of appropriate and effective mitigation strategies for fluvial ecosystems and environments under threat from climate change, that are grounded in robust physical experimentation.

6. Acknowledgments

We thank Jeff Peakall and one anonymous reviewer for the constructive comments on an earlier version of this manuscript. The work described in this publication was supported by the European Community's Horizon 2020 Programme through the grant to the budget of the Integrated Infrastructure Initiative HYDRALAB+, Contract no. 654110.

7. References

- Ahanger, M.A., G.L. Asawa, and M.A. Lone. 2008. "Experimental Study of Sediment Transport
- Hysteresis." *Journal of Hydraulic Research* 46 (5). Taylor & Francis Group: 628–35.
- doi:10.3826/jhr.2008.3185.
- Ashmore, P.E. 1988. "Bed Load Transport in Braided Gravel-Bed Stream Models." *Earth Surface*
- *Processes and Landforms* 13: 677–95.
- Attal, M., G.E. Tucker, A.C. Whittaker, P.A. Cowie, and G.P. Roberts. 2008. "Modeling Fluvial
- Incision and Transient Landscape Evolution: Influence of Dynamic Channel Adjustment."
- *Journal of Geophysical Research* 113 (F3): F03013. doi:10.1029/2007JF000893.
- Barenblatt, G.I. 2003. *Scaling*. Vol. 34. Cambridge University Press.
- Baynes, E.R.C., M. Attal, S. Niedermann, L.A. Kirstein, A.J. Dugmore, and M. Naylor. 2015.
- "Erosion during Extreme Flood Events Dominates Holocene Canyon Evolution in Northeast
- 892 Iceland." Proceedings of the National Academy of Sciences of the United States of America
- 893 112 (8). National Academy of Sciences: 2355–60. doi:10.1073/pnas.1415443112.
- 894 Bennett, S.J., P. Ashmore, and C. McKenna Neuman. 2015. "Transformative Geomorphic Research
- Using Laboratory Experimentation." *Geomorphology* 244 (September). Elsevier: 1–8.
- 896 doi:10.1016/J.GEOMORPH.2014.11.002.
- 897 Bertoldi, W., M. Welber, L. hav, S. Zanella, and F. Comiti. 2014. "A Flume Experiment on Wood
- Storage and Remobilization in Braided River Systems." Earth Surface Processes and
- 899 *Landforms* 39 (6): 804–13. doi:10.1002/esp.3537.
- 900 Best, J.L. 1998. "The Influence of Particle Rotation on Wake Stability at Particle Reynolds
- Numbers, Re P< 300—Implications for Turbulence Modulation in Two-Phase Flows."
- 902 International Journal of Multiphase Flow 24 (5). Elsevier: 693–720.

903	Black, K.S., H. Sun, G. Craig, D.M. Paterson, J. Watson, and T.J. Tolhurst. 2001. "Incipient
904	Erosion of Biostabilized Sediments Examined Using Particle-Field Optical Holography."
905	American Chemical Society. doi:10.1021/ES0014739.
906	Bonnet, S. 2009. "Shrinking and Splitting of Drainage Basins in Orogenic Landscapes from the
907	Migration of the Main Drainage Divide." <i>Nature Geoscience</i> 2 (11). Nature Publishing Group:
908	766–71. doi:10.1038/ngeo666.
909	Boulêtreau, S., M. Sellali, A. Elosegi, Y. Nicaise, Y. Bercovitz, F. Moulin, O. Eiff, S. Sauvage, J.
910	Sánchez-Pérez, and F. Garabétian. 2010. "Temporal Dynamics of River Biofilm in Constant
911	Flows: A Case Study in a Riverside Laboratory Flume." International Review of Hydrobiology
912	95 (2). Wiley Online Library: 156–70.
913	Braudrick, C A, W E Dietrich, G T Leverich, and L S Sklar. 2009. "Experimental Evidence for the
914	Conditions Necessary to Sustain Meandering in Coarse-Bedded Rivers." PNAS 106 (16): 936
915	941.
916	Brunsden, D., and J.B. Thornes. 1979. "Landscape Sensitivity and Change." Transactions of the
917	Institute of British Geographers 4 (4). The Royal Geographical Society (with the Institute of
918	British Geographers): 463–84. doi:10.2307/622210.
919	Bruun, P. 1966. "Model Geology: Prototype and Laboratory Streams." GSA Bulletin 77 (9).
920	GeoScienceWorld: 959–74. doi:10.1130/0016-7606(1966)77[959:mgpals]2.0.co;2.
921	Buckingham, E. 1914. "On Physically Similar Systems; Illustrations of the Use of Dimensional
922	Equations." Physical Review 4 (4): 345–76. doi:10.1103/PhysRev.4.345.
923	Claudin, P., and B. Andreotti. 2006. "A Scaling Law for Aeolian Dunes on Mars, Venus, Earth, and
924	for Subaqueous Ripples." Earth and Planetary Science Letters 252 (1–2). Elsevier: 30–44.
925	doi:10.1016/J.EPSL.2006.09.004.

Coleman, S. E., and V. I. Nikora. 2009. "Exner Equation: A Continuum Approximation of a

926

927	Discrete Granular System." Water Resources Research 45 (9). doi:10.1029/2008WR007604.
928	Coulthard, T.J., D.M. Hicks, and M.J. Van De Wiel. 2007. "Cellular Modelling of River
929	Catchments and Reaches: Advantages, Limitations and Prospects." Geomorphology 90 (3).
930	Elsevier: 192–207.
931	Davinroy, R.D., R.A. Gaines, D.C. Gordon, L.L. Hopkins, D.P. Barretta, J.L. Brown, M.T.
932	Rodgers, E.A.N. Cox, T. Lauth, and B. Krischel. 2012. "Hydraulic Sediment Response
933	Modeling, Replication Accuracy to the River." In Technical Paper M53. U.S. Army Corps of
934	Engineers, St. Louis and Memphis Districts.
935	De Vries, M. 1993. "Use of Models for River Problems." Studies and Reports on Hydrology, 51.
936	Unesco.
937	de Vries, M, G J Klaassen, and N Struiksma. 1990. "On the Use of Movable Bed Models for River
938	Problems: A State-of-the-Art." <i>International Journal of Sediment Research</i> 5 (1): 35–47.
939	de Wit, M., and J. Stankiewicz. 2006. "Changes in Surface Water Supply Across Africa with
940	Predicted Climate Change." Science 311 (5769): 1917–21. doi:10.1126/science.1119929.
941	Denny, M.W. 1988. Biology and the Mechanics of the Wave-Swept Environment. Princeton
942	University Press.
943	Desloges, J.R. & Church, M. 1989. Wandering gravel-bed rivers. Canadian Geographer,
944	33, 360–364.
945	Dietrich, W.E., M.C. Palucis, R.M.E. Williams, K.W. Lewis, F. Rivera-Hernandez and D.Y.
946	Sumner. 2017. Fluvial Gravels on Mars. In: Gravel Bed Rivers: Processes and Disasters. D.
947	Tsutsumi & B. Laronne (eds.), Wiley, DOI: 10.1002/9781118971437.ch28
948	Duller, R.A., N.H. Warner, C. McGonigle, S. De Angelis, A.J. Russell, and N.P. Mountney. 2014.
949	"Landscape Reaction, Response, and Recovery Following the Catastrophic 1918 Katla
950	Jökulhlaup, Southern Iceland." <i>Geophysical Research Letters</i> 41 (12): 4214–21.

- 951 doi:10.1002/2014GL060090.
- 952 Edmonds, D.A., and R.L. Slingerland. 2010. "Significant Effect of Sediment Cohesion on Delta
- 953 Morphology." *Nature Geoscience* 3 (2): 105–9. doi:10.1038/ngeo730.
- 954 EEA. 2017. Climate Change, Impacts and Vulnerability in Europe 2017: An Indicator-Based
- 955 Report. EEA Report. doi:10.2800/66071.
- 956 Einstein, H.A., and N. Chien. 1956. "Similarity of Distorted River Models with Movable Beds."
- 957 *Transactions of the American Society of Civil Engineers* 121 (1). ASCE: 440–57.
- 958 Ettema, R., and M. Muste. 2004. "Scale Effects in Flume Experiments on Flow around a Spur Dike
- 959 in Flatbed Channel." *Journal of Hydraulic Engineering-ASCE* 130 (7): 635–46.
- 960 doi:10.1061/(ASCE)0733-9429(2004)130:7(635).
- 961 Ettmer, B.. 2006. "Untersuchungen Zu Kolkvorgängen hinter dem unterströmten
- 962 Schütz." Mitteilungen des Leichtweiß-Instituts für Wasserbau. Technische Universität
- 963 Braunschweig, Hef 155, pp. 1-156.
- Ettmer, B., F. Orth, and O. Link. 2015. "Live-Bed Scour at Bridge Piers in a Lightweight
- Polystyrene Bed." *Journal of Hydraulic Engineering* 141 (1999): 1–10.
- 966 doi:10.1061/(ASCE)HY.1943-7900.0001025.
- 967 Fael, C.M.S., G. Simarro-Grande, J. Martín-Vide, and A.H. Cardoso. 2006. "Local Scour at
- 968 Vertical-Wall Abutments under Clear-Water Flow Conditions." Water Resources Research 42
- 969 (10). doi:10.1029/2005WR004443.
- 970 Friedkin, J F. 1945. A Laboratory Study of the Meandering of Alluvial Rivers. U.S. Waterways
- Experiment Station, Vicksburg, Mississippi, USA: U.S. Army Corps of Engineers.
- 972 Frostick, L.E., S.J. McLelland, and T.G. Mercer. 2011. Users Guide to Physical Modelling and
- 973 Experimentation: Experience of the HYDRALAB Network. CRC Press.

- 974 Frostick, L.E., R.E. Thomas, M.F. Johnson, S.P. Rice, and S.J. McLelland. 2014. *Users Guide to*
- 975 Ecohydraulic Modelling and Experimentation: Experience of the Ecohydraulic Research Team
- 976 (PISCES) of the HYDRALAB Network. CRC Press.
- 977 Gaines, R A, and R H Smith. 2002. "Micro-Scale Loose-Bed Physical Models." In *Hydraulic*
- 978 *Measurements and Experimental Methods* 2002, 1–12.
- 979 Ganti, V., A. J. Chadwick, H. J. Hassenruck-Gudipati, B. M. Fuller, and M. P. Lamb. 2016.
- "Experimental River Delta Size Set by Multiple Floods and Backwater Hydrodynamics."
- 981 Science Advances 2 (5). American Association for the Advancement of Science: e1501768–
- 982 e1501768. doi:10.1126/sciadv.1501768.
- 983 Ganti, V., K.M. Straub, E Foufoula-Georgiou, and C Paola. 2011. "Space-Time Dynamics of
- Depositional Systems: Experimental Evidence and Theoretical Modeling of Heavy-Tailed
- 985 Statistics." *Journal of Geophysical Research* 116: doi:10.1029/2010JF001893.
- Garssen, A.G., A. Baattrup-Pedersen, L.A.C.J Voesenek, J.T.A Verhoeven, and M.B. Soons. 2015.
- 987 "Riparian Plant Community Responses to Increased Flooding: A Meta-Analysis." *Global*
- 988 *Change Biology*. doi:10.1111/gcb.12921.
- 989 Garssen, A.G., J.T.A. Verhoeven, and M.B. Soons. 2014. "Effects of Climate-Induced Increases in
- Summer Drought on Riparian Plant Species: A Meta-Analysis." *Freshwater Biology* 59 (5):
- 991 1052–63. doi:10.1111/fwb.12328.
- 992 Gorrick, S., and J.F. Rodríguez. 2014. "Scaling of Sediment Dynamics in a Laboratory Model of a
- 993 Sand-Bed Stream." *Journal of Hydro-Environment Research* 8 (2). Elsevier: 77–87.
- 994 doi:10.1016/J.JHER.2013.12.001.
- Graba, M., S. Sauvage, F.Y. Moulin, G. Urrea, S. Sabater, and J.M. Sanchez-Pérez. 2013.
- "Interaction between Local Hydrodynamics and Algal Community in Epilithic Biofilm."
- 997 Water Research 47 (7): 2153–63. doi:10.1016/j.watres.2013.01.011.

998	Gran, K, and C Paola. 2001. "Riparian Vegetation Controls on Braided Stream Dynamics." Water
999	Resources Research 37 (12): 3275–83.
1000	Grass, A.J. 1971. "Structural Features of Turbulent Flow over Smooth and Rough Boundaries."
1001	Journal of Fluid Mechanics 50 (2). Cambridge University Press: 233–55.
1002	doi:10.1017/S0022112071002556.
1003	Grasso, F., H. Michallet, E. Barthélemy, and R. Certain. 2009. "Physical Modeling of Intermediate
1004	Cross-Shore Beach Morphology: Transients and Equilibrium States." Journal of Geophysical
1005	Research 114 (C9): C09001. doi:10.1029/2009JC005308.
1006	Green, D.L. 2014. "Modelling Geomorphic Systems: Scaled Physical Models." In
1007	Geomorphological Techniques. British Society for Geomorphology, edited by J.M. S. J. Cook,
8001	Clarke, L.E. & Nield. London, UK, UK: British Society for Geomorphology. ISSN: 2047-
1009	0371.
1010	Guerit, L., F. Métivier, O. Devauchelle, E. Lajeunesse, and L. Barrier. 2014. "Laboratory Alluvial
1011	Fans in One Dimension." <i>Physical Review E</i> 90 (2). American Physical Society: 22203.
1012	doi:10.1103/PhysRevE.90.022203.
1013	Harley, C.D.G., A.R. Hughes, K.M. Hultgren, B.G. Miner, C.J.B. Sorte, C.S. Thornber, L.F.
1014	Rodriguez, L. Tomanek, and S.L. Williams. 2006. "The Impacts of Climate Change in Coastal
1015	Marine Systems." <i>Ecology Letters</i> 9 (2): 228–41. doi:10.1111/j.1461-0248.2005.00871.x.
1016	Hasbargen, L. E., and C. Paola. 2000. "Landscape Instability in an Experimental Drainage Basin."
1017	Geology 28 (12): 1067–70. doi:10.1130/0091-7613(2000)28<1067:LIIAED>2.0.CO.
1018	Heller, V. 2011. "Scale Effects in Physical Hydraulic Engineering Models." Journal of Hydraulic
1019	Research 49 (3). Taylor & Francis: 293–306. doi:10.1080/00221686.2011.578914.
1020	Henry, P.T. 2014. "Bending Properties of a Macroalga: Adaptation of Peirce's Cantilever Test for
1021	in Situ Measurements of Laminaria Digitata (Laminariaceae)." American Journal of Botany

- 1022 101 (6). Botanical Society of America: 1050–55. doi:10.3732/ajb.1400163.
- Henry, P.T., 2018. "Variability and similarities in the structural properties of two related *Laminaria*
- kelp species". Esturaine, Coastal and Shelf Science 200, 395-405.
- Hentschel, B. 2007. "Hydraulische Flussmodelle Mit Beweglicher Sohle." Wasserbauliches
- 1026 *Versuchswesen* 90: 25–46.
- Hofland, B, J A Battjes, and R Booij. 2005. "Measurement of Fluctuating Pressures on Coarse Bed
- 1028 Material." *J. of Hydraulic Engineering* 131 (9): 770–81.
- Hooke, R. 1968. "Model Geology: Prototype and Laboratory Streams: Discussion." GSA Bulletin
- 1030 79 (3). GeoScienceWorld: 391–94. doi:10.1130/0016-7606(1968)79[391:mgpals]2.0.co;2.
- Hoyal, D.C.J.D., and B.A. Sheets. 2009. "Morphodynamic Evolution of Experimental Cohesive
- 1032 Deltas." *Journal of Geophysical Research* 114: F02009. doi:10.1029/2007JF000882.
- Hudson, R. Y. 1979. "Coastal Hydraulic Models. I. Introduction." *Coastal Hydraulic Models*,
- 1034 *U.S.Army Coastal Engineering Research Center, Special Report* 5, 19–23.
- Hughes, S. 1993. Physical Models and Laboratory Techniques in Coastal Engineering. Advanced
- 1036 *Series on Ocean Engineering*. Vol. 7. Singapore: World Scientific Publishing.
- 1037 IPCC. 2014. "Climate Change 2014: Synthesis Report. Contribution of Working Groups I, II and III
- to the Fifth Assessment Report of the Intergovernmental Panel on Climate Change."
- 1039 doi:10.1017/CBO9781107415324.004.
- 1040 Jerolmack, D.J. 2009. "Conceptual Framework for Assessing the Response of Delta Channel
- Networks to Holocene Sea Level Rise." *Quaternary Science Reviews* 28 (17): 1786–1800.
- doi:10.1016/j.quascirev.2009.02.015.
- Johnson, M.F., S.P. Rice, W.E. Penning, and J.T. Dijkstra. 2014a. "Maintaining the Health and
- Behavioural Integrity of Plants and Animals in Experimental Facilities." In *Users Guide to*

- 1045 Ecohydraulic Modelling and Experimentation: Experience of the Ecohydraulic Research Team 1046 (PISCES) of the HYDRALAB Network, edited by L.E. Frostick, R.E. Thomas, M.F. Johnson, 1047 S.P. Rice, and S.J. McLelland. CRC Press/Balkema, Leiden, The Netherlands. 1048 Johnson, M.F., R.E. Thomas, J.T. Dijkstra, M. Paul, W.E. Penning, and S.P. Rice. 2014b. "Using 1049 Surrogates, Including Scaling Issues, in Laboratory Flumes and Basins." In Users Guide to 1050 Ecohydraulic Modelling and Experimentation: Experience of the Ecohydraulic Research Team 1051 (PISCES) of the HYDRALAB Network, edited by L.E. Frostick, R.E. Thomas, M.F. Johnson, 1052 S.P. Rice, and S.J. McLelland. CRC Press/Balkema, Leiden, The Netherlands. 1053 Kamphuis, J.W. 1975. "Friction Factor under Oscillatory Waves." Journal of the Waterways, 1054 *Harbors and Coastal Engineering Division* 101 (2). ASCE: 135–44. 1055 Kim, W., C. Paola, J.B. Swenson, and V.R. Voller. 2006. "Shoreline Response to Autogenic 1056 Processes of Sediment Storage and Release in the Fluvial System." Journal of Geophysical 1057 Research 111: F04013, doi:10.1029/2006JF000470. 1058 Kleinhans, M.G., C. Braudrick, W.M. Van Dijk, W.I. Van de Lageweg, R. Teske, and M. Van 1059 Oorschot. 2015. "Swiftness of Biomorphodynamics in Lilliput- to Giant-Sized Rivers and 1060 Deltas." Geomorphology 244: 56–73. doi:10.1016/j.geomorph.2015.04.022. 1061 Kleinhans, M.G., M. van der Vegt, J. Leuven, L. Braat, H. Markies, A. Simmelink, C. Roosendaal, 1062 A. van Eijk, P. Vrijbergen, and M. van Maarseveen. 2017. "Turning the Tide: Comparison of 1063 Tidal Flow by Periodic Sea Level Fluctuation and by Periodic Bed Tilting in Scaled Landscape 1064 Experiments of Estuaries." Earth Surface Dynamics 5 (4). Copernicus GmbH: 731–56. 1065 Kleinhans, M.G., W.M. van Dijk, W.I. van de Lageweg, D.C.J.D. Hoyal, H. Markies, M. van 1066 Maarseveen, C. Roosendaal, et al. 2014. "Quantifiable Effectiveness of Experimental Scaling
- of River- and Delta Morphodynamics and Stratigraphy." *Earth Science Reviews* 133: 43–61,
- doi:10.1016/j.earscirev.2014.03.001.

1069	Kobus, H. 1978. "Wasserbauliches Versuchswesen." Schriftenreihe des Deutschen Verbandes für
1070	Wasserwirtschaft und Kulturbau, Mitteilungsheft 4, Parey Verlag, Hamburg.
1071	Kraal, E R, M van Dijk, G Postma, and M G Kleinhans. 2008. "Martian Stepped-Delta Formation
1072	by Rapid Water Release." Nature 451: 973976. doi:10.1038/nature06615.
1073	Kui, L., J.C. Stella, A. Lightbody, and A.C. Wilcox. 2014. "Ecogeomorphic Feedbacks and Flood
1074	Loss of Riparian Tree Seedlings in Meandering Channel Experiments." Water Resources
1075	Research 50 (12): 9366–84. doi:10.1002/2014WR015719.
1076	Lee, K.T., Y. Liu, and K. Cheng. 2004. "Experimental Investigation of Bedload Transport
1077	Processes under Unsteady Flow Conditions." Hydrological Processes 18 (13). John Wiley &
1078	Sons, Ltd.: 2439–54. doi:10.1002/hyp.1473.
1079	Liang, M., C. Van Dyk, and P. Passalacqua. 2016. "Quantifying the Patterns and Dynamics of River
1080	Deltas under Conditions of Steady Forcing and Relative Sea Level Rise." Journal of
1081	Geophysical Research: Earth Surface 121 (2): 465–96. doi:10.1002/2015JF003653.
1082	Lick, W, and J Gailani. 2004. "Initiation of Movement of Quartz Particles." Journnal of Hydraulic
1083	Engineering 130: 755–61.
1084	Low, H S. 1989. "Effect of Sediment Density on Bed-Load Transport." J. of Hydraulic Engineering
1085	115 (1): 124–38.
1086	Lowe, J.A., and J.M. Gregory. 2005. "The Effects of Climate Change on Storm Surges around the
1087	United Kingdom." Philosophical Transactions of the Royal Society A: Mathematical, Physical
1088	and Engineering Sciences 363 (1831): 1313–28. doi:10.1098/rsta.2005.1570.
1089	Lu, J., X. Liao, and G. Zhao. 2013. "Experimental Study on Effects of Geometric Distortion upon
1090	Suspended Sediments in Bending Channels." Sedimentary Geology 294 (August). Elsevier:

27-36. doi:10.1016/J.SEDGEO.2013.05.006.

1091

- Hydraulic Laboratory Experiments." *Journal of Hydrodynamics, Ser. B* 26 (3). Elsevier: 374–
- 1094 83.
- Malarkey, J., J.H. Baas, J.A. Hope, R.J. Aspden, D.R. Parsons, J. Peakall, D.M. Paterson, et al.
- 1096 2015. "The Pervasive Role of Biological Cohesion in Bedform Development." *Nature*
- 1097 *Communications* 6 (February). Nature Publishing Group: 6257. doi:10.1038/ncomms7257.
- Marjoribanks, T.I., R.J. Hardy, S.N. Lane, and D.R. Parsons. 2014. "High-Resolution Numerical
- Modelling of Flow Vegetation Interactions." *Journal of Hydraulic Research* 52 (6): 775–93.
- 1100 doi:10.1080/00221686.2014.948502.
- 1101 Marjoribanks, T.I., R.J. Hardy, and D.R. Parsons. 2015. "On Validating Predictions of Plant Motion
- in Coupled Biomechanical-Flow Models." *Journal of Hydraulic Research* 53 (6). Taylor &
- 1103 Francis: 808–13. doi:10.1080/00221686.2015.1110627.
- Martin, J., B. Sheets, C. Paola, D. Hoyal. 2009. "Influence of steady base-level rise on channel
- mobility, shoreline migration, and scaling properties of a cohesive experimental delta".
- 1106 *Journal of Geophysical Research* 114, F03017.
- Martin, R.L., and D.J. Jerolmack. 2013. "Origin of Hysteresis in Bedform Response to Unsteady
- 1108 Flows." Water Resources Research 49 (3): 1314–1333. doi:10.1002/wrcr.20093.
- Nicholas, A. 2013. "Morphodynamic Diversity of the World's Largest Rivers." *Geology* 41 (4).
- 1110 GeoScienceWorld: 475–78. doi:10.1130/G34016.1.
- 1111 Nicholas, A., and T.A. Quine. 2007. "Crossing the Divide: Representation of Channels and
- Processes in Reduced-Complexity River Models at Reach and Landscape Scales."
- 1113 *Geomorphology* 90 (3). Elsevier: 318–39.
- Nijssen, B., G.M. O'Donnell, A.F. Hamlet, and D.P. Lettenmaier. 2001. "Hydrologic Sensitivity of
- 1115 Global Rivers to Climate Change." *Climatic Change* 50 (1/2). Kluwer Academic Publishers:
- 1116 143–75. doi:10.1023/A:1010616428763.

- 1117 Nikora, V.I. 2010. "Hydrodynamics of Aquatic Ecosystems: An Interface between Ecology,
- Biomechanics and Environmental Fluid Mechanics." *River Research and Applications* 26 (4).
- John Wiley & Sons, Ltd.: 367–84. doi:10.1002/rra.1291.
- Nikora, V.I., D.G. Goring, I. McEwan, and G.A. Griffiths. 2001. "Spatially Averaged Open-
- 1121 Channel Flow over Rough Bed." *J. of Hydraulic Engineering* 127 (2): 123–33.
- Novak, P., V. Guinot, J. Alan, and D.E. Reeve. 2010. *Hydraulic Modelling: An Introduction*,
- 1123 Principles, Methods and Applications. Spon Press New York
- Paola, C. 2000. "Quantitative Models of Sedimentary Basin Filling." *Sedimentology* 47: 121–78.
- Paola, C., and V. R. Voller. 2005. "A Generalized Exner Equation for Sediment Mass Balance."
- Journal of Geophysical Research: Earth Surface 110 (F4). doi:10.1029/2004JF000274.
- Paola, C, K M Straub, D C Mohrig, and L Reinhardt. 2009. "The "unreasonable Effectiveness" of
- Stratigraphic and Geomorphic Experiments." *Earth-Science Reviews* 97: 1–43.
- Parsons, D.R., R.J. Schindler, J.A. Hope, J. Malarkey, J.H. Baas, J. Peakall, A.J. Manning, et al.
- 1130 2016. "The Role of Biophysical Cohesion on Subaqueous Bed Form Size." *Geophysical*
- 1131 *Research Letters* 43 (4): 1566–73. doi:10.1002/2016GL067667.
- Peakall, J., and J. Warburton. 1996. "Surface Tension in Small Hydraulic River Models The
- 1133 Significance of the Weber Number." *Journal of Hydrology New Zealand* 35 (2): 199–212.
- Peakall, J., P.J. Ashworth, and J. L. Best. 1996. "Physical Modelling in Fluvial Geomorphology:
- Principles, Applications and Unresolved Issues." In *The Scientific Nature of Geomorphology*,
- edited by B L Rhoads and C E Thorn, 221–53. Chichester, UK: Wiley.
- Peakall, J, P J Ashworth, and J L Best. 2007. "Meander-Bend Evolution, Alluvial Architecture, and
- the Role of Cohesion in Sinuous River Channels: A Flume Study." *Journal of Sedimentary*
- 1139 *Research* 77: 197–212.

Perkins, R.G., D.M. Paterson, H. Sun, J. Watson, and M.A. Player. 2004. "Extracellular Polymeric Substances: Quantification and Use in Erosion Experiments." *Continental Shelf Research* 24 (15): 1623–35. doi:10.1016/j.csr.2004.06.001.

Puijalon, S., J. Lena, and G. Bornette. 2007. "Interactive Effects of Nutrient and Mechanical

- Stresses on Plant Morphology." *Annals of Botany* 100 (6). Oxford University Press: 1297–1145 1305. doi:10.1093/aob/mcm226.
- 1146 Rajaratnam, N., and K.A. Mazurek. 2002. "Erosion of a Polystyrene Bed by Obliquely Impinging

 1147 Circular Turbulent Air Jets." *Journal of Hydraulic Research* 40 (6). Taylor & Francis Group:

 1148 709–16. doi:10.1080/00221680209499917.
- 1149 Read, J., and A. Stokes. 2006. "Plant Biomechanics in an Ecological Context." *American Journal of Botany* 93 (10). Botanical Society of America: 1546–65. doi:10.3732/ajb.93.10.1546.
- Santos, M.G.M., N.P. Mountney, J. Peakall, 2017a "Tectonic and environmental controls on Palaeozoic fluvial environments: reassessing the impacts of early land plants on sedimentation." Journal of the Geological Society, London, 174, 393–404, https://doi.org/10.1144/jgs2016-063
- Santos, M.G.M., N.P. Mountney, J. Peakall, R.E. Thomas, P.B. Wignall, D.M. Hodgson, 2017b, "

 Reply to Discussion on 'Tectonic and environmental controls on Palaeozoic fluvial

 environments: reassessing the impacts of early land plants on sedimentation' Journal of the

 Geological Society, London, https://doi.org/10.1144/jgs2016-063
- Schindler, R.J., D.R. Parsons, L. Ye, J.A. Hope, J.H. Baas, J. Peakall, A.J. Manning, et al. 2015.
 "Sticky Stuff: Redefining Bedform Prediction in Modern and Ancient Environments." *Geology*43 (5). GeoScienceWorld: 399–402. doi:10.1130/G36262.1.
- Schuurman, F., M.G. Kleinhans, and W.A. Marra. 2013. "Physics-Based Modeling of Large
 Braided Sand-Bed Rivers: Bar Pattern Formation, Dynamics, and Sensitivity." *Journal of*

- 1164 *Geophysical Research Earth Surface* 118: 2509–2527, doi: 10.1002/2013JF002896.
- Seal, R, C Paola, G Parker, J B Southard, and P R Wilcock. 1997. "Experiments on Downstream
- Fining of Gravel: I. Narrow-Channel Runs." *J. of Hydraulic Engineering* 123 (10): 874–84.
- Seminara, G, and M Tubino. 1989. "Alternate Bars and Meandering: Free, Forced and Mixed
- 1168 Interactions." In *River Meandering*, edited by S Ikeda and G Parker, 153–80. Washington
- 1169 D.C.: American Geophysical Union.
- 1170 Sheets, B.A., T.A. Hickson, and C. Paola. 2002. "Assembling the Stratigraphic Record:
- Depositional Patterns and Time-Scales in an Experimental Alluvial Basin." *Basin Research* 14
- 1172 (3). Blackwell Science Ltd: 287–301, doi:10.1046/j.1365–2117.2002.00185.x.
- 1173 doi:10.1046/j.1365-2117.2002.00185.x.
- 1174 Shields, A. 1936. "Anwendung der Ähnlichkeitsmechanik und der Turbulenzforschung auf die
- Geschiebebewegung." Mitteilungen der Preußischen Versuchsanstalt für Wasserbau und
- 1176 Schiffbau, Berlin, Heft 26.
- 1177 Smith, C E. 1998. "Modeling High Sinuosity Meanders in a Small Flume." *Geomorphology* 25: 19–
- 1178 30.
- 1179 Solari, L, and G Parker. 2000. "The Curious Case of Mobility Reversal in Sediment Mixtures."
- 1180 *Journal of Hydraulic Engineering* 126 (3): 185–97.
- 1181 Stefanon, L., L. Carniello, A. D'Alpaos, and S. Lanzoni. 2010. "Experimental Analysis of Tidal
- Network Growth and Development." *Continental Shelf Research* 30: 950–62.
- 1183 Struiksma, N. 1985. "Prediction of 2-D Bed Topography in Rivers." *Journal of Hydraulic*
- 1184 Engineering 111 (8): 1169–82.
- Sutherland, J., and R.J.S. Whitehouse. 1998. "Scale Effects in the Physical Modelling of Seabed
- 1186 Scour." HR Wallingford.

- 1187 Syvitski, J.P.M., C.J. Vörösmarty, A.J. Kettner, and P. Green. 2005. "Impact of Humans on the
- 1188 Flux of Terrestrial Sediment to the Global Coastal Ocean." *Science* 308 (5720). American
- Association for the Advancement of Science: 376–80. doi:10.1126/science.1109454.
- 1190 Tal, M., K. Gran, A.B. Murray, C. Paola, and D.M. Hicks. 2004. Riparian Vegetation as a Primary
- 1191 Control on Channel Characteristics in Multi-Thread Rivers. In: Bennett, S. J. and Simon, A.
- Riparian Vegetation and Fluvial Geomorphology, Water Sci. Appl. Ser. 8, 43-58, AGU,
- 1193 Washington, D. C.
- 1194 Tal, M., and C. Paola. 2007. "Dynamic Single-Thread Channels Maintained by the Interaction of
- 1195 Flow and Vegetation." *Geology* 35 (4). doi:10.1130/G23260A.1.
- 1196 Tal, M., and C. Paola. 2010. "Effects of Vegetation on Channel Morphodynamics: Results and
- 1197 Insights from Laboratory Experiments." *Earth Surface Processes and Landforms* 35 (9):
- 1198 1014–28. doi:10.1002/esp.1908.
- 1199 Talmon, A M, N Struiksma, and M C L M van Mierlo. 1995. "Laboratory Measurements of the
- 1200 Direction of Sediment Transport on Transverse Alluvial-Bed Slopes." *Journal of Hydraulic*
- 1201 Research 33 (4): 495–517.
- 1202 Tambroni, N., M. Bolla Pittaluga, and G. Seminara. 2005. "Laboratory Observations of the
- Morphodynamic Evolution of Tidal Channels and Tidal Inlets." *Journal of Geophysical*
- 1204 *Research: Earth Surface* 110 (F4). doi:10.1029/2004JF000243.
- 1205 Thomas, R.E., M.F. Johnson, L.E. Frostick, D.R. Parsons, T.J. Bouma, J.T. Dijkstra, O. Eiff, et al.
- 1206 2014. "Physical Modelling of Water, Fauna and Flora: Knowledge Gaps, Avenues for Future
- Research and Infrastructural Needs." *Journal of Hydraulic Research* 52 (3). Taylor & Francis:
- 1208 311–25. doi:10.1080/00221686.2013.876453.
- 1209 Thorne, C.R., Tovey, N.K., 1981. "Stability of composite river banks" Earth Surface Processes and
- 1210 *Landforms* 6, 469-484

1211	Tolhurst, T.J., G. Gust, and D.M. Paterson. 2002. "The Influence of an Extracellular Polymeric
1212	Substance (EPS) on Cohesive Sediment Stability." In Proceedings in Marine Science, 5:409–
1213	25. doi:10.1016/S1568-2692(02)80030-4.
1214	Toro-Escobar, C, C Paola, G Parker, P R Wilcock, and J B Southard. 2000. "Experiments on
1215	Downstream Fining of Gravel. II: Wide and Sandy Runs." J. of Hydraulic Engineering 126
1216	(3): 198–208.
1217	Tsujimoto, T. 1990. "Distorted Model and Time Scale Evaluation of Multiscale Subjected Fluvial
1218	Processes." In Movable Bed Physical Models, 31–48. Springer.
1219	Turowski, J.M., D. Lague, A. Crave, and N. Hovius. 2006. "Experimental Channel Response to
1220	Tectonic Uplift." Journal of Geophysical Research: Earth Surface 111 (F3). Wiley Online
1221	Library.
1222	Van de Lageweg, W.I., W.M. Van Dijk, D. Box, and M.G. Kleinhans. 2016. "Archimetrics: A
1223	Quantitative Tool to Predict Three-Dimensional Meander Belt Sandbody Heterogeneity." The
1224	Depositional Record 2 (1): 22–46. doi:10.1002/dep2.12.
1225	Van de Lageweg, W I, W M Van Dijk, R Hoendervoogt, and M G Kleinhans. 2010. "Effects of
1226	Riparian Vegetation on Experimental Channel Dynamics." In Riverflow 2010, Volume 2,
1227	edited by Dittrich, Koll, Aberle, and Geisenhainer, 1331–38. Bundesanstalt für Wasserbau.
1228	Van de Lageweg, W.I., S.J. Mclelland, D.R. Parsons, 2017, "Quantifying biostabilisation effects of
1229	biofilm-secreted and synthetic extracellular polymeric substances (EPS) on sandy substrate"
1230	Earth Surface Dynamics Discussions
1231	Van Dijk, W.M., W.I. Van de Lageweg, and M.G. Kleinhans. 2012. "Experimental Meandering
1232	River with Chute Cutoffs." Journal of Geophysical Research Earth Surface 117: F03023,
1233	doi:10.1029/2011JF002314.
1234	Van Dijk, W.M., R. Teske, W.I. van de Lageweg, and M.G. Kleinhans. 2013a. "Effects of

1235	Vegetation Distribution on Experimental River Channel Dynamics." Water Resources
1236	Research 49 (11): 7558–7574, doi:10.1002/2013WR013574. doi:10.1002/2013WR013574.
1237	Van Dijk, W.M., W.I. Van de Lageweg, and M.G. Kleinhans. 2013b. "Formation of a Cohesive
1238	Floodplain in a Dynamic Experimental Meandering River." Earth Surface Processes and
1239	Landforms 38: 1550–1565, doi:10.1002/esp.3400.
1240	van Oorschot, M., M.G. Kleinhans, G. Geerling, and H. Middelkoop. 2016. "Distinct Patterns of
1241	Interaction between Vegetation and Morphodynamics." Earth Surface Processes and
1242	Landforms 41 (6): 791–808. doi:10.1002/esp.3864.
1243	Van Rijn, L. C., P. K. Tonnon, A. Sanchez-Arcilla, I. Cáceres, and J. Grüne. 2011. "Scaling Laws
1244	for Beach and Dune Erosion Processes." Coastal Engineering 58 (7): 623–36.
1245	doi:10.1016/j.coastaleng.2011.01.008.
1246	Vollmer, S., and M.G. Kleinhans. 2007. "Predicting Incipient Motion, Including the Effect of
1247	Turbulent Pressure Fluctuations in the Bed." Water Resources Research 43 (5): W05410,
1248	doi:10.1029/2006WR004919. doi:10.1029/2006WR004919.
1249	Vollmers, H., and E. Giese. 1972. "Elbe Tidal Model with Movable Bed." In Coastal Engineering
1250	1972, 2457–73. New York, NY, NY: American Society of Civil Engineers.
1251	doi:10.1061/9780872620490.144.
1252	Wang, X.L., F.W. Zwiers, and V.R. Swail. 2004. "North Atlantic Ocean Wave Climate Change
1253	Scenarios for the Twenty-First Century." Journal of Climate 17 (12): 2368–83.
1254	doi:10.1175/1520-0442(2004)017<2368:NAOWCC>2.0.CO;2.
1255	Wilcock, P.R., C.H. Orr, and J.D.G. Marr. 2008. "The Need for Full-Scale Experiments in River
1256	Science." Eos, Transactions American Geophysical Union 89 (1): 6-6.
1257	doi:10.1029/2008EO010003.
1258	Wilcock, P R. 1993. "Critical Shear Stress of Natural Sediments." Journal of Hydraulic

- 1259 Engineering 119 (4): 491–505.
- Willson, C.I.S., N. Dill, W. Barlett, S. Danchuk, and R. Waldron. 2007. "Physical and Numerical
- Modeling of River and Sediment Diversions in the Lower Mississippi River Delta." In *Coastal*
- 1262 *Sediments '07*, 749–61. Reston, VA: American Society of Civil Engineers.
- doi:10.1061/40926(239)57.
- Wobus, C.W., G.E. Tucker, and R.S. Anderson. 2010. "Does Climate Change Create Distinctive
- Patterns of Landscape Incision?" *Journal of Geophysical Research: Earth Surface* 115 (F4).
- Wiley Online Library.
- 1267 Yager, E.M., M. Kenworthy, and A. Monsalve. 2015. "Taking the River inside: Fundamental
- Advances from Laboratory Experiments in Measuring and Understanding Bedload Transport
- Processes." *Geomorphology* 244 (September): 21–32. doi:10.1016/j.geomorph.2015.04.002.
- 1270 Yalin, M.S. 1959. "Über die Naturähnlichkeit der Geschiebebewegung bei Modellversuchen." Die
- 1271 Bautechnik, 36. Jahrgang, no. 3: 96–99.
- 1272 Yalin, M.S. 1971. *Theory of Hydraulic Models*. London, UK: Macmillan.
- 1273 Yalin, M S, and J W Kamphuis. 1971. "Theory of Dimensions and Spurious Correlation." *Journal*
- 1274 of Hydraulic Research 9 (2). Taylor & Francis Group: 249–65.
- Young, W J, and T Davies. 1991. "Bedload Transport Processes in a Braided Gravel-Bed River
- 1276 Model." Earth Surface Processes and Landforms 16: 499–511.
- 1277 Zanke, U.C.E. 2003. "On the Influence of Turbulence on the Initiation of Sediment Motion."
- 1278 International Journal of Sediment Research 18 (1): 1–15.
- 1279 Zhao, G., P.J. Visser, J. Lu, and J.K. Vrijling. 2013. "Similarity of the Velocity Profile in
- Geometrically Distorted Flow Model." *Flow Measurement and Instrumentation* 32 (August).
- 1281 Elsevier: 107–10. doi:10.1016/J.FLOWMEASINST.2013.04.005.

- 1282 Zwamborn, J.A. 1966. "Reproducibility in Hydraulic Models of Prototype River Morphology." La
- 1283 *Houille Blanche*, no. 3(April). EDP Sciences: 291–98. doi:10.1051/lhb/1966020.