

# A Review of application building information modeling (BIM) during preconstruction stage: retrospective and future directions

Article

**Published Version** 

Creative Commons: Attribution 3.0 (CC-BY)

Open access

Santi, E. N. L., Zakaria, R., Aminudin, E., Chai, C. S., Yusof, A. and Fatihi Hafifi Che Wahid, C. M. (2018) A Review of application building information modeling (BIM) during preconstruction stage: retrospective and future directions. IOP Conference Series: Earth and Environmental Science, 143. 012050. ISSN 1755-1315 doi: https://doi.org/10.1088/1755-1315/143/1/012050 Available at http://centaur.reading.ac.uk/78873/

It is advisable to refer to the publisher's version if you intend to cite from the work.

To link to this article DOI: http://dx.doi.org/10.1088/1755-1315/143/1/012050

Publisher: IOP

All outputs in CentAUR are protected by Intellectual Property Rights law, including copyright law. Copyright and IPR is retained by the creators or other copyright holders. Terms and conditions for use of this material are defined in



the End User Agreement.

## www.reading.ac.uk/centaur

## CentAUR

Central Archive at the University of Reading

Reading's research outputs online

#### PAPER • OPEN ACCESS


### A Review of Application Building Information Modeling (BIM) During Pre-Construction Stage: Retrospective and Future Directions

To cite this article: Santi Edra Nisa Lau et al 2018 IOP Conf. Ser.: Earth Environ. Sci. 143 012050

View the article online for updates and enhancements.

#### **Related content**

- <u>The Use of BIM Information Building</u> <u>Models in Environmental Protection</u> Wenke Qin
- Introduction of Building Information Modeling (BIM) Technologies in Construction M A Milyutina
- Research on the application of BIM technology in the whole life cycle of construction projects
   CHEN Chang-liu, KOU Wei-wei and YE Shuai-hua



## IOP ebooks<sup>™</sup>

Bringing you innovative digital publishing with leading voices to create your essential collection of books in STEM research.

Start exploring the collection - download the first chapter of every title for free.

**IOP** Publishing

### A Review of Application Building Information Modeling (BIM) During Pre-Construction Stage: Retrospective and **Future Directions**

#### Santi Edra Nisa Lau<sup>1</sup>, Rozana Zakaria<sup>2</sup>, Eeydzah Aminudin<sup>3</sup>, Chai Chang Saar<sup>4</sup> Aswadi Yusof<sup>5</sup>, Che Muhammad Fatihi Hafifi Che Wahid<sup>1</sup>

<sup>1</sup> Postgraduate Student, Faculty of Civil Engineering, Universiti Teknologi Malaysia

<sup>2</sup>Associate Professor, Faculty of Civil Engineering, Universiti Teknologi Malaysia

<sup>3</sup> Lecturer, Faculty of Civil Engineering, Universiti Teknologi Malaysia

<sup>4</sup> Lecturer, University of Reading Malaysia

<sup>5</sup> GIS Manager for Klang Valley Mass Rapid Transit Project, of Civil Engineering, Universiti Teknologi Malaysia

Corresponding email: <u>eeydzah@utm.my</u>

Abstract. Pre-construction is one of the biggest areas of risk and uncertainty in construction project as it deals with subsurface ground conditions information. The amount of detail data needed in pre-construction especially for existing data modelling and site analysis should be sufficient enough to ensure that significant risks could not reasonably be anticipated. Current practicing method in interpreting data during this stage tasks reveal limitation. Construction industry faced many obstacles due to the depends on the traditional practice; paper-based document which missing and redundant data always happened. In recent years, there has been a shift in construction where people move to BIM application because of its potential to reduce the problem faced by infrastructure world. BIM has become a successful technology and widely popular in the construction world especially in developed countries because of its potential. Nowadays, people are moving one step ahead in BIM which is adoption of BIM during pre-construction stage. Thus, this paper review studies centered on BIM-integrated modelling during preconstruction stage. But there is lack of practical researches have been made during this stage. Although a large number of studies on BIM have been conducted in the past decade, a lack of consensus remains among researchers and practitioners regarding the applications of BIM during pre-construction stage, the availability of subsequent data integration tool for geotechnical activity. A comprehensive literature review was conducted for data collection and analysis. After in-depth review of journal articles widely cover the application of BIM, this study summarizes an overview and critical reflection of geotechnical data integration using BIM during pre-construction stage. The results are useful for the identification of research clusters and topics in the BIM community.

#### **1. Introduction**

A standard project typically has three phases; pre-construction phase, construction phase and postconstruction phase [1]. Pre-construction is one the biggest areas of risk and uncertainty in construction project as it deals with subsurface ground conditions and geotechnical information. Ham et al. [2] summarized that this phase is where gathering necessary information is done in advance to set the direction of project as well as to start the construction. Tegtmeir [3] stated that any project that deals with geotechnical data consider as a complicated work as it begins with site investigation and data



Content from this work may be used under the terms of the Creative Commons Attribution 3.0 licence. Any further distribution of this work must maintain attribution to the author(s) and the title of the work, journal citation and DOI. Published under licence by IOP Publishing Ltd

CUTE 2018	IOP Publishing
IOP Conf. Series: Earth and Environmental Science 143 (2018) 012050	doi:10.1088/1755-1315/143/1/012050

interpretation from public sources by sub-contractor before it can be integrated into 3D programme and simplifying it for design and construction purpose.

The building and construction industry today has been driven to use Building Information Modeling (BIM) in their project in conjunction with an idea to transform the construction industry to be highly productive, environmentally sustainable, with global competitive players while focused on safety and quality standards. Different people have different way in describing BIM [4] but they still share the same concept of and it is an important note that there is no single satisfactory meaning behind BIM. From Papadonikolaki et al. [5] perspective, BIM is an acronym to replace 'Building Product Modelling' (BPM) which widely used to describe the broad concept of IS in construction [6]. Surely, BIM is gradually changing the way of data being collected and analyse specifically during preconstruction phase; paper-based document to object-based modelling.

Subsurface aspect such as geology and geo-technical always being neglected and current practice do not provide sufficient data for realistic 3D modelling [4][7][8][9]. Currently less study conducted to evaluate and compare the data integration process during pre-construction phase for traditional system and BIM adoption. Such a study could help to understand the current trends of BIM adoption in geotechnical data integration and later on identify the research gaps. Therefore, this paper aims to compare the conventional and current practices of pre-construction development, to provide an analytical review of the current BIM adoption for geotechnical data integration during pre-construction stage, and identify the gaps in BIM development and adoption.

In order to address the above-mentioned research questions, this study conducts a critical review on geotechnical data integration process during pre-construction stage for construction using Building Information Modeling (BIM). The structure of this review paper is organized as follows. Chapter 2 specifically illustrates about the research methodology of this review. While, chapter 3 discussing the application of BIM during pre-construction stage.

#### 2. Methodology

To review the geotechnical data integration during pre-construction stage using BIM, three steps were carried out. First step, a comprehensive literature review was conducted to increase the understanding of data integration process during pre-construction phase and the differences between traditional method and BIM-based method. Connecting BIM and pre-construction stage is the main concept of "geotechnical data integration" that which will be discussed in this review paper. This process involves an identification of a set of keywords before an intensive literature can be done later on. The main keywords that can represent this review are "BIM", "Building Information Modelling, pre-construction", "geotechnical data", "data integration", "safety", "quality", "time", "cost", and "budget". Once all the keywords being identified, the second step is to apply it in web search in online academic publication databases, i.e. "Web of Science", "Sciencedirect", "Scopus", and "Google Scholar". All of these web search engine is function for collecting academic and applied publications related to this topic. Only relevant reading materials such as conference papers, thesis, dissertations, journals and article can be accepted. Publication which include the keywords in the Title/Abstract/Keywords are selected to be reviewed. Most of the journal article found for this study were from leading journals of this area (e.g. Safety Science, Automation in Construction, International Journal of Project Management, Journal of Computing in Civil Engineering, Renewable & Sustainable Energy Reviews, Reliability Engineering & System Safety), publications from conference proceedings and other sources of professional associations, standard committees (e.g. HSE, ISO) and authorities. In the last step, all publications are analysed critically and being compare to identify current process, obstacles and future work to close these gaps. This strategy is also adopted by many previous studies, such as Zou et al. [10] and Li et al. [11].

#### 3. Findings

#### 3.1. Pre-construction Phase

CUTE 2018	IOP Publishing
IOP Conf. Series: Earth and Environmental Science 143 (2018) 012050	doi:10.1088/1755-1315/143/1/012050

The preconstruction phase of a project also known as planning and design phase [12]. Pre-construction phase is one of the important phases in construction that control the successful of project as stated in a study by Bakar et al. [13]. In response to that, many researchers have already acknowledged the significance of effective planning practices and integration of designer and contractor in the early stages of construction project life cycle [13]. Basically, the amount of detail data needed in pre-construction information especially for existing data modelling and site analysis should be sufficient enough to ensure that significant risks could not reasonably be anticipated. Gathering all information for the sake of designer and contractor really needed throughout the project before they can start work on any particular element such as design.

Kolltveita and Gronhau [14] stated that pre-construction or sometimes called as early phase is the process and activities that lead to, and immediately follow, the decision to undertake feasibility studies and to execute the main project. He continued to explain that the main tasks in this part of the early phase are feasibility studies, value analysis, formulation of project goals.

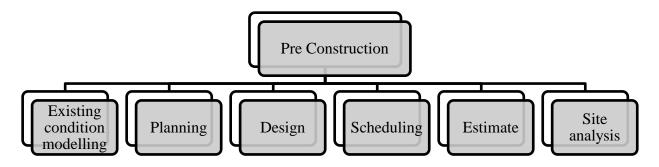


Figure 1: Activities in pre-construction phase by Latiffi et al. [1]

#### 3.2. Workflow of Traditional Practices

Some countries still follow the traditional method of obtaining data for geotechnical information during pre-construction which is based on traditional surveying techniques such as total stations, physical measurement, and photography [15]. Then, all the data will be transferred to software before it can be used for design stage and the product of the integration is a paper-based document [14]. The method used to integrate data for geotechnical activity is via reports containing 2D site plans and log sheets and the engineer will think and visualize it in 3D [16]. Figure 1 shows the principle of geotechnical data journey laid out by Child et al [17] where the workflow is a linear waterfall process and will be ended up at national and local archive in form of paper-based document. The result data is passed to the following phase after the work in one phase is done [18].

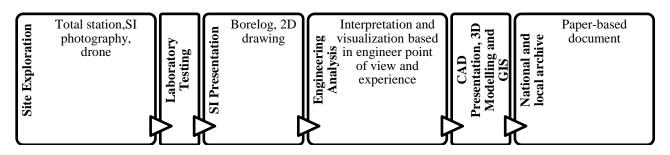


Figure 2: Traditional Approach by Child et al. [18]

<sup>3.3.</sup> Workflow of BIM Practices

CUTE 2018	IOP Publishing
IOP Conf. Series: Earth and Environmental Science 143 (2018) 012050	doi:10.1088/1755-1315/143/1/012050

3D scanning to modelling can be an impressive tool for facilities that are facing difficulties dealing with old and traditional systems like paper-based document in post-construction phase. Furthermore, particular technologies, such as the use of cloud computing [19], and 3D scanning [20] have facilitated adoption and added value to BIM. The integration of BIM through the model provided via 3D scanning ensure higher functionality [21], waste reduction, higher productivity and profit [22]. BIM provide benefit: overlap, reduce real project risks; irrelevant document eliminated; waste reduces; productivity increase; costs decrease; profit increase as improve product, improve services deliver, or expand market share [22].

Bentley [23] and Autodesk [16] are the example of a leading global provider of comprehensive software solutions that provide software to integrated data of geotechnical such as terrain, subsurface condition and etc and provide a modelling to represent surface condition and information. By that, a comprehensive project can be delivered. BIM application stops at the preconstruction phase with a limited amount of research regarding data collection of the construction process [24]. In recent years, most virtual 3D city models have been realised as purely graphical or geometrical models, neglecting semantic and topological aspects.

Previously, the data journey believed to be flat but nowadays it should be round (as in figure 3) and ingoing which available throughout the life of project and lead to the effective interpretation of ground conditions and characterization of the site [17]. Child et al. [17] continued to explained that visualizations being generated by tools and ended in the form of a digital archive.



Figure 3: The data journey transformed by Child et al. [17]

#### 3.4. Challenges with BIM Practices

The use of BIM for pre-construction phases is not as popular as other phases of the project despite these successful applications [25]. Even, the application of BIM in pre-construction phase is more evident [1][26] than during the construction and post-construction phases because there are many activities in pre-construction but the use of BIM for pre-construction phase still not gained a wide acceptance in industry [25]. BIM became compulsory for applying to the tenders in developed countries [26] although it took some time for the government to encourage the development of modelling [17] but rarely used in developing countries such as Malaysia [27] due to the comfortableness of using the old method and cost that need to be considered to change to new method. Current software available also has lacking as tabulated in table 1.

IOP Publishing

 IOP Conf. Series: Earth and Environmental Science 143 (2018) 012050
 doi:10.1088/1755-1315/143/1/012050

Name	Author/ Date	Using	Primitiv e	Entity object	Model base	Advantage	Disadvantag e
SSM	Zlatanova [28]	City visualiz ation	Node, Planar face	Point, Line, Surface, Body	Simplex concept	Abstract primitives easily, small storage	Update dynamicall y and modify are complex, constructi ve objects are multi- values
UDM	Coors [29]	City visualiz ation	Node, Triangl e	Point, Line, Surface, Body	Triangu Iation	Abstract primitives easily, small storage, facial visualize	Update dynamicall y and modify are complex
OO3D	Shi Wenzhong, Yang bisheng [30]			Point, Line, Surface, Volume	00 modelin g	Complex object, LOD, Visualization	
GTP	Wu LiXin [31]	Geologic al engineer ing	Node, Line (TIN-L, side- L), Face (TIN-F, Side- F), GTP, diagona I	Point, Line, Surface, Body	Body divide	Topology completely, 3D expression of geology, based on drill hole data	Difficult to visualizat ion of complex geological object
TEN+Oct ree	Li Qingquan, Li Deren [32]	Geologic al engineer ing	Octree 、TEN		Octree express whole, TEN express part	Improve the precision of objects, reduce data storage	Difficult to build topology of spatial objects
CityGML	Tegtmeier, [3], Jayakody et al. [33]	Geotechn ical extensio n	3D-GEM, XML- based format		Geo- informa tion	Representativ e of 3D digital terrain models, buildings, vegetation, water bodies, transportation facilities or city furniture.	Less presentati ve to users
GIS	Hack [34]	BIM extensio			Point, edge,	3D visualization	No proper integratio

**IOP** Publishing

		n	polylin e, polygon , 3d Solid	system of built environment and urban system	n of the boreholes and other geological and geotechnic al data.
GeoBIM	Hack [34]	BIM extensio n		Integration of surface and subsurface data	Not a complete set of integrated formats to handle surface and subsurface data.
Holebase SI	Morin, 2014 [35]	Autocad Civil 3D Extensio n		HoleBASE SI and AutoCAD Civil 3D combine to generate and maintain comprehensive 3D models of the geology that can be integrated with any other project designed data.	

IOP Conf. Series: Earth and Environmental Science **143** (2018) 012050 doi:10.1088/1755-1315/143/1/012050

#### 4. Discussion

An important aspect of this review is to find out research gaps in current BIM-based data integration through a systematic and critical review, which is discussed as follows:

According to the reviewed paper, the data needed and the software used are the main things that need to be considered. Everyone know that BIM is the latest innovation that considered as an intelligent 3D model because of it abilities to efficiently plan, design, construct, and manage buildings and infrastructure. Latest invention is reality capture where it will use drone to capture all the points and integrate it using BIM to obtain terrain of land make the process become easier. But, the integration data process is the most critical work. The review acknowledged the fact that the optimal software-BIM not yet be found [36]. Kessler et el. [9] also shared the same fact where geology part is still absent from most BIM models but a standard software that already available in market can be used to access and visual geotechnical data. but technology together with data transfer standards. From table 2 it can be seen that all the available software has their own benefits and disadvantages. All the software stated have something lack such as soil strength parameter, the bearing capacity characteristic and soil stratigraphy not being included in the model. It will be an interesting technology if a new BIM software can produce an intelligent model that consider these three main categories [37]. The

CUTE 2018

IOP Conf. Series: Earth and Environmental Science 143 (2018) 012050 doi:10.1088/1755-1315/143/1/012050

development of standardized geotechnical data format and interpretation will give a detailed insight of the underground condition that can help the whole project life cycle.

#### 5. Conclusion

As conclusion, a further research in the field needs to be focused towards data integration modelling, on finding the new technology or tools that can be work together with BIM to provide 3D topological modelling and semantic models. In addition, the research in the area also needs to study on the conditions of such an implementation, the prototype software components (developed, verified/validated during the research) demonstrated a technical proof-of-concept for the transfer of building information and the use of BIMs in facilitating these processes. The research results demonstrated that BIMs provide the required level and amount of (geometric and semantic) information (about the building) for the seamless automation of the data management in these process, and the research also showed that although there are still barriers in the transformation process it is possible to represent a high level of geometric and semantic information acquired from BIMs in the geospatial environment. Even though the research in the area is mainly focused on the transfer of geometric information into the geospatial environment, the success of such an effort will mainly depend on the efficiency in representing the semantic information in the geospatial environment.

#### 6. References

- [1] Latiffi A A, Mohd S, Kasim N, & Fathi M S 2013 Building information modeling (BIM) application in Malaysian construction industry *International Journal of Construction Engineering and Management*. 2(A) 1-6.
- [2] Ham N H, Min K M, Kim J H, Lee Y S & Kim J J 2008 November A study on application of bim (building information modeling) to pre-design in construction project In *Convergence and Hybrid Information Technology, ICCIT'08. Third International Conference on* Vol. 1 pp. 42-49). IEEE.
- [3] Tegtmeier W, Zlatanova S, Van Oosterom P J M, & Hack H R G K 2014, 3D-GEM: Geotechnical extension towards an integrated 3D information model for infrastructural development *Computers & geosciences*. 64 126-135.
- [4] Zhang J, Wu C, Wang Y, Ma Y, Wu Y & Mao X 2017 The BIM-enabled Geotechnical Information Management of a Construction Project *Computing*. (2) 1–17.
- [5] Papadonikolaki E, Vrijhoef R, & Wamelink J W F 2015- September A BIM-based supply chain model for AEC In *1st Conference in Building Information Modelling (BIM) in Design, Construction and Operations* (pp. 181-193). WIT Transactions on The Built Environment.
- [6] Cerovsek T. 2011 A review and outlook for a 'Building Information Model'(BIM): A multi standpoint framework for technological development *Advanced engineering informatics*. 25(2), 224-244.
- [7] Breunig M, & Zlatanova S. 2011, 3D geo-database Research: Retrospective and future Directions *Computers and Geosciences*. *37*(7), 791–803.
- [8] Hack R 2010 November Integration of Surface and Subsurface Data for Civil Engineering. *Information Technology in Geo-Engineering*. 37–49.
- [9] Kessler H, Wood B, Morin G, Gakis A, Mcardle G, Dabson O, & Dearden R 2015 Building Information Modelling (BIM) A Route for Geological Models to Have Real World Impact (Vol. 101).
- [10] Zou Y, Kiviniemi A & Jones S W 2017 A review of risk management through BIM and BIMrelated technologies. *Safety Science*. 97, 88–98
- [11] Li X, Wu P, Shen G Q, Wang X & Teng Y 2017, Mapping the knowledge domains of Building Information Modeling (BIM): A bibliometric approach. *Automation in Construction*, 84(September), 195–206.
- [12] Schierholz J 2012 Evaluating the preconstruction phase in a Construction Manager/General Contractor Project. *Journals in Business & Management*. 1(2) 25–27.

IOP Conf. Series: Earth and Environmental Science 143 (2018) 012050 doi:10.1088/1755-1315/143/1/012050

- [13] Bakar A Hamid A & Embi M R 2016, Review on Application of Building Information Modelling in Interior Design Industry *Journal of Business and Technology*. 2 3(2) 1–6.
- [14] Kolltveit B J & Grønhaug K 2004 The importance of the early phase: the case of construction and building projects. *International Journal of Project Management*. 22(7), 545 551.
- [15] Suchocki M 2017 THE BIM-FOR-RAIL OPPORTUNITY. WIT Transactions on The Built Environment. 169 37-44.
- [16] AutoCad/Autodesk 2010 http://usa.autodesk.com/ .
- [17] Child P, Grice C & Chandler R 2014 The Geotechnical Data Journey. 83–88.
- [18] Zhang J, Wu C, Wang L, Mao X & Wu Y 2016. The Work Flow and Operational Model for Geotechnical Investigation Based on BIM *IEEE Access*. 3536(115) 1–1.
- [19] Jiao Y, Wang Y, Zhang S, Li Y, Yang B & Yuan L 2013, A cloud approach to unified lifecycle data management in architecture, engineering, construction and facilities management: Integrating BIMs and SNS Advanced Engineering Informatics. 27(2)173-188.
- [20] Arayici Y, Onyenobi T & Egbu C 2012 Building Information Modelling (BIM) for Facilities Management (FM) *International Journal of 3-D Information Modeling*. 1(1) 5573.
- [21] Aziz N D, Nawawi A H & Ariff N R M 2016 Building Information Modelling (BIM) in Facilities Management: Opportunities to be Considered by Facility Managers *Procedia-Social* and Behavioral Sciences. 234 353–362. https://doi.org/10.1016/j.sbspro.2016.10.252
- [22] Smith D K & Tardif M 2009 Building information modeling: a strategic implementation guide for architects, engineers, constructors, and real estate asset managers. John Wiley & Sons.
- [23] Bentley. <u>http://www.bentley.com/nl-NL/</u>.
- [24] Goedert J D & Meadati P 2008 Integrating construction process documentation into building information modeling. *Journal of construction engineering and management*. 134(7) 509-516.
- [25] Karan E P & Irizarry J 2015 Extending BIM interoperability to preconstruction operations using geospatial analyses and semantic web services *Automation in Construction*. 53, 1–12.
- [26] Hadzaman H A N, Takim R, Nawawi A & Fadhil M 2016 An Exploratory Study: Building Information Modelling Execution Plan (BEP) Procedure in Mega Construction Projects An Exploratory Study: Building Information Modelling Execution Plan (BEP) Procedure Malaysian Construction Research Journal. 1 (November) 29–40.
- [27] Kassem M & Succar B 2017 Macro BIM Adoption: Comparative Market Analysis Automation in Construction. 81(May) 286–299.
- [28] Zlatanova Siyka 2000 3D GIS for Urban Development ITC Dissertation
- [29] Coors V 2007 3D GIS in Networking environments. CEUS Computers *Environment and Urban Systems*. 27: 345–357.
- [30] Shi W, Yang B & Li Q 2003 An object-oriented data model for complex objects in three dimensional geographical information systems. *International Journal of Geographical Information Science*. 17(5) 411-430.
- [31] Wu L 2004 Topological relations embodied in a generalized tri-prism (GTP) model for a 3D geoscience modeling system *Computers & Geosciences*. *30*(4) 405-418.
- [32] Yanbing W, Lixin W, Wenzhong S & Xiaomeng L 2007 On 3D GIS spatial modeling In *ISPRS* Workshop on Updating Geo-spatial Databases with Imagery & The 5th ISPRS Workshop on DMGISs. ISPRS.
- [33] Li X, Wu P, Shen G Q, Wang X & Teng Y 2017 Mapping the knowledge domains of Building Information Modeling (BIM): A bibliometric approach Automation in Construction. 84(September), 195–206.
- [33] Jayakody A, Rupasinghe L, Perera K A M S, Herath H H P M, Thennakoon T M A & Premanath S U 2013 The Development of the CityGML GeoBIM Extension for Real Time Assessable Model (*Integration of BIM and GIS*).
- [34] Hack R 2010 Integration of Surface and Subsurface Data for Civil Engineering Information *Technology in Geo-Engineering*. (November), 37–49.
- [35] Morin G, Hassall S & Chandler R 2014 Case study-the real life benefits of geotechnical building information modelling *Toll*, *DG*, *Zhu*, *H. et al*, 95-102.

IOP Conf. Series: Earth and Environmental Science 143 (2018) 012050 doi:10.1088/1755-1315/143/1/012050

- [36] Bryde D, Broquetas M & Volm J M 2013 The Project Benefits of Building Information Modelling (BIM) International Journal of Project Management. 31(7) 971–980.
- [37] Tawelian L R & Mickovski S B 2016 The Integration of Geotechnical Data into the BIM Process *Procedia Engineering*. *143* 734–741.

#### Acknowledgments

The authors would like to express their deep gratitude to the Ministry of Higher Education Malaysia and Universiti Teknologi Malaysia for supporting financial grant, Cost Centre No: Q.J130000.2522.19H53 & R.J130000.7322.4B291, research team members Green PROPMT and Department of Construction Management, UTM together with opportunity for the research