Tabique Construction Characterization in Douro North Valley, Portugal: A First Step to Preserve this Architectural Heritage

J. PINTO¹, H. VARUM², D. CRUZ¹, D. SOUSA¹, P. MORAIS¹, P. TAVARES¹, J. LOUSADA¹, P. SILVA¹, J. VIEIRA¹ ¹Engineering Department / CQVR / Forest Department Trás-os-Montes e Alto Douro University 5001-801 Vila Real PORTUGAL ²Civil Engineering Department University of Aveiro 3810-193 Aveiro PORTUGAL ¹tiago@utad.pt http://www.utad.pt ²hvarum@ua.pt http://www.ua.pt

Abstract: - The tabique is one of the main Portuguese traditional building techniques, which is based on raw materials as earth and wood. In general, a tabique wall is formed by a simple timber structure covered by earth. Earth has an important role in this system because it protects the internal timber structure as well as is a finishing. The Trás-os-Montes e Alto Douro is the northeast region of Portugal and it is very rich in terms of tabique heritage construction. Meanwhile, the existing tabique constructions show a generalized advanced stage of deterioration. This aspect associated to the fact that there is still a lack of scientific studies done in this field motivated this research work, which its main objectives are to identify the building process of tabique elements and to identify/characterize the applied materials. It is intended to stimulate and to give guidance for future rehabilitation works in this field. Taking into account that this region has a large area, it was necessary to divide this work in six stages related to the six council associations, which are Alto Tâmega; Terra Quente Transmontana; Terra Fria do Nordeste Transmontano; Vale do Douro Norte; Vale do Douro Sul and Douro Superior. This work is focused on the council association of Vale do Douro Norte (Douro North Valley), and uses twelve constructions as study case.

Key-Words: - Tabique, timber structures, raw materials, urban rehabilitation, materials characterization, traditional construction techniques, sustainability

1 Introduction

The most popular traditional Portuguese building techniques that use earth as a building material are taipa, adobe and tabique [1]. A tabique element, such as a wall, is formed by a timber structure covered by an earth-based mortar plaster layer. This research work is focused on the study of the tabique technique in the region of Trás-os-Montes e Alto Douro. This is northeast region of Portugal, where this traditional Portuguese building technique has a significant incidence.

Taking into account that the traditional technical knowledge was loosed, on the other hand, there is still a lack of scientific studies on this subject for the aforementioned region and that traditional tabique constructions show generally an advanced stage of deterioration; this research work is completely justified, intending to guide and support future conservation and rehabilitation works. From preliminary research works [1, 2], it was concluded that due to the diversity of

tabique solutions and to the dimension of the region, it would be convenient to divide the above region in subregions in order to have a handle area of work, making feasible this study highly supported on field work. Thus, the Trás-os-Montes e Alto Douro region was divided in six sub-regions, which are Alto Tâmega, Terra Quente Transmontana, Terra Fria do Nordeste Transmontano, Vale do Douro Norte, Vale do Douro Sul and Vale do Douro Superior. The tabique constructions of the Vale do Douro Sul sub-region were already studied and reported on [3]. Meanwhile, a study of tabique constructions in the sub-region of Alto Tâmega is being developed. This research work is related to the subregion of Douro North Valley (Vale do Douro Norte). To achieve the objectives of this work, several technical visits to this sub-region were done in order to locate and select representative tabique constructions, to collect data of the selected buildings and the related construction details. All the information collected was organized in appraisal forms. For each construction were

extracted material samples for the experimental characterization.

It was found that the most common use of tabique technique was in interior partition walls, but can be also found in exterior façade walls. The majority of the existing tabique constructions are detached houses with two storeys and, generally, this constructions show an advanced stage of deterioration, which can dangerously progress till the total construction loss. From the research done on the selected representative constructions, it was concluded that the most common materials used are the Pinus pinaster for the timber structural elements, earth for the mortars covering the timber structure, and steel nails for the connection between timber elements.

2 Council Association of the Douro North Valley (AMVDN)

The council association of the Douro North Valley (AMVDN) is one of the six council associations that form the Trás-os-Montes e Alto Douro region.

The seven councils of the AMVDN are Murça, Alijó, Sabrosa, Peso da Régua, Mesão Frio, Santa Marta de Penaguião and Vila Real (see Fig.1). These seven councils present all together an area of 1214 km² and a population of 112786 persons. The councils which have higher population density are Mesão Frio and Peso da Régua, with more than 180 persons/km². In contrast, Murça is the council with lower population density, approximately 37 persons/km² [4].

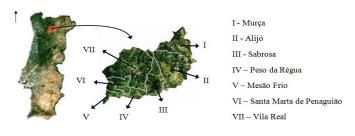


Fig.1 - Location of AMVDN in the continental Portuguese territory and its councils [4]

3 Research Strategy and Fieldwork

Taking into account that the area under study has an extension of 1214 km², it was necessary to organize and plan the field work in order to achieve efficiently the proposed first objectives without excessive time consuming tasks and as have been adopted in other similar research projects [5, 7, 8, 9, 10]. Therefore, the field work consisted on the following logic sequential tasks: (i) to visit all the seven councils areas in order to select the tabique constructions to be detailed studied and to interview retired builders; (ii) to contact the

building owner of each construction and to ask for permission; (iii) to visit the constructions, making an extensive photographic report of the construction details, measuring the buildings and its constructive elements, and getting material's samples for the experimental characterization studies to be made at the laboratories.

For the buildings survey, it was adopted the application form presented in Fig.2, which was very helpful in the compilation and systematization of the information needed for this research work. The application form structure and contents was detailed explained and justified in [3].

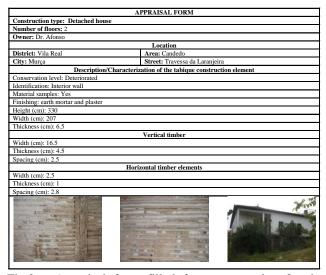


Fig.2 - Appraisal form filled for an example of a house construction of tabique in Candedo, Murça council (April 2009)

In the framework of this research project were studied twelve tabique constructions, which location is indicated in Fig.3. The selected constructions are a sampling representative of the existing tabique constructions in the AMVDN. As already stated, this type of construction is fully disseminated in the entire AMVDN region.

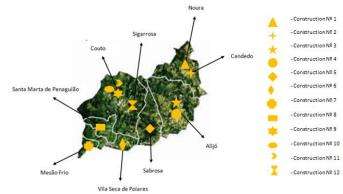


Fig.3 - Location of the twelve tabique constructions studied

For this research work, it was defined a global conservation scale to identify the deterioration stage of

each tabique constructions analyzed. Fig.4 shows the proposed conservation scale.

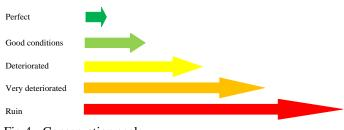


Fig.4 - Conservation scale

4 Field Work Results and Analysis

Fig.5 shows the twelve constructions studied in this research work. This figure also indicates the adopted designation for each construction, which will be related to the designation used for the different material samples collected and studied.



Fig.5 - Tabique constructions studied in the AMVDN

Table 1 summarizes the principal data collected for the twelve tabique constructions studied within this research.

Table 1 - Data collected for the twelve tabique constructions studied

Construction			Tabique walls					Wooden structure elements						
								Vertical elements			Horizontal elements			
Label and type		N° of storeys	Location	Height (cm)	Width (cm)	Thickness (cm)	Finishing	Conservation state	Width (cm)	Thickness (cm)	Space between elements (cm)	Width (cm)	Thickness (cm)	Space between elements (cm)
N" 1	detached house	2	exterior façade on the first storey	200	484	12	whitewash	deteriorated	14	3	1.5	3	1	4
N* 2	detached house	2	interior wall on the first storey	330	207	6.5	whitewash	deteriorated	16.5	4.5	2.5	2.5	1	2.8
N* 3	terraced house	3	interior wall on the first storey	330	255	10	whitewash	deteriorated	20	3	1	2.5	1	4
N" 4	detached house	2	interior wall on the first storey	260	383	10	whitewash	deteriorated	12	4.5	2	3	1	2.5
N" 5	detached house	2	interior wall on the first storey	290	295	8	wallpaper	good conditions	19	3	1	2	1.5	2
N" 6	detached house	2	interior wall on the first storey	330	370	5.5		very deteriorated	15	4.5	1.5	2.5	1	3.5
N* 7	detached house	2	exterior façade on the ground and first storeys	660	385	7	slate board	very deteriorated	13	5	2	4	1	2.5
N" 8	detached house	3	interior wall on the first storey	260	270	5.5	whitewash	very deteriorated	18	2.5	5	2	1.5	3.5
N"9	detached house	2	exterior façade on the first storey	200	537	10	whitewash	deteriorated	21.5	3	2	2.3	1	3.5
N* 10	detached house	2	exterior façade on the first storey	200	367		whitewash	deteriorated				3.25	2	4
N* 11	detached house	2	exterior façade on the first storey	250	200	п	whitewash	rain	14	2	2	2.5	1.5	3
Nº 12	detached house	2	interior wall on the first storey	222	160	9.5	whitewash	very deteriorated	18	5.5	2.5	3	1.5	3

Based on the data of Table 1, it is possible to notice that most of the tabique constructions of the AMVDN region are detached houses of two storeys where the tabique constructive elements basically appears as interior partition walls located on the first storey. However, it should be underlined a very interesting aspect observed, specifically were found frequently exterior façade tabique walls on the first storey level.

From the conservation stage observed *in-situ*, the majority of the inspected constructions were classified as "deteriorated", according to the conservation scale presented in Fig.4. Only one of the studied tabique constructions showed a good level of conservation.

Regarding to the timber structural components of the tabique construction elements, data of Table 1 shows that no uniform dimensions of the timber elements were found. However, typical dimensions details of tabique walls are presented in Fig.6 and Fig.7, for interior and exterior tabique walls, respectively. The dimensions presented are the most common dimensions founded for each component of the inspected tabique constructions, which individual dimensions were presented in Table 1.

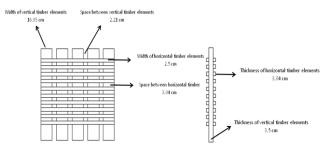


Fig.6 – Detail for the timber structure of a typical interior tabique wall

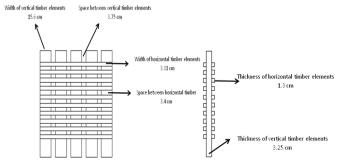


Fig.7 – Detail for the timber structure of a typical exterior tabique wall

5 Materials Identification and Characterization

In order to identify and characterize the materials traditionally used in the tabique constructions, an experimental campaign was developed using the materials samples collected at the studied constructions during the fieldwork.

Apart from the metal nails used to connect the timber elements, the most relevant tabique construction materials are earth and timber, natural materials.

5.1 Mortar

The timber structure of a tabique constructive element is covered on both sides by mortar, usually an earth-based material.

A granulometric analysis was done at the Material and Soil Laboratory of the University of Trás-os-Montes e Alto Douro (UTAD), using the mortar samples collected. Results of the granulometric analysis have shown that the soil typically used for the production of these mortars is composed by 75% of sand and 25% of silt and clay, approximately.

In order to identify the chemical and mineralogical elementary composition of the samples mortars collected, scanning electron microscopy/energy dispersive spectroscopy (SEM/EDS) and X-ray tests were performed, in the Microscopic Electronic Unity of the UTAD. Similar tests have been already done in the framework of other research projects (see [2] and [6]), to characterize the available and used materials for the local traditional constructions. The results obtained by the SEM/EDS test are presented in Table 2 and the results of the X-ray test are shown in Fig.8.

Table 2 - Results of SEM/EDS tests

Chemical element (%)	Reference	Earth based mortar samples							
Chemical element (76)	sample	02	04	05	06	07	08		
Oxygen (O)	48.12	46.10	47.13	48.49	45.27	44.90	44.91		
Sodium (Na)	0.62		0.52	1.19	0.63		0.88		
Magnesium (Mg)	0.89	1.15	0.62	0.77	1.57	1.11	1.39		
Aluminium (Al)	12.90	12.74	16.53	10.30	10.73	15.01	13.04		
Silicon (Si)	29.04	28.02	26.38	17.70	26.89	25.63	27.53		
Phosphorus (P)				0.21	0.16		0.26		
Sulphur (S)			0.19	0.66	0.26		0.08		
Chlorine (Cl)			0.08	0.07	0.30	0.08	0.12		
Potassium (K)		3.08	3.09	1.47	3.06	2.95	3.86		
Calcium (Ca)		0.28	0.25	<u>16.38</u>	5.03		1.08		
Titanium (Ti)	0.38	0.48	0.46	0.20	0.51	0.82	0.24		
Iron (Fe)	4.36	5.52	4.51	1.90	4.94	8.99	5.95		
Copper (Cu)			0.24	0.68	0.65	0.52	0.67		

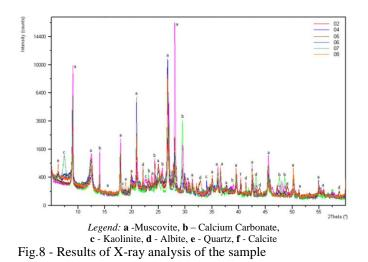
The adopted designation for the earth-based mortar samples in Table 2 is related to the constructions from where each sample was extracted (for example, earth-based mortar sample 02 means that the sample was extracted in construction 02, Fig.5). This information also means that it was not possible to get earth-based mortar samples from all the studied constructions. It was also used a sample of clay, which was designed by *reference sample* (see Table 2, column 2), to sustain the comparative analysis.

The results obtained, and presented in Table 2, confirms that the earth-based mortar used on the tabique traditional constructions of AMVDN region is, basically, a natural mixture of sand and clay, since the main chemical elements detected in the samples were the Silicon and Aluminium.

It should be underlined that one of the earth-based samples (sample 05) presented an unexpected high quantity of Calcium, namely 16.38%. Because the limestone is uncommon in this region of Portugal, it is concluded that this mortar sample has incorporated an important amount of lime.

Table 3 - Mineralogical compositions of the earth-based material samples

Samples	Mineralogical composition				
Reference sample	Muscovite + Kaolinite				
02	Muscovite				
04	Muscovite + Kaolinite				
<u>05</u>	Muscovite + Albite				
06	Muscovite + Calcite				
07	Muscovite + Kaolinite				
08	Muscovite + Quartz				



According to the information in Tables 2 and 3, and Fig.8, the covering material of the timber structure is an earth-based material, generally without the addition of an agglutinant component like cement. Only one tested sample collected from the construction 5 revealed the presence of an agglutinating in a quantity approximately to the composition of a traditional mortar (1:4 to 1:5).

5.2 Timber

During the fieldwork, it was only possible to get timber samples related to the six of the twelve constructions analyzed. The designation of each timber sample (see Table 4, column 1) is related to the adopted designation for the constructions from where that sample was extracted.

The experimental identification and characterization process of the six timber samples was done at the Laboratory of the Forest Department of UTAD. The results of the classification are presented in Table 4.

Table 4 - Identification and characterization of timber samples

Sample	Specie				
02	Populus sp				
04	Pinus pinaster				
05	Pinus pinaster				
06	Pinus pinaster / Castanea sativa				
07	Pinus pinaster				
08 Pinus pinaster					

It was concluded that the *Pinus pinaster* is the most common type of wood traditionally used in the timber structural components of the tabique elements. Moreover, *Pinus pinaster* is the most abundant type of tree in this region of Portugal.

5.3 Nails

The mechanical connection between the timber elements was usually made with nails. Hardness tests and reaction

to chemical agent tests were done at the Materials Laboratory, of the Department of Mechanical Engineering, of the UTAD, for six nail samples, collected during the inspection works to the constructions. Table 5 summarizes data related to the geometry of these nails, as well as the results of the material characterization.

Table 5 - Dimensional and material characterization results of nail samples

Sample	Length (cm)	Diameter (cm)	Type of Cross section	Material
02	5.0 / 3.0			
04	3.5			
05	4.0	0.5	square	steel
06	4.0	0.5		
07	4.0			
08	5.0			

From the characterization tests of these connectors, the experimental results indicate that these nails are made of steel. This fact contradicts the information gotten during the fieldwork, when retired builders were interviewed about this subject. They said that normally the nails used to connect the horizontal timber elements to the vertical ones were zinc based material in order to avoid any oxidation process that could deteriorate the plasters or finishings of the walls.

6 Main Conclusions

Trás-os-Montes e Alto Douro is a region rich in tabique constructions. The sub-region Douro North Valley also confirms this fact.

Generally, these constructions are based on the use of natural materials and exhibit an advanced stage of deterioration. The owners should be stimulated to preserve this wonderful and invaluable heritage.

In general, the Douro North Valley constructions that have tabique elements are detached houses of two storeys and the tabique elements are more commonly used as interior partition walls. However, exterior tabique walls can also be frequently founded at the first floor level.

The most common structural materials used in the tabique elements are the *Pinus pinaster* timber, being the timber elements connected by steel nails. In addition, this structural support system is normally covered on both sides by an earth-based material instead of conventional mortars.

The dimensions traditionally adopted for the elements of the above-described system changes quiet sharply among the constructions analyzed. However, it was originated details for the timber structure of typical interior and exterior tabique walls, with average values for the dimensions of its wooden elements. In this work, it was also proposed a conservation scale to evaluate the level of deterioration of typical tabique constructions, which was adopted in the evaluation of the construction analyzed within this project.

References:

- [1] J. Carvalho, T. Pinto, H. Varum, A. Jesus, J. Lousada, J. Morais, Construções em tabique na região de Trás-os-Montes e Alto Douro, *CINPAR* 2008, 4th International Conference on Structural Defects and Repair, Civil Engineering Department, University of Aveiro, Portugal, Ed: H. Varum, F. Carvalho, A. Costa, A. Bertini, P. Stepánek, ISBN: 978-989-95695-3-9, 2008.
- [2] J. Carvalho, J. Pinto, H. Varum, A. Jesus, J. Lousada, J. Morais, Estudo do material terra usado nas construções em tabique na região de Trás-os-Montes e Alto Douro, *TERRABRASIL 2008, VII Seminário Ibero-americano de Construção com Terra*, Universidade Estadual do Maranhão, São Luiz, MA, Brazil, Ed. UEMAS/Proterra, ISBN 978-85-86036-41-5, 2008.
- [3] J. Martinho, C. Gonçalves, F. Magalhães, J. Lousada, J. Vieira, H. Varum, P. Tavares, J. Pinto, Construção de tabique no Vale do Douro Sul, VIII SIACOT, Seminario Iberoamericano de Construcción con Tierra, Tucumán, Argentina, Ed: CRIATIAC, FAU, UNT, pp. 514-521, 2009.
- [4] ASSOCIAÇÃO DE MUNICÍPIOS DO VALE DO DOURO NORTE (on-line), Available at: http://www.amvdn.pt/amvdn_entrada.html.
- [5] R. Carvalho, H. Varum, A. Bertini, Mapeamento das construções existentes em adobe no Estado do Ceará, Brazil: Expedição Caminhos da Terra, *VIII SIACOT, VII Seminario Iberoamericano de Construcción con Tierra*, Tucumán, Argentina, Ed: CRIATIAC, FAU, UNT, pp. 514-521, 2009.
- [6] B. Silva, F. Nunes, A. Pinto, P. Tavares, H. Varum, J. Pinto, Perspectiva biomimética do ninho de andorinha-dos-beirais, *VIII SIACOT, VII Seminario Iberoamericano de Construcción con Tierra*, Tucumán, Argentina, Ed: CRIATIAC, FAU, UNT, pp. 326-332, 2009.
- [7] A.I. Che-Ani, A. Zaharim, M.F.M. Zain, N. Mohd-Tawil, M. Surat, Timber Defects in Building: A Study of Telapak Naning, Malacca, Malaysia, WSEAS Transactions on Environment and Development, Vol.5, No.1, 2009, pp. 109-118.
- [8] J. Burley, L. Loures, Conceptual Precedent: Seven Landscape Architectural Historic Sites Revisited, WSEAS Transactions on Environment and Development, Vol.5, No.1, 2009, pp. 55-64.

- [9] F.P. Fonseca, R.A.R. Ramos, Rural areas towards a challenge to territorial governance: the case of the Portuguese municipality of Almeida, WSEAS Transactions on Environment and Development, Vol.4, No.6, 2008, pp. 555-565.
- [10] L. Loures, Industrial Heritage: the past in the future of the city, WSEAS Transactions on Environment and Development, Vol.4, No.8, 2008, pp. 687-696.