# PLANNING OF ENVIRONMENTALLY SOUND FOREST ROAD ROUTE USING GIS & S-MCDM

PLANIRANJE OKOLIŠNO PRIHVATLJIVE TRASE ŠUMSKE CESTE POMOĆU GIS & S-MCDM

Erhan ÇALIŞKAN

# Summary

Forest roads are basic precondition for the sustainable management of forest resources. These roads entail a complex engineering effort because they can cause substantial environmental damage to forests and include a highcost construction. Therefore, the design of forest road routes should have taken into account in terms of environmental impacts. In order to do this, the Geographical Information System (GIS) with Spatial Multi Criteria Decision Making (S-MCDM) techniques is a useful tool for creating a model. One such S-MCDM is the Spatialintegrated Technique for Order Preference by Similarity to Ideal Solution (S-TOPSIS). In this study, S-TOPSIS was applied to integrate environmental impacts into the design of a forest road route. Using the current forest road route (CFOR) and the GIS-based S-TOPSIS method, an environmentally sound forest road route (ESFOR) was determined according to environmental criteria. Five environmental criteria (avalanche, river, soil, geology and slope) were used for analysis to compare with. The results obtained from the analyses, are compared to the current forest road route. The CFOR 15.385 km in length, while the ESFOR found by S-TOPSIS was 14.385 km. If the differences in length between two roads multiplied by the width of the road (1km X 5m), the result would be 0.5 ha. The results showed that this methodology can provide environmentally sound road network also help to design quickly and less costly. These results suggest that spatial multi criteria decision making method can be more accurate in terms of environmentally sensitive forest road designing in mountainous area.

**KEY WORDS**: Geographical Information System, Multi Criteria Decision Making, S-Topsis, forest road, environmentally sound

# INTRODUCTION

UVOD

Forest roads play an important role in forest management, transportation of wood raw material protection and afforestation activities in mountainous areas (Çalışkan 2013). A well planned, designed, constructed, and maintained system of forest roads is necessary to facilitate forest management and protection of natural resources. Recognizing that office-designed preliminary route locations can save forest managers time and money and with the advent of computers, researchers and forest management consultants have produced numerous software packages to assist in the strategic, operational and tactical aspects of forest road planning (Rogers 2005;Abdulgader 2013).

The road design and construction process is the most expensive and also most damaging activities in forestry, for example; slope failures and mass movement (Duncan 1987). Forest roads are globally recognized as a main source of sediment yield and pollution of off-site water (Arneaz 2004; Forsyth 2006; Fu 2010), in addition to direct loss of habitat

Assoc. prof. dr. Erhan Çalişkan Karadeniz Technical University, Faculty of Forestry, 61080, Trabzon-Turkey, email: caliskan@ktu.edu.tr

(Geneletti 2003), and indirect loss of habitat (by the fragmentation of an ecosystem into smaller and more isolated patches) (Chomitz 1996). Forest roads, especially inefficient road networks, generate abrupt edges and, finally, cause habitat and biodiversity losses (Hui 2003). To reduce these negative impacts, forest road managers need to look for ways of developing road networks and improving the environmental soundness and public acceptance of road construction activities (Heinimann 1996; Gümüş 2008; Hayati 2013, Hernández-Díaz et al 2015).

Conventional road planning methods based on topographic maps do not allow forest engineers to create enough number of road alternatives (Chung and Sessions 2001). If the alternatives are not evaluated in the process of choosing the optimum route, the engineers cannot guarantee that the chosen route is the best one which reduces the environmental effects around the route to a minimum. In their study, Rapaport and Snickars (1998) determined a road route which reduces the environmental effects to a minimum, has a lowcost and enables transportation in the shortest period of time by using GIS techniques. Lee and Stucky (1998) developed an algorithm for finding the lowest-cost road route depending on the topography factor and they tested it via field work. Sadek et al. (1999) carried out a study in which a GIS platform was developed which brings together the content necessary for the multi-criteria evaluation of route alternatives. Enache et al. (2013) was to develop a decision

support tool for evaluating different forest road options before technical design, using a participatory approach and multiple criteria analyses. Nowadays, there has been a rapid expansion of interest and research on GIS-based and Spatial MCDM methods. S-MCDM methods are interactive and flexible tools for the analysis of complexity among the alternatives which contain different environmental and socio-economic effects. Combining GIS and S-MCDM techniques provides convenience to the users in determining the various alternatives of criteria and objects having multiple and complex structures. This method provides integration of the information by comparing the alternatives with respect to selected criteria (Kesgin and Ersoy 2006; Anavberokhai 2008; Şener 2004; Malczewski 1999). Some researchers have been performing road network analyses using GIS-based road structure and multi-criteria decision making by considering factors such as wood volume, slope, soil condition, distance between existing forest roads, soil type, geology, hydrography, elevation and tree type in addition to environmental factors (Sadek et al.1999; Hosseini and Solaymani 2006; Jusoff 2008; Mohammadi Samani et al. 2010; Hayati et al. 2012; Norizah 2012; Çalışkan 2013; Pellegrini et al 2013; Tampekis 2015; Lashi et al 2016).

Forest roads entail a complex engineering effort because they can cause substantial environmental damage to forests and include a high-cost construction. Therefore, it is very important that the design of forest road routes take into

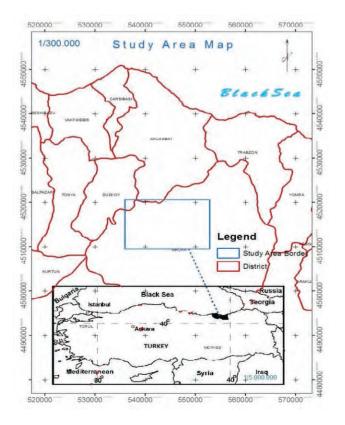
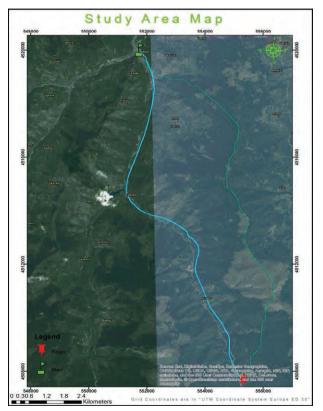


Figure 1. The location of the study area Slika 1. Lokacija područja istraživanja



585

account environmental sounds. In order to do this, the GIS used with S-MCDM techniques are a useful tool for creating a model. One such MCDM is the S-TOPSIS. In this study, S-TOPSIS was applied to integrate environmental sensitive into the design of a forest road route. Using the current forest road route and the GIS-based S-TOPSIS method, an environmentally sound forest road route was determined according to environmental criteria.

# **MATERIALS & METHODS**

MATERIJAL I METODE

#### Research area – Područje istraživanja

Trabzon Province is situated between longitude 39° 7' 30" and 40° 30' E and latitude 40° 30' to 41° 7' N in the middle of the east Black Sea region of Turkey (Figure 1). East Blacks Sea region and also Trabzon city is green-field and has great tree diversity due to rainy climate. There are many different stands at Trabzon and in case study area chosen. Determining an optimum route for a road in this area is a challenge. The location of the study area is shown in Figure. 1.

#### METHOD

### METODE

The research method in this article consisted of five steps. The first step, the forest road designing area was determi-

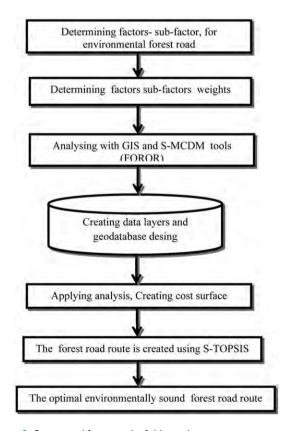


Figure 2. Conceptual framework of this study Slika 2. Konceptualni okvir istraživanja

ned (Figure 1). In the second step, the data required to design the forest road route, considering environmental criteria, was collected within the boundaries of the research area. In this step, existing data from satellite images, soil data, hydrology data, geology data, GPS data and standard 1/25,000-scale topographical maps were used and the data organized in a spatial database. In the third step, factors and sub-factors were determined, and weights of these factors and sub-factors were calculated. In the fourth step, the optimum environmental forest road route was determined based on S-TOPSIS and Cost distance-Cost path algorithms using the weights of the factors affecting the route. The final step was to compare the current forest road route and the optimum forest road route with the results of field studies and spatial data and to discuss the results.

A geographic database was created in ESRI ArcGIS10.3 software and projected to Universal Transverse Marketer (UTM) projection, zone 36N. Maps were rectified, digitized, projected and imported to the geographic database. A conversion to raster format was performed using a cell size of 30x30 m. The developed conceptual framework is presented in the Figure 2.

An accurate and updated geodatabase was created consisting geographic layers in environmental factors. Geographic layers were redesigned flowingly due to sub-factors including in factors. These layers in geodatabase are; rivers, elevation, soil type, geology, avalanche, and slope map of area. Common S-MCDM rules and formulae have been used for calculating factor and sub-factor weights with our special extension (FOROR). This extension named Forest Road Route (FOROR) is a comprehensive tool automating all the analysis. The functionality of the extension is gathering GIS and S-MCDM features within the same interface for finding forest road routes. GIS&S-MCDM extension for ArcMap 10.3. we used Microsoft Visual Studio and ArcGIS SDK (Software Developer Kit) for Python using ArcObject libraries. A pair-wise comparison and S-TOPSIS formulas have been implemented in the extension.

GIS analysis processes are interpolating heights and building TIN, ring-buffer for river, way etc. point or polyline data and then merging them with the study area border, interpolating some sample data (like population) with Kriging or IDW as geostatistical coherent interpolation techniques and reorganizing polygon data before applying raster to vector conversation. Finally, all the geospatial dataset prepared in vector format was clipped to the study area border and converted to raster format in equivalent pixel values for calculating the accumulated cost surface with S-TOPSIS formulas included in the extension. Cost distance-cost path algorithms were applied to accumulated surfaces and optimum environmental routes were found.

#### S-TOPSIS - S-TOPSIS

The TOPSIS (technique for order performance by similarity to idea solution) was first developed by Hwang & Yoon (1981). According to this technique, the best alternative would be the one that is nearest to the positiveideal solution and farthest from the negative ideal solution (Ertugrul et al 2007). The positive-ideal solution is a solution that maximizes the benefit criteria and minimizes the cost criteria, whereas the negative ideal solution maximizes the cost criteria and minimizes the benefit criteria (Wang et al 2006). In short, the positive-ideal solution is composed of all best values attainable from the criteria, whereas the negative ideal solution consists of all worst values attainable from the criteria (Wang, 2007). There have been lots of studies in the literature using TOPSIS for the solution of MCDM problems. (Chen, 2000; Chu, 2002; Chu and Lin, 2002; Lai et al., 1994; Olson 2004; Wang et al., 2005; Yang et al 2007; Dağdeviren et al 2009 and Yıldırım et al 2016). The TOPSIS method consists of the following steps (Shyur et al 2006): Variables at the equation sequence of TOPSIS calculation and these variables are defined below:

D = decision matrix

A1, ....., An = value corresponding to *jth* alternative F1, ....., Fn = value corresponding to *ith* criteria (factor) R(=[rij]) = normalized decision matrix

Vij = weighted normalized matrix

Wi = weight of any criteria (factor)

A+ = positive ideal solution

A- = negative ideal solution

Dj+ = separation measures to positive-ideal solution

Dj- = separation measures to negative-ideal solution

CCj+ = relative closeness to the ideal solution

**Step 1:** Establish a decision matrix for the ranking. The structure of the matrix can be expressed as follows:

$$D = \begin{bmatrix} F_{1} & F_{2} & \dots & F_{j} & \dots & F_{n} \\ A_{1} & f_{11} & f_{12} & \dots & f_{1j} & \dots & f_{1n} \\ A_{2} & f_{21} & f_{22} & \dots & f_{2j} & \dots & f_{2n} \\ \dots & \dots & \dots & \dots & \dots & \dots & \dots \\ A_{3} & f_{11} & f_{12} & \dots & f_{ij} & \dots & f_{in} \\ \dots & \dots & \dots & \dots & \dots & \dots & \dots \\ A_{J} & f_{J1} & f_{J2} & \dots & f_{Jj} & \dots & f_{Jn} \end{bmatrix}$$
(1)

where  $A_j$  denotes the alternatives j, j = 1, 2, ..., J;  $F_i$  represents the *i*th attribute or criterion, i = 1, 2, ..., n, related to the *i*th alternative; and  $f_{ij}$  is a crisp value indicating the performance rating of each alternative  $A_i$  with respect to each criterion  $F_j$ . **Step 2:** Calculate the normalized decision matrix  $R (= [r_{ij}])$ . The normalized value  $r_{ij}$  is calculated as

$$r_{ij} = \frac{f_{ij}}{\sqrt{\sum_{j=1}^{n} f_{ij}^2}}, j = 1, 2, \dots, J; I = 1, 2, \dots, n$$
(2)

**Step 3:** Calculate the weighted normalized decision matrix by multiplying the normalized decision matrix by its associated weights. The weighted normalized value  $v_{ij}$  is calculated as

$$V_{ij} = w_i \ge r_{ij}, \qquad j = 1, 2, J; I = 1, 2, ..., n$$
 (3)

where  $w_i$  represents the weight of the *i*th attribute or criterion.

**Step 4:** Determine the positive-ideal and negative-ideal solutions.

$$A^{+} = \{v_{1}^{+}, v_{2}^{+}, ..., v_{i}^{+} = \{(\max v_{ij} | i \in I'), (\min v_{ij} | i \in I'') \}$$
(4)

$$A^{-} = \{v_{1}^{-}, v_{2}^{-}, ..., v_{i}^{-} = \{(\min v_{ij} | i \in I^{\prime}), (\max v_{ij} | i \in I^{\prime\prime})\}$$
(5)

where *I*' is associated with the positive criteria, and *I*" is associated with the negative criteria.

**Step 5:** Calculate the separation measures, using the n-dimensional Euclidean distance. The separation of each alternative from the positive-ideal solution  $\left[\left(D\right]_{i}^{+}\right)$  is given as

$$D_j^+ \sqrt{\sum_{i=1}^n (v_{ij} - v_i^+)^2}$$
,  $j = 1, 2, ..., J$  (6)

Similarly, the separation of each alternative from the negative-ideal solution  $\left[ (D_{ij}) \right]_{ij}$  is as follows:

$$D_j^- \sqrt{\sum_{i=1}^n (v_{ij} - v_i^-)^2}$$
,  $j = 1, 2, ..., J$  (7)

**Step 6:** Calculate the relative closeness to the ideal solution and rank the performance order. The relative closeness of the alternative  $A_i$  can be expressed as

$$CC_{j}^{+} = \frac{D_{j}^{-}}{D_{j}^{+} + D_{j}^{-}}, \quad j = 1, 2, \dots, J$$
 (8)

Since  $D_j^- \ge 0$  and  $D_j^+ \ge 0$ , then clearly  $CC_j^+ \in [0,1]$ , The larger the index value, the better the performance of the alternatives.

As can be seen above, S-TOPSIS is an efficient method in the model of Multicriteria Decision Support Systems. The factor and sub-factor weights were calculated using S-TOPSIS.

# **RESULTS AND DISCUSSION**

**REZULTATI I RASPRAVA** 

GIS-based S-MCDM was employed as a new approach to produce the forest road route. S-TOPSIS is widely used to solve S-MCDM problems and is proposed by Hwang and Yoon 1981.At this stage, subsequent to determining the weights of the criteria and indices using spatial analysis, the final weight of the routes was calculated using the S-TOP-SIS method. GIS based S-MCDM analyses were applied on geodatabase using our case-sensitive extension (FOROR).

The optimal route was created using S-TOPSIS with GISbased FOROR. ArcGIS 10.3 software was used and an interface was able to identify routes through raster data models for the cost distance-cost path algorithms designed on this software using S-TOPSIS. In this process, all data layers were formed using raster-based standard pixel sizes. The pixel sizes were determined, depending on the scale of the used spatial data, as 30X30 m in order to avoid loss of data. In this study we have determined the weights with a comprehensive survey to academicians, private sector and forest engineering staffs working at similar route determination areas. S-TOPSIS methodology must be started at the second step (the steps of the TOPSIS are given in Section). Thus, weighted normalized decision matrix can be prepared. A pair-wise comparison and normalized weight table are given in Table 1. The weight values shown in Table 1 were multiplied with the data layers and the resulting values were designated as the cost to each layer pixel. At figure 3, some of these geographic layers are shown.

# Table 1. Factors, sub factor weights Tablica 1. Čimbenici, podčimbenici, težina

Criteria Kriteriji	(Factor) PASSING (Čimbenik) PROLAZ	(Sub Factor) Weight (Podčimbenik) Težina		
Avalanche <i>Lavina</i>	Pass	9		
Rivers	100m	9		
Rijeka	150m	7		
*Soil	4	5		
Tlo	6	3		
	7	2		
Geology	Kru 1-2-3	1		
Geologija	Gama 2-3	7		
	Jlh-Jkr	5		
	Alv	4		
Slope(%)	0–5	1		
Nagib	5,01–10	3		
	10,01–20	5		
	20,01–30	7		
	30,01–40	9		
	40,01–90	9		

\*Soil type is shown with numbers from 1 to 9. 1 is the best quality soil for agriculture or other usages, other side 9 is poor quality soil

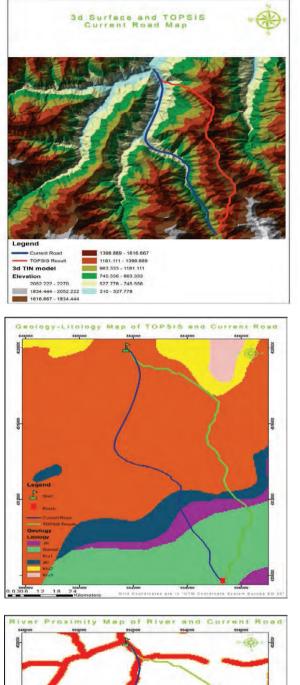
Table 2. Comparison of routes in terms of environmental criteria
Tablica 2. Usporedba trasa u smislu ekoloških kriterija

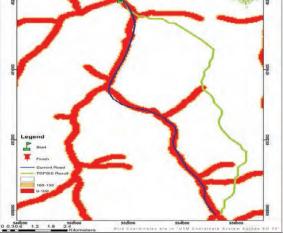
· ·	-	
	CFOR	ESFOR
Length (m)	15385 m	14385 m
Dužina	10000 111	14303 11
Avalanche Risk	1 Risk	No Risk
Lavina	I NISK	INO HISK
River Proximity		
Rijeka		
100 m	11636	1883
100–150 m	1382	435
Soil Quality		
Tlo		
4. th Quality	370 m	198 m
6. th Quality	_	4368 m
7. th Quality	14014 m	10768 m
Geology-Litology		
Geologija		
Gama	3185 m	4411 m
Jlh	1015 m	551 m
Jkr	1053 m	487 m
Kru 1-2	9130 m	9884 m
Slope (%)		
Nagib		
0–5	460 m	637 m
5–10	503 m	959 m
10–20	2103 m	1608 m
20–30	3000 m	4422 m
30–40	4768 m	4210 m
40–90	910 m	3597 m

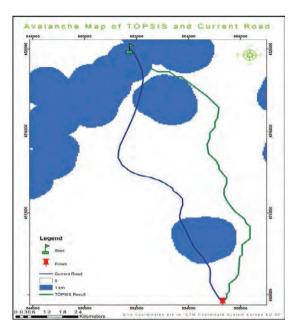
In accordance with these criteria, an Environmentally Sound Forest Road Route (ESFOR) was determined with S-TOPSIS and its advantages as compared to the current forest road route (CFOR) are shown in Table 2.

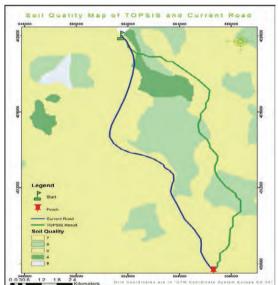
ESFOR is more effective than conventional methods and can be easily seen at Table 2. ESFOR is advantageous to CFOR when the five criteria considered separately. CFOR and ESFOR routes were also compared with field studies. Advantageous and disadvantageous aspects of the two routes are clearly seen in the visiting area. There was great consistency between analysis results and field observations. However, the important advantage of this ESFOR is that it is much shorter than the other CFOR and thus has a lower cost. This can be a very important advantage, as road construction is very costly. A cost surface map created (cost) values assigned as resistance in order to determine the environmentally sound of the forest road route in each pixel (Figure 4).


Forest road route with the lowest total construction costs is not always the best solution from an environmental point of view (Liu and Sessions 1993; Dean 1997; Chung and Sessions 2001; Aruga 2005; Akay 2006; Hayati et al. 2013). One of the main factors in forest road route was considering the costs of road construction and maintenance during











**Figure 3. Maps of some geographic layers in Geodabase (3d surface, avalanche, geology, soil, river, slope)** Slika 3. Mapa nekih geografskih slojeva u Geodatabase(dem površina, Lavina, Geologija,Tlo, Rijeka,Nagib)

588

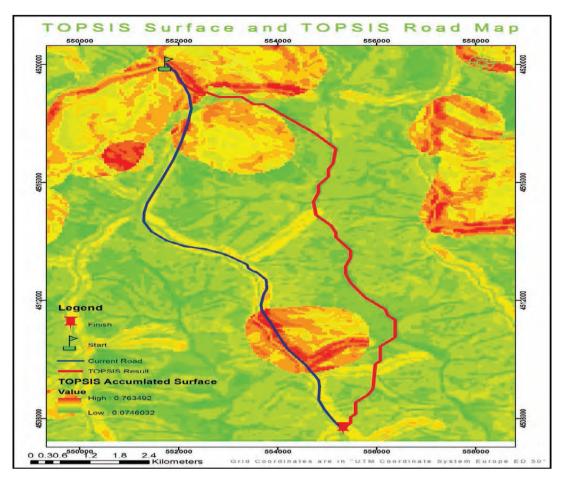


Figure 4. S-TOPSIS cost surface, S-TOPSIS route and current forest road route Slika 4. Površina troškova S-TOPSIS, S-TOPSIS trasa i sadašnja trasa šumske ceste

the initial route location in the field. In this context, S-MCDM methods and GIS-based forest road route determination applications are very important. S-MCDM integrated with GIS is one of the Multi Criteria Decision Methods. Spatial Technique for Order Preference by Similarity to Ideal Solution (S-TOPSIS), spatial analytic hierarchy process (S-AHP), spatial promethee (S-PROMETHEE), and spatial simple additive weighting (S-SAW) are the most commonly used of these methods. In this study, S-TOPSIS was used. In previous scientific studies, S-AHP work has been widely used and the advantages of this method have been clearly studied (Majnounian et al., 2007;Abdi at al.,2009;Naghi et al., 2012;Hayati et al., 2012; Hayati et al., 2013; Çalışkan, 2013; Pellegrini et al 2013; Lashi et al 2016). In future studies, results can be proven by using other spatial S-MCDM methods. Enache et al. (2013) which used the weighted preferences of the evaluation sub-criteria reported in this study to calculate the total utility scores of four forest road scenarios using MAUT.

The GIS has many effective tools which enable the use of analytic functions. The GIS has the capability to combine thematic data layers to create a cost surface from which the optimal forest road route is calculated. The S-MCDM method integrates GIS technologies with complex decisionmaking in a way that provides a successful outcome (Yıldırım et al 2016b). This study demonstrated the increased effectiveness of integrating GIS technologies with S-TOPSIS, especially in forest road route.

# CONCLUSION ZAKLJUČCI

In this study, S-TOPSIS was applied to integrate environmentally sound into the design of a forest road route. Using the current forest road route and the GIS-based S-TOPSIS method, an environmentally sound forest road route was determined considering environmental criteria's. The environmental factors which affect the forest road route and necessary geographic data layers were determined accordingly and were then classified according to the standards. Analyses were performed using this method for the design of forest road routes. The S-TOPSIS method was effectively used in applications of cost distance-cost path algorithms based on GIS. This study has provided very positive results in the determination of forest road routes with the advantage of the algorithm used in the calculation cost 590

surface. The current forest road route (CFOR) is 15.385 km in length, while the ESFOR found with S-TOPSIS was 14.385 km. It was proven that environmental damage due to road construction could be prevented on about 0.5 ha.

These results suggest that GIS and spatial multicriteria decision method can be more accurately to design forest road route in mountainous area. The results showed that this methodology can be more helpful and road network can be designed more quickly and less costly.

# REFERENCES

#### LITERATURA

- Abdi, E.; Majnounian, B.; Darvishsefat, A.; Mashayekhi, Z. and Sessions J. 2009: A GIS-MCE based model for forest road planning, *Journal of Forest Science*, 55 (4), 171-176.
- Abdulgader, A. A. 2013: Planning and Road Design of Oak Forest in Bagera village-Duhok Governorate, MSc thesis, Iraq, University of Duhok.
- Akay, A.E. & J. Sessions. 2005: Applying The Decision Support System, TRACER, to Forest Road Design, *Western Journal of Applied Forestry*, 20 (3):184-191
- Anavberokhai, I.O. 2008: Introducing GIS and Multi- Criteria analysis in road path planning process in Nigeria. MsC Thesis, University of Gavle, Department of Technology and Built Environment, Nigeria, 36.
- Arnaez, J.; Larrea, V. and Ortigosa, L. 2004: Surface runoff and soil erosion on unpaved forest roads from rainfall simulation tests in northeastern Spain, *Catena*, 57, 1–14.
- Aruga, K. 2005: Tabu search optimization of horizontal ve vertical alignments of forest roads. *Journal of Forestry Research*, 10, 275–284.
- Chen, C. T. 2000: Extensions of the TOPSIS for group decisionmaking under fuzzy environment. *Fuzzy Sets and Systems*, 114, 1–9.
- Chu, T. C. 2002: Selecting plant location via a fuzzy TOPSIS approach. International Journal of Advanced Manufacturing Technology, 20, 859–864.
- Chu, T. C., Lin, Y. C. 2002: Improved extensions of the TOPSIS for group decisionmaking under fuzzy environment. *Journal of Information and Optimization Sciences*, 23, 273–286.
- Chung, W., & Sessions, J. 2001: Designing a forest road network using heuristic optimization techniques. *Council Engineering* (*COFE*) Conference Proceedings: "Appala- chian Hardwoods: Managing Change" Snowshoe, July15-18.
- Chomitz, K. M., & Gray, D. A. 1996: Roads, land use, and deforestation: a spatial model applied to Belize. *World Bank Economic Reveiw*, 10, 487–512
- Çalışkan, E. 2013: Planning of forest road network and analysisin mountainous area. *Life Sci Journal*, 10(2), 2456–2465.
- Dağdeviren, M., Yavuz, S., and Kılınç, N.2008: Weapon selection using the AHP and TOPSIS methods under fuzzy environment, *Expert Systems with Applications*, 36, 8143–8151.
- Dean, D. 1997: Finding optimal routes for networks of harvest site access roads using GIS-based techniques. *Canadian Journal of Forest Research*, *27*, 11–22.
- Duncan, S. H., Ward, J.W., & Anderson, R. J. 1987: A method for assessing landslide potential as an aid in forest road placement. *Northwest Science*, 61(3), 152–159.

- Enache, A., Kühmaier, M., Stampfer, K., and Ciobanu V. 2013: An Integrative Decision Support ToolforAssessing Forest Road Options in a Mountainous Region in Romania. *Croatian Journal*
- of Forest Engineering, Vol. 34, no 1, 43-60.
- Ertugrul, I., & Karakasoglu, N. 2007: Performance evaluation of Turkish cement firms with fuzzy analytic hierarchy process and TOPSIS methods. *Expert Systems with Applications*, 36(1), 702–715.
- Forsyth, A.R.; Bubb, K.A. and Cox, M.E. 2006: Runoff, sediment loss and water quality from forest roads in a southeast Queensland coastal plain Pinus plantation. *Forest Ecology and Management.* 221 (1–3), 194–206.
- Fu, B.;Newham, L.T.H. and Ramos-Scharron, C.E. 2010: A review of surface erosion and sediment delivery models for unsealed roads. *Environmental Modelling & Software*. 25, 1–14.
- Geneletti, D. 2003: Biodiversity impact assessment of roads: an approach based on ecosystem rarity. *Environmental Impact Assessment Review*, 23, 343–365
- Gumus, S.; Acar, H.H and Toksoy, D. 2008: Functional forest road network planning by consideration of environmental impact assessment for wood harvesting. *Environ Monit Assess*. pp., 142, 109–116.
- Hayati, E., Majnounian, B., Abdi, E., Sessions, J., & Makhdoum, M. 2012: An expert-based approach to forest road network planning by combining Delphi and spatial multi-criteria evaluation. *Environmental Monitoring and Assessment*, Springer Publications, 185(2), 1767–1776.
- Hayati, E; Abdi, E;Majnounian, B and Makhdom, M. 2013: Application of Sensitivity Analysis in Foret Road Networks Planning and Assessment. *J.Agr.Sci. Techn*,15,1-12.
- Heinimann, H.R. 1996: Opening-up planning taking into account environmental and social integrty. The Seminar on Environmentally Sound Forest Roads and Wood Transport, Romania, Proceedings, 62–69.
- Hernández-Díaz, C., Soto-Cervantes, J., Corral-Rivas, J., Montiel-Antuna, E., Alvarado, R., Goche-Télles, R. 2015: Impacts of Forest Roads on Soil in a Timber Harvesting Area in Northwestern Mexico (a Case Study), *Croatian Journal of Forest Engineering*, vol. 36, no 2, 26-35.
- Hosseini, S. A., & Solaymani, K. 2006: Investigation of ef-fective factors for path tracing using GIS in Kheyroud forest (Iran-Mazadaran province). *Pakistan Journal of Biological Sciences*, 9(11), 2055–2061
- Hui, C.; Shuang-cheng, L. and Yi-li, Z. 2003: Impact of road construction on vegetation alongside Qinghal-Xizang highway and railway. *Chinese Geographical Science*. 13 (4), 340-346.
- Hwang, C. L., and Yoon, U. 1981: Multiple attribute decision making-methods and applications. Berlin, Heidelberg: Springer.
- Jusoff, K. 2008: Construction of new forest roads in Malaysia using a GIS-based decision support system. *Computer ve Information Science*, *1*(3), 48–59.
- Kesgin, B. & Ersoy, E., 2006: Peyzaj Planlamada Coğrafi Bilgi Sistemi Aracı Olarak Konumsal Karar Destekleme Sisteminin Uygulanması(Aplication GIS and Spatial Multicriteria decision), *IV. Coğrafi Bilgi SistemleriGünleri*, Fatih Üniversitesi, İstanbul.
- Lai, Y. J., Liu, T. Y., Hwang, C. L. 1994: TOPSIS for MODM. *European Journal of Operational Research*, 76, 486–500.
- Laschi, A., Neri, F., Brachetti Montorselli, N., Marchi, E., 2016: A Methodological Approach Exploiting Modern Techniques for

- Lee, J. & Stucky, D., 1998: On Applying Viewshed Analysis for Determining Least-CostPaths on Dijital Elevation Models, *International Journal Geographical InformationScience*, 12, 8, 891-905.
- Liu, K., & Sessions, J. 1993: Preliminary planning of roads using digital terrain models. *Journal of Forest Engineering*, 4, 27–32.
- Lourenzutti, R. and Krohling, R. A. 2014: The Hellinger distance in Multicriteria Decision Making: An illustration to the TOPSIS and TODIM methods. Expert Systems with Applications, 41, 4414–4421.
- Malczewski, J. 1999: GIS and multicriteria decision analysis. New York: John Wiley and Sons.
- Majnounian B, Abdi E and Darvishsefat A. 2007: Planning and technical evaluating of forest road Networks from accessibility point of view using GIS (Case study: Namkhane district, Kheyroud forest). *Iranian J. Nat. Res.*, 60, 907-919.
- Mohammadi Samani, K., Hosseiny, S. A., Lotfalian, M., & Najafi, A. 2010: Planning road network in mountain forests using GIS ve analytic hierarchical process (AHP). *Caspian Journal* of Environmental Sciences, 8(2), 151–162.
- Naghdi, R; Soleiman M; Babapour, R and Majid A. 2012: Designing of forest road network based on technical and economical considerations using GIS-AHP. *International Journal of Applied and Natural Sciences*, 1(2),39-44.
- Norizah K., Samani M., 2012: Developing Priorities and Ranking for Suitable Forest Road Allocation using Analytic Hierarchy Process (AHP) in Peninsular Malaysia. Sains Malaysiana 41(10)(2012): 1177–1185.
- Olson, D. L. 2004: Comparison of weights in TOPSIS models. Mathematical and Computer Modelling, 40(7–8), 721–727.
- Rapaport, E., Snickars, F. 1998: GIS-based road location in Sweden: a case study to minimize environmental damage, building costs and travel time, in Geographical Information and Planning,
- Pellegrini, M., Grigolato, S., and Cavalli, R. 2013: Spatial Multi-Criteria Decision Process to Define Maintenance Priorities of Forest Road Network: an Application in the Italian Alpine Region *Croatian Journal of Forest Engineering*, Vol. 34 no 1, 31-42.

- Rogers W., L.2005: Automating Contour-Based Route Projection for Preliminary Forest Road Designs using GIS, MSc Thesis, University of Washington pp.87, Washington.
- Sadek, S., Berdan, M., & Kaysi, I. 1999: GIS platform multi- criteria evaluation of route alignments. *Journal of Trans- portation Engineering*, 125(2), 144–151.
- Shyur, H. J., Shih, H. S. 2006: A hybrid MCDM model for strategic vendor selection. *Mathematical and Computer Modelling*, 44, 749–761.
- Şener, B., 2004: Landfill Site Selection By Using Geographic Information Systems, MScThesis, Middle East Technical University, The Graduate School Of Natural AndApplied Sciences, Ankara.
- Tampekis, S., Samara, F., Sakellarıou, S., Sfougaris, A. Christopoulou, O.2015: Mapping The Environmental Impacts Intensity That Is Caused From The Forest Roads Network Planning Based on Spatial Multi Criteria Evaluation, *19th International Academic Conference*, Isbn 978-80-87927-15-1, September 16.
- Wang, J., Liu, S. Y., Zhang, J. 2005: An extension of TOPSIS for fuzzy MCDM based on vague set theory. *Journal of Systems Science and Systems Engineering*, 14, 73–84.
- Wang, Y. M., and Elhag, T. M. S. 2006: Fuzzy TOPSIS method based on alpha level sets with an application to bridge risk assessment. *Expert Systems with Applications*, 31, 309–319.
- Wang, T. C., and Chang, T. H. 2007: Application of TOPSIS in evaluating initial training aircraft under a fuzzy environment. *Expert Systems with Applications*, 33, 870–880.
- Yıldırım,V., Yomralıoglu, T., Nisancı, R Colak, E., Bediroglu Ş., Memisoglu., T.2016: An Integrated Spatial Method for Minimizing Environmental Damage of Transmission Pipelines, *Pol. J. Environ. Stud.* Vol. 25, No. 6, 2653-2563.
- Yıldırım, V., Yomralıoglu, T., Nisancı, R Colak, E., Bediroglu Ş., Saralioğlu., E.2016b: A spatial multicriteria decision-making method for natural gas transmission pipeline routing, *Structure* and Infrastructure Engineering, http://dx.doi.org/10.1080/1573 2479.2016.1173071.
- Yang, T., & Hung, C.-C. 2007: Multiple-attribute decision making methods for plant layout design problem, *Robotics and Computer-Integrated Manufacturing*, 23(1), 126–137.

# Sažetak

Šumske ceste su osnovni preduvjet za održivo upravljanje šumskim resursima. Te ceste uključuju složene inženjerske napore, jer mogu izazvati znatnu ekološku štetu šumama i uključuju vrlo skupu izgradnju. Stoga pri izrada trasa šumskih cesta, treba uzeti u obzir i utjecaj na okoliš. Da bi se to i napravilo, geografski informacijski sustav (GIS) s tehnikama prostornog višekriterijskog donošenja odluka (S-MCDM) koristan je alat za izradu modela. Jedan takav S-MCDM je prostorno-integrirana tehnika preferiranja sličnosti do idealnog rješenja (S-TOPSIS). U ovoj studiji S-TOPSIS primijenjen je za integriranje ekoloških učinaka u izradu trase šumske ceste. Korištenjem sadašnje trase šumske ceste (CFOR) te S-TOPSIS metode na temelju GIS-a, utvrđena je ekoloških kriterija (lavina, rijeka, tlo, geologija, nagib). Rezultati dobiveni iz analiza uspoređeni su sa sadašnjom trasom šumske ceste. Dužina CFOR-a je 15.385 km dok je ESFOR utvrđen S-TOPSIS-om bio 14.385 km. Da se razlike u dužini između dviju cesta pomnože sa širinom ceste (1 km x 5 m) rezultat bi bio 0,5 ha.

Rezultati su pokazali da ova metodologija može pružiti ekološki osjetljivu mrežu cesta, te može pomoći u bržoj izradi i biti jeftinija. Ovi rezultati sugeriraju da metoda prostorne procjene višestrukim kriterijima može biti točnija u smislu izrade ekološki osjetljivih šumskih cesta u planinskim područjima.

KLJUČNE RIJEČI: Geografski informacijski sustav, višekriterijsko donošenje odluka, TOPSIS, šumska cesta, ekološki osjetljivo