

Do We Care about Built Cultural Heritage? The Empirical Evidence Based on the Veneto House Market

Paolo Rosato, Lucia Rotaris, Margaretha Breil and Valentina Zanatta NOTA DI LAVORO 64.2008

JULY 2008

SIEV – Sustainability Indicators and Environmental Valuation

Paolo Rosato, Fondazione Eni Enrico Mattei and Dipartimento di Ingegneria Civile ed Ambientale,
Università di Trieste
Lucia Rotaris, Fondazione Eni Enrico Mattei and Dipartimento di Scienze Economiche e
Statistiche, Università di Trieste
Margaretha Breil and Valentina Zanatta, Fondazione Eni Enrico Mattei

This paper can be downloaded without charge at:

The Fondazione Eni Enrico Mattei Note di Lavoro Series Index: http://www.feem.it/Feem/Pub/Publications/WPapers/default.htm

Social Science Research Network Electronic Paper Collection: http://ssrn.com/abstract=1259786

The opinions expressed in this paper do not necessarily reflect the position of Fondazione Eni Enrico Mattei

Corso Magenta, 63, 20123 Milano (I), web site: www.feem.it, e-mail: working.papers@feem.it

Do We Care about Built Cultural Heritage? The Empirical Evidence Based on the Veneto House Market

Summary

Italian historical buildings require urgent and costly maintenance and restoration works, but neither the local, nor the national public administrators can afford these expenditures. Nevertheless the built cultural heritage represent a unique resource of the territory, as it embodies the local social, historical, and cultural values, generates positive externalities (Musgrave, 1959), and stimulates economic activities mainly related to tourism. Is it possible to quantify how much we care about historical buildings and to measure this value in monetary terms? The aim of this paper is to answer to this question via the hedonimetric approach. Specifically, we try to verify if the proximity to historical villas, districts, palaces, squares, fortresses, religious buildings and archeological site systematically influence the house market equilibrium price in the Veneto region (Italy). The paper is organized as follows: in section two a brief review of the literature is reported, in section three the database used for the hedonimetric estimates is described, in section four the econometric models and the results we had obtained are illustrated, and in section five some final comments are drawn.

Keywords: Cultural Heritage Externalities, Hedonic Housing Price Method

JEL Classification: Z1, D62, Q51

Address for correspondence:

Paolo Rosato Fondazione Eni Enrico Mattei Campo S. Maria Formosa 5252 30122 Venezia Italy E-mail: paolo.rosato@feem.it

XXIX CONFERENZA ITALIANA DI SCIENZE REGIONALI

DO WE CARE ABOUT BUILT CULTURAL HERITAGE? THE EMPIRICAL EVIDENCE BASED ON THE VENETO HOUSE MARKET.

Paolo ROSATO¹, Lucia ROTARIS², Margaretha BREIL³ e Valentina ZANATTA³

- 1 Fondazione Eni Enrico Mattei, Campo Santa Maria Formosa, Venezia, e Dipartimento di Ingegneria Civile ed Ambientale, Università di Trieste, Piazzale Europa 1, Trieste
- 2 Fondazione Eni Enrico Mattei, Campo Santa Maria Formosa, Venezia, e Dipartimento di Scienze Economiche e Statistiche, Università di Trieste, Piazzale Europa 1, Trieste
- 3 Fondazione Eni Enrico Mattei, Campo Santa Maria Formosa, Venezia

SOMMARIO

Il patrimonio storico-architettonico italiano richiede continui e costosi interventi per la sua conservazione, ma, contrariamente a quanto si constata in altri paesi, ad esempio gli Stati Uniti, la spesa pubblica destinata a questo scopo è relativamente modesta. Se, ed entro quali limiti, il costo della conservazione debba essere a carico dello stato dipende dal valore che la collettività attribuisce alle esternalità positive generate da tale patrimonio. L'obiettivo di questa ricerca è stato di stimare l'effetto che l'esistenza di edifici di particolare pregio storico-architettonico esercita sul valore immobiliare circostante. A tale scopo è stato condotto uno studio sull'insieme di ville storiche, abitazioni tipiche, borghi, siti archeologici, palazzi civici, piazze, rocche ed edifici religiosi che costituiscono il patrimonio storico-architettonico della regione Veneto. La ricerca è stata condotta utilizzando il metodo dei prezzi edonici ed i valori immobiliari pubblicati dall'osservatorio immobiliare dell'agenzia delle entrate. I risultati ottenuti hanno permesso di evidenziare da un lato che la presenza di borghi, ville storiche e siti archeologici influenza positivamente i valori immobiliari censiti e dall'altro che tale influenza è maggiore quando alla presenza di questi manufatti si associa una maggiore concentrazione di attività di tipo terziario e turistico.

1 LITERATURE REVIEW

According to Throsby (2001) the value of built cultural heritage is made of several components beside the economic one which belong to aesthetical, spiritual, social, historical, and symbolical dimension. They are deeply connected to the environment and the landscape where the building is located, and are extremely difficult to be measured as the market of this kind of buildings, if and when it exists, is not characterized by perfect competition and perfect information.

Recently the economic literature (Sirchia, 2000) has underlined the similarities existing between cultural heritage and environment management issues in terms of diversity conservation, resilience, stock maintenance, and intergeneration equity. Indeed, similarly to the environmental economics principles (Pearce and Turner, 1991), the total economic value (TEV) of built cultural heritage can be imagined as made of four elements: its direct use value, its indirect use value (positive externalities), its option value, and its non-use value.

Different methodologies have been used in order to estimate these value components: some are based on revealed preferences (travel cost, and hedonic price), while others are based on stated preferences (contingent valuation, and conjoint analysis) (Navrud and Ready, 2002). The first ones are based on real choices made in markets which are indirectly affected by the presence of historical buildings, that is the tourism sector and the house market, while the second ones are based on hypothetical choices that are related to the existence or the maintenance level of historical buildings and that are collected via surveys involving samples of the population. The methodologies more frequently applied are contingent valuation and travel costs, and they are generally used to estimate the TEV of a specific site, monument or building. As for the hedonic price technique, the constrains of the hypotheses1 on which this methodology is based has limited its application. Probably its most relevant limit is that it truly captures the value of the cultural good if the benefit falls only, or mainly, on people living in that specific site. Indeed, according to Navrud and Ready (2002) the hedonic price estimates explain only a part of the total value of a cultural good, although the bias decreases as the cultural good prestige has local, rather than national or global, nature. Nevertheless there are several studies using this technique which is by now reliable and deep-rooted. The results reported in the literature demonstrates that the "listed" building condition can influence the house market price from a minimum of - 23% (Asabere et at., 1994) to a

¹ Each investor perfectly knows the price and the features of all the available buildings in the market, has not spatial constrains, faces the same transaction costs as the other investors, and operates in a perfectly competitive market.

² building or other structure officially designated as being of special architectural, historical or cultural significance.

maximum of +18% (Coulson *et al.*, 2001); the localization in a listed district can make the price range from +5% to +84% accordingly to the city where the house market is referred to (Leichenko *et al.*, 2001); while the architectural style of the house account for a price variation that goes from -40% to +36% depending on the type of style considered (Moorhouse and Smith, 1984).

Operatively the hedonic price method is characterized by two phases: (i) the definition of the hedonic price function, where the price of the houses sampled for the study is the dependent variable, and the characteristics of the house, of the neighbourhood, and of the city where it is located are the independent variables, and (ii) the estimation of the parameters included in the function, so that each parameter measures the impact of each characteristic on the house price variable.

2 DATA BASE AND DESCRIPTIVE STATISTICS

The data base used for this study covers the house market of the Veneto region (north-eastern part of Italy). This is one of the most populous areas of Italy, with about 4,5 millions inhabitants and a surface of 18.379 km2. In the region there are 581 municipalities and 7 counties, Belluno is the less populated one, all the others, except for Rovigo, have a population of about 800.000 inhabitants.

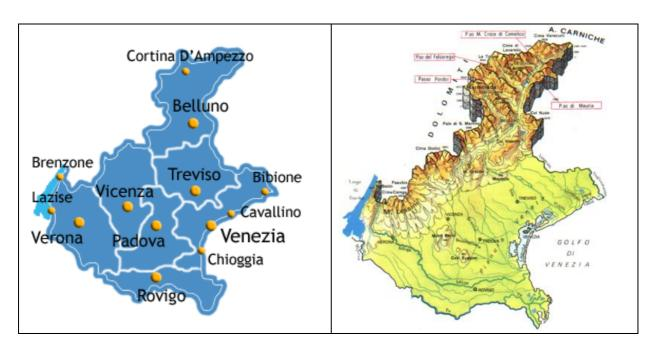


Figure 1 Veneto counties and geographical characteristics

The market prices are those published by the Italian Economy Ministry in the website of the Agenzia del Territorio3, which is the agency managing real estate tax in Italy. Specifically they refer to the maximum and the minimum price (expressed in €per m2) registered in 2001 for a house with standard characteristics localized in the central and in the peripheral area of each municipality in Veneto. Figure 2 represents the spatial distribution of the central maximum values.

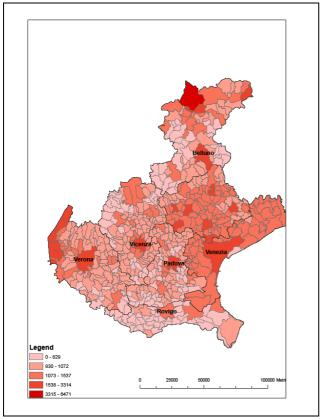


Figure. 2 Central maximum values (€per m2)

The costal areas (both by the sea and by the Garda lake), the north-eastern part of the region (that is the northern part of the Belluno county), and the area surrounding Asiago, which are typical tourism destinations, present the highest values, while the Polesine, which is the southern part of the Veneto region characterized by agricultural and low value added activities, and the mountain areas not involved in tourism activities have the lowest values.

Three accessibility indicators had been calculated for each municipality, assigning the value 1 if the council has a railway station (*railway accessibility*), is located near the motorway (*motorway accessibility*), or in the vicinity of the regional road network (*regional road accessibility*), and the value 0 otherwise. The accessibility level is uniform and quite high all over the region.

.

³ http://agenziaterritorio.it

To describe the environmental quality of each municipality the surface (in per cent terms) characterized by *urban infrastructures*, *woods*, *mountains*, *meadows or pastures*, *arable land*, *orchards or vineyards*, *rivers*, *lakes or coast*, as reported in the Corine 2001 data base⁴, had been collected (fig. 3). Moreover two indexes had been calculated: one representing the ratio of the area with meadows or pastures and the area with woods, named *landscape index*, and one representing the landscape variety that is:

Landscape variety index = - Σ_k ((% area with use k) * ln (% area with use k))

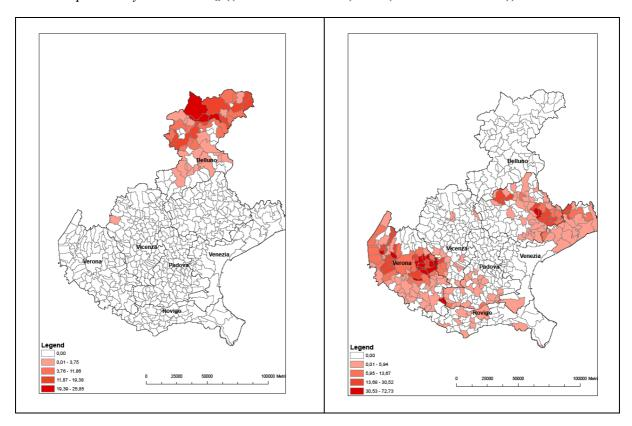


Figure 3 Percentage of municipality area with mountains (a) and with orchards or vineyards (b).

For each municipality two indexes related to the local productive structure had been developed, one, named *tourism activity index*, specified as the ratio of hotels or restaurants and the number of residents (fig. 4), and the other, the *service activity index*, specified as the ratio of the remaining enterprises working in the service sector and the number of residents⁵.

⁵ for the original data refer to www.istat.it, 14° Censimento della Popolazione Italiana.

⁴ http://dataservice.eea.europa.eu/dataservice/

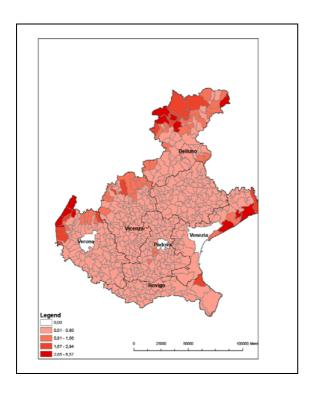


Figure 4 Tourist activity index

In order to describe the characteristics of the buildings localized in each municipality 5 indexes have been specified⁶: the percentage of houses localized in urban or built-up areas, named central building index; the percentage of houses built before 1919, named age building index (fig. 5/a); the percentage of houses with no dwellers, named building underutilization index; m² per dweller, building density index (fig. 5/b); number of dwellers per km², population density. The oldest buildings are located in the mountain areas, except for the Asiago district where most of the houses had been destroyed during the World War I, in the Chioggia municipality, in the southern part of the Verona province and in the Polesine area which are characterized by traditional rural activities that have preserved the typical building architecture. The costal and central area of the region, instead, are characterized by recent urbanization phenomenon, partly because of land reclamation activities which had modified the landscape, and partly because of the industrial development that took place during the '60s-'70s. As for the building density, the lower values refer to the central zone of the region, on the other side, the agricultural activities carried out in the southern part of the region typically require bigger houses (comprehensive of their annexes), and the recent urbanization and economic development of the province of Treviso had improved the quality of life guarantying more m² per resident.

_

⁶ for the original data refer to www.istat.it, 14° Censimento della Popolazione Italiana.

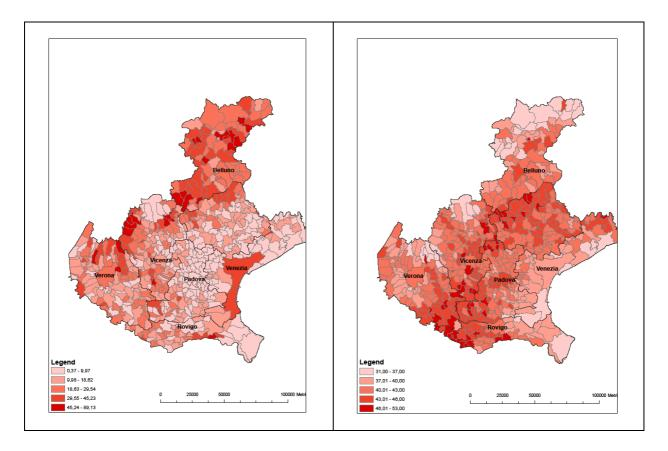


Figure 5 Age building index (a) and Building density index (b)

We described the population living in the Veneto region using the following information: number of residents in 2001; residents variation between 1991 and 2001; percentage of families with children; employment rate; percentage of residents graduated at the high school; percentage of self-employed. The areas surrounding the county municipalities and the costal areas are the most populated ones (fig. 6/a). The central zone of the region is characterized by the highest employment rate as in these areas there is a diffused economic development based on small firms working in the manufacturing sector, conversely the mountain areas are the ones characterized by the lowest employment rates as the economy is far less developed and essentially based on seasonal tourism (fig. 6/b).

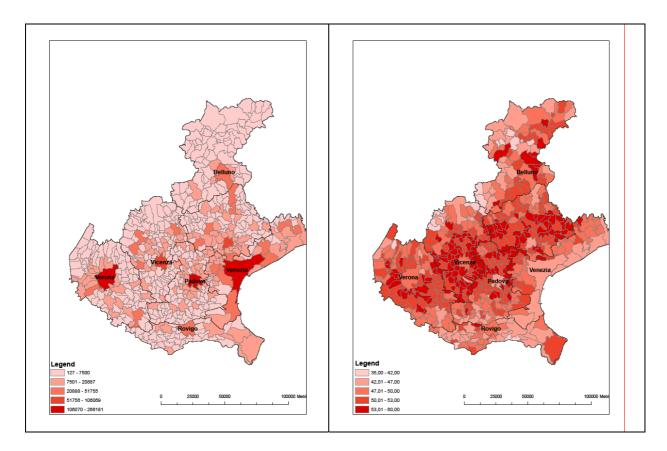


Figure 6 Residents in 2001 (a) and Employment rate (b)

Finally on the bases of the information reported in the *Guida del Touring Club Italiano* - *Veneto*, the characteristics of the built cultural heritage localized in each municipality had been collected, that is the number of *historical villas* (fig. 7/a), *traditional buildings*, *palaces*, *historical districts* (fig. 7/b), *squares*, *fortresses*, *religious buildings* and *archeological sites*. In particular we counted 429 villas all over the Veneto region, they are localized especially along the Riviera del Brenta (between Venice and Padua), the Terraglio area (between Venice and Treviso), and in the Verona and Vicenza counties, and 52 historical districts. The *length of the municipality description* and of the *district description* (if any) had been included in the database too.

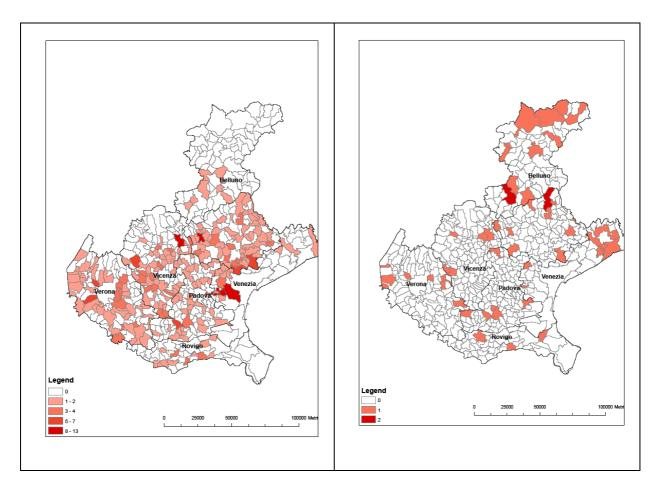


Figure 7 Number of historical villas (a) and of historical districts (b)

Table 1 Descriptive statistics of the variables

	Minimum	Maximum	Mean	Std. Deviation
Min price (€per m²) area in central area	383	1750	778.90	182.96
Max price (€per m²) area in central area	547	2152	976.59	238.26
Min price (€per m²) area in peripheral area	332	1412	624.53	149.96
Max price (€per m²) area in peripheral area	448	1631	835.94	178.39
Motorway accessibility	0	1	0.05	0.22
Regional road accessibility	0	1	0.80	0.40
Railway accessibility	0	1	0.26	0.44
Municipality % area with urban infrastructures	0	47.35	8.33	7.33
Municipality % area with woods	0	97.83	19.98	28.89
Municipality % area with meadows or pastures	0	58.99	3.65	8.32
Municipality % area with arable land	0	100.00	62.45	32.84
Municipality % area with orchards or vineyards	0	72.73	2.79	8.24
Municipality % area with high mountains	0	25.76	0.55	2.71
Municipality % area with rivers, lakes or coast	0	71.41	2.16	8.11
Municipality % non classified area	0	13.53	0.09	0.62
Landscape index	0	17363.91	99.32	1170.93
Landscape variety index	0	1.45	0.63	0.33
Tourism activity index	0.60	12.53	3.89	1.37
Service activity index	0.08	6.57	0.56	0.63
Central building index	13.43	100.00	73.80	16.77
Age building index	0.37	89.13	17.79	12.95
Building density index	30.53	52.95	42.43	3.14
Population density index	5.70	1632.00	251.97	217.12
Building underutilization index	0	13.10	4.68	2.36
% of families with children	33.33	69.05	59.62	4.19
Employment rate	35.02	60.44	51.17	3.95
% of graduated at high school	7.34	40.59	23.95	5.07
% of self employed	1.52	16.57	6.54	2.05
Residents in 2001	127	51755	6111.82	6225.34
Residents variation between 1991 and 2001	-2024	2938	306.90	563.77
Municipality listed in the Guida del Touring Club Italiano Length of Municipality description in the Guida Touring	0	1	0.83	0.38
Club Italiano	0	354	11.38	24.28
Historical villas	0	13	0.75	1.51
Traditional buildings	0	23	0.19	1.10
Palaces	0	18	0.42	1.71
Historical districts Length of district description in the Guida Touring Club Italiano	0	90	0.09	0.30 5.60
Squares	0	70	0.07	0.66
Fortresses	0	2	0.17	0.32
Religious buildings	0	18	0.09	1.42
Archeological sites	0	18	0.73	0.16

3 ECONOMETRIC ANALYSIS

In order to measure the effect that the built cultural heritage produces on the house market values in the Veneto region we have estimated the following model:

$$Y_{j} = \alpha + \sum_{e=1}^{E} \beta_{jm} ES_{jm} + \sum_{v=1}^{V} \lambda_{jv} VS_{jv} + \sum_{i=1}^{I} \delta_{ji} IS_{ji} + \sum_{d=1}^{D} \omega_{jd} D_{jd} + \sum_{b=1}^{B} \sigma_{jp} BCH_{jp}$$
 (1)

Where:

Y= max/min price in em^2 for a house localized in the central/peripheral area of each municipality;

ES= characteristics of the environment and of the accessibility level, and of the productive structure of each municipality;

VS= landscape variety;

IS= characteristics of the buildings localized in each municipality;

D= characteristics of the population living in each municipality;

BCH= Built Cultural Heritage, that is number of historical villas, traditional buildings, palaces, historical districts, squares, fortresses, religious buildings and archeological sites localized in each municipality.

We estimated four classes of models because we used four different price values for each municipality: the maximum price for a house localized in the central/urbanized area of the municipality; the minimum price for a house localized in the peripheral area of the municipality; the maximum price for a house localized in the peripheral area of the municipality; the minimum price for a house localized in the peripheral area of the municipality. In the following section we will report in detail only about the first class of models as the strongest influence of the built cultural heritage are produced over this class of values⁷.

All the models had been estimated via the OLS stepwise technique introducing the independent variables accordingly to the blocks previously described (1). The variables not statistically significant accordingly to each estimation step had not been prevented from been introduced in the successive one. The specification and the sequence of the variable blocks are based on the literature review, on the data availability constrains, and on the goal of the study, that is the estimation of the value perceived for the built cultural heritage in Veneto. Indeed, the first three blocks represent the characteristics of the supply side of the market (except for the presence of historical buildings), while the forth block depict the characteristics of the demand side of the market, finally the fifth block details the characteristics of the built cultural heritage. In order to verify if the influence produced by the built cultural heritage is strengthen by the presence of tourism or service activities some interaction effects based on these three variables had been introduced in the last two models. The estimates of all the models are reported in table 2⁸.

⁷ Refer to the appendix for the results of the other econometric models.

⁸ historical villas and religious buildings had not been included in the BCH Tourism model because of collinearity problems, for the same reason historical villas, religious buildings and villas*service activities had not been included in the BCH Tourism/Service sector model.

Table 2 Parameters (and standard error) for the maximum price of a house localized in the central/urban area of a municipality

	Extrinsic Supply	Variety Supply	Intrinsic Supply	Demand	Length of description	ВСН	BCH and Tourism	BCH and Tourism
	501.110	5 00 5 1 1	==++0+	440.04.4	444044	44 4 000		/ Service
Constant	731.410	708.714	754.434	419.916	466.916	416.322		478.341
T	28.880	30.240	32.063	153.423	153.464	151.433		150.059
Tourism activity index	121.569	118.084	128.586	126.636	122.471	125.616		126.393
% area with high mountains	16.876 14.738	16.864 15.258	15.241 14.752	14.353 7.652	14.348 7.650	14.094 7.675	13.235 7.744	13.228
% area with high mountains								8.158
% area with orchards or vineyards	3.310	3.303	3.116 2.686	2.862 1.941	2.845 1.889	2.817 1.666	2.787 1.584	2.775 1.604
			0.943	0.825	0.820	0.810	0.806	0.805
% area with rivers, lakes, coast	4.028	3.397	4.320	2.001	2.107	2.120		
	1.108	1.134	1.053	0.922	0.917	0.905		
Service activity index	22.100	21.821	16.303					
3.4	7.935	7.901	7.144					
Motorway accessibility	111.315	104.585	98.135					
Railway accessibility	<i>37</i> .885 45.497	<i>37.824</i> 48.788	36.487 50.028					
Ranway accessionity								
% area with urban infrastructures	19.571 8.944	19.533 7.730	18.792					
mrastractares	1.443	1.521						
% area with woods	-0.863	-1.307						
	0.358	0.400						
Landscape variety index		71.509						
		29.488						
Age building index			-2.597	-2.140	-2.518	-2.460	-2.610	-2.563
			0.703	0.580	0.593	0.573	0.567	0.565
Building density index				-7.322	-8.093	-7.605	-7.968	-7.831
				2.514	2.515	2.473	2.455	2.451
Population density index			0.359					
			0.046					
Residents in 2001				0.013	0.011	0.011	0.011	0.011
				0.001	0.002	0.001	0.001	0.001
% of graduated at high				8.542	8.094	7.514	6.902	6.849
school				1.846	1.842	1.819	1.813	1.811
% of self employed				1.040	18.848	17.248		16.709
% of sen employed				4.518	4.492	4.439	4.417	4.416
Employment rate				8.068	8.246	9.074		8.467
Employment rate				1.990	1.980	1.973		1.947
Length of municipality					0.950			
description								
					0.344			
Historical districts						86.860	76.438	
						23.748	23.807	
Historical villas						13.155		
						4.796		04.54
Archeological sites						88.416		81.516
						41.618	4	41.306
Villas and tourism							41.610	41.035
							9.732	9.731
Districts and service sector								16.671
	1						ı	4.855
R2adj	0.359	0.364	0.408	0.550	0.555	0.569	0.573	0.574

The R²adj relative to the first model shows that the characteristics of the context where the houses are localized influence their market price quite significantly, as the model is able to explain more that 35% of the data variability. The most important characteristics (in terms of standardized coefficients) influencing the market price values are the concentration of tourism or service activities (possibly because they are high value added activities that are typically localized in nice locations and that generally invest part of their profits to ameliorate the urban context as a mean to attract new customers), followed by the presence of highly infrastructured areas (because they tend to offer more and qualitatively better public services), and the closeness to high mountain or costal areas (because they generally present better environment and landscapes), while the presence of woods tends to lower the price market (probably because it reduces the landscape view). In line with the empirical results reported in the literature and with our *a-priori*, the accessibility level, relatively to both the motorway and the rail station, significantly positively influences the market price, although this influence tends to decrease as the models are specified with other variables, probably because the accessibility level is quite high and uniformly distributed all over the region.

The econometric estimates of the second model confirm the previous results and demonstrate that also the landscape variety is a relevant factor influencing the house market price, as the R^2 adj increases to 0.364.

If the variables describing the characteristics of the settlements and the houses are introduced in the model (the third one) the R²adj increases up to 0.408. The most important ones are the population density index and the age building index associated, respectively, with a positive and a negative effect on the market price. They are both in line with our *a-priori* as the first one is possibly accompanied by pressures from the demand side of the market, while the second one may characterize built environment with low quality (at least in terms of technical features, for example elevators, frames, ...) or high maintenance cost.

Introducing the demand side variables the explanatory capacity of the model increase substantially, raising up to 0,55, and although the tourism index maintains its predominant importance determining the market price, the number of residents is as important as the tourism one (probably because it is indicative of higher pressured of the demand side over the market price), followed by the percentage of graduated residents, the percentage of self employed, and the employment rate (which are all indicative, instead, of higher income level and so of higher willingness to pay for a house). It is worth noting that as we introduce in the model the demand side characteristics many supply side features that previously appeared to be statistically significant, are not anymore (service activity index, accessibility indexes, % urbanized or woody areas, landscape variety).

In order to get a general idea of the importance that the build cultural heritage produces over the house market price we specified a fifth model including the number of rows describing each municipality as reported in the *Guida del Touring Club Italiano*, and it is interesting to notice that its coefficient is positive and statistically significant, ranking before the supply characteristics in terms of standardized coefficients (except for the tourism index).

In the sixth model the build cultural heritage is depicted with nine variables making the R²adj rise to 0,569 and showing that the historical villas, the historical districts, and the archeological sites do positively and statistically significantly influence the house market price. Moreover, introducing the historical villas and districts variables as interaction terms with the tourism and service sector indexes the explanatory capacity of the model gets even higher, R²adj equal to 0,574 demonstrating that the positive effects produced by the build cultural heritage over the house market price is strengthen if there is a higher concentration of these kind of activities.

As our goal was to quantify the positive externalities produced by the build cultural heritage, we used our results (based both on the maximum and the minimum price per m² relative to the municipality central areas) to estimate in monetary terms the value that the people living in the Veneto region perceive due to these resources. Specifically, on the bases of the building density index (m² per dweller) and on the number of residents living in the central area of each municipality, we estimated the m² characterizing each municipal central area, and we multiplied this value by the number of villas localized in each municipality and by the estimated premium for the maximum price, €12,8, and for the minimum price, €3,43. The positive externalities we calculated for the historical villas analyzed in this study are depicted in table 3. Our results show that on average the positive externalities produced by each villa are within the range 3.3 - 5.1 millions of euros, and that if the villa is located in a tourist context (that is a municipality with a high tourist activity index) the value of its positive externalities are even higher ranging from 3,5 to 7 million euros. The effect produced by all the villas we have included in our analysis is in the range 1,4-2,2 billions of euros, but if we consider the synergic effect produced by the tourism too the total positive externalities value is within a range of 1,5-3 billions of euros.

It should be noticed that our estimates are probably smaller than the real value as (1) we only analyzed the influence produced by 429 villas, but there are many more villas in the Veneto region we did not take into account for; (2) we estimated only the effect that these villas produce on the market price of the houses localized in the central urbanized areas of the municipalities; (3) the hedonic price methodology allows to measure only the indirect use value, but it is not able to capture option value, and the non-use values, (4) we constrained our results to be the same all over the region, while it is possible to imagine that they differ accordingly to some local spatial scale being even higher in some sub-regional areas.

Table 3 Positive externalities generated by historical villas in the Veneto region

Independent variable	Dependent variable €m²	Value			
independent variable	Dependent variable 4111	Per villa (mil €)	Total (bil €)		
Historical Villas	Min	3,3	1,4		
Thistorical villas	Max	5,1	2,2		
Historical Villas and Tourism	Min	3,5	1,5		
Thistorical vinas and Tourism	Max	7,0	3,0		

4 CONCLUSIONS

We titled this paper with a question, that is if and how much we care about build cultural heritage. In order to answer to this question we studied the house market of the Veneto region. Specifically we collected information about the characteristics of the supply and demand side of the market at the municipality level, and we econometrically analyzed these data via the hedonic price methodology. We estimated several linear models expressing the maximum /minimum price per m² of the houses localized in the central areas of each municipality as a function of the features of the environmental and productive context where they are located, of the technical qualities of the buildings on average characterizing each municipality, of the population living in each municipality, and of the presence and typology of built cultural heritage. On the basis of the results that we have obtained we can conclude that historical buildings, and more specifically, historical villas, do produce some external benefits and that they are quantifiable in monetary terms within a range between 3,3 and 7 millions euros each. This is almost certainly a biased value of the total economic value of a historical villa, as it does not take into account the option and non-use value, but it is a statistically significant starting point for feature, more precise research on the matter, for instance analyzing if the models we have estimated at the regional level are valid also at the local level or estimating the spatial dimension of the influence produced by the built cultural heritage on the house market. It should be noticed, finally, that the estimated values provide a useful reference point for conservation policies design and financing. Indeed, it is easy to demonstrate that the amount of public resources actually allocated for conservation activities is much smaller than the value of the positive externalities produced by these kind of buildings.

5 BIBLIOGRAPHY

- Asabere P.K., Hackey G., Grubaugh S. (1989), "Architecture, historic zoning, and the value of homes", *Journal of Real estate and Economics*, 2: 181-195.
- Asabere P.K., Huffman F.E., Medhian S. (1994), "The adverse impacts of local historic designation: the case of small apartment buildings in Philadelphia", *Journal of Real Estate Finance and Economics*, 8: 225-234.
- Atzeni, S., Dettori, B., Usai, S. (2004), "L'econometria per le indagini territoriali. Appunti metodologici e un'applicazione alla Sardegna", *Quaderni di lavoro CRENOS*, Università di Cagliari e di Sassari.
- Blomquist G.C., Berger M.C., Hoehn J.P. (1988), "New estimates of quality of life in urban areas", *The American Economic Review*, 78(1): 89-107.
- Bitter, C., Gordon F. Mulligan, Dall'erba S. (2006), "Incorporating spatial variation in housing attribute prices: A comparison of geographically weighted regression and the spatial expansion method", *Munich Personal RePEc Archive Paper No. 1379*, Department of Geography and Regional Development, The University of Arizona, Tucson, Arizona.
- Clark D.E., Herrin W.E. (1997), "Historical preservation and home sale prices: evidence from the Sacramento housing market", *Review of Regional Studies*, 27(1): 29-48.
- Coulson N.E., Lahr M.L. (2005), "Gracing the land of Elvis and Beale Street: historic designation and property values in Memphis", *Real Estate Economics*, 33(3): 487-507.
- Coulson N.E., Leichenko R.M. (2001), "The internal and external impact of historical designation on property values", *Journal of Real estate and Economics*, 23(1): 113-124.
- Deodhar V. (2004), "Does the housing market value heritage?", *Research paper, Macquarie University*, Department of Economics, http://www.econ.mq.edu.au/research/2004>.
- Di Maio A. (2004), "La valutazione economica del bene culturale: una rassegna critica", *Queste Istituzioni*, 132: 105-123, Roma.
- Di Maio A., De Simone E. (2006), "Alcune riflessioni economiche sulla fruizione dei beni culturali", Web Journal on Cultural Patrimony, http://www.webjournal.unior.it.
- Eftec (2005), Valuation of the historic environment. The scope for using results of valuation studies in the appraisal and assessment of heritage-related projects and programmes, Report to English Heritage, the Heritage Lottery Fund, the Department for Culture, Media and Sport and the Department for Transport, http://www.english-heritage.org.uk.
- Ford D. (1989), "The effect of historic district designation on single-family home prices", Journal of the American Real Estate and Urban Economics Association, 17(3): 353-362.
- Fotheringham, A., Brunsdon, C., Charlton, M. (2002), *Geographically weighted regression*, Wiley, Chichester (UK).

- Getty Conservation Institute (1998), *Economics and heritage conservation*. A meeting organized by the Getty Conservation Institute, ed. R. Mason, http://www.getty.edu/conservation/>.
- Getty Conservation Institute (2000), *Values and heritage conservation*, ed. E. Avrami, in particulare: Throsby D., "Economic and cultural value in the work of creative artists", http://www.getty.edu/conservation/>.
- Halvorsen R., Palmquist R. (1980), "The interpretation of dummy variables in semilogarithmic equations", *The American Economic Review*, 70(3): 474-475.
- Leichenko R., Coulson N.E., Listokin D. (2001), "Historic preservation and residential property values: an analysis of Texas cities", *Urban Studies*, 38(11): 1973-1987.
- LeSage, J. (1998), Spatial Econometrics, *Working Paper*, Department of Economics, University of Toledo.
- Moorhouse J.C., Smith M.S. (1994), "The market for residential architecture: 19th century row houses in Boston's South End", *Journal of Urban Economics*, 35: 267-277.
- Mossetto G., Vecco M. (2001), *Economia del patrimonio monumentale*, Franco Angeli, Milano.
- Musgrave, R. A. (1959), The Theory of Public Finance, McGraw-Hill, New York.
- Navrud S., Ready R.C. (2002), Valuing cultural heritage: applying environmental valuation techniques to historic buildings, monuments and artifacts, Edward Elgar, Cheltenham.
- Nuti F. (1987), L'analisi costi-benefici, Il Mulino, Bologna.
- Pearce, D.W., Turner, R.K. (1991), *Economia delle risorse naturali e dell'ambiente*, Bologna, Il Mulino.
- Plaut S., Uzulena E. (2006), "Architectural design and the value of housing in Riga, Latvia" *International Real Estate Review*, 9(1): 112-131.
- Roback J. (1982), "Wages, rents, and the quality of life", *The Journal of Political Economy*, 90(6): 1257-1278.
- Rosato P., Breil M., Dallavalle M., Giupponi C. (2006), "La valutazione del miglioramento urbano nel centro storico di Venezia: un approccio edonico-gerarchico", in particolare: "Il metodo edonimetrico", *Rapporti sullo sviluppo sostenibile*, http://www.feem.it.
- Schaeffer P.V., Millerick C.A. (1991), "The impact of historic designation on property values: an empirical study", *Economic Development Quarterly*, 5: 301-333.
- Sirchia G. (2000), La valutazione dei beni culturali, Carocci, Roma.
- Tagliafierro C. (2005), "La stima del valore del paesaggio nei modelli edonici spaziali: un'applicazione nel mercato immobiliare di massa Lubrense", *Rivista di Economia Agraria*, a. LX, 3: 577-599.
- Throsby D. (2001), *Economics and culture*, Cambridge University Press, Cambridge.

United Nations Educational, Scientific and Cultural Organisation - UNESCO (1972), Convention concerning the protection of the world cultural and natural heritage, http://www.unesco.org.

Table 4 Parameters (and standard error) for the minimum price of a house localized in the central/urban area of a municipality

	Extrinsic Supply	Variety Supply	Intrinsic Supply	Demand	Length of municipality	ВСН	BCH and
					description		Tourism / Service
Constant	594.168	577.307	583.435	100.436	100.436	119.750	124.664
	23.229	24.302	27.084	151.370	151.370	151.107	150. 4 25
Tourism activity index	86.201	80.730	81.546	86.727	86.727	87.097	81.650
	12.519	12.702	11.861	11.326	11.326	11.264	11.314
% area with high mountains	13.667	14.238	12.690	9.267	9.267	9.177	9.917
	2.646	2.648	2.443	2.351	2.351	2.343	2.344
% non classified area	-27.738	-27.720	-24.830				
	10.654	10.614	10.119				
% area with urban infrastructures	5.884	5.063	-6.255				
	1.156	1.207	2.041				
Service activity index	24.793	24.619	24.579				
	6.412	6.388	6.003				
Railway accessibility			31.065				
			14.470				
% area with woods	-0.862	-1.155					
	0.281	0.309					
Motorway accessibility	64.304	60.101					
	29.461	29.411					
Landscape variety index		52.436	66.231				
		23.055	20.758				
Age building index			-2.864	-1.799	-1.799	-1.977	-1.954
			0.570	0.492	0.492	0.494	0.490
Building density index			0.070	-5.324	-5.324	-5.708	-5.583
				2.088	2.088	2.080	2.070
Population density index			0.408	2.000	2.000	2.000	2.070
Topulation density index			0.064				
Residents in 2001			0.004	0.008	0.008	0.007	0.007
residents in 2001				0.001	0.001	0.001	0.001
% of self employed				16.560	16.560	15.699	15.256
70 of self employed				3.726	3.726	3.714	3.709
% of graduated at high school				6.672	6.672	6.199	
70 of graduated at high sensor				1.538	1.538	1.536	1.535
Employment rate				6.498	6.498	6.796	6.553
2mprojinone rato				1.909	1.909	1.912	1.899
% of families with children				3.918	3.918	3.886	4.084
, or runnies with children				1.913	1.913	1.901	1.895
Historical districts				1.313	1.913	38.939	1.030
Thistorical districts							
Historical villas						19.758	
THSOHCAL VIHAS						8.357	
TT' / 1 11 4/ 1 1 1 1						3.987	
Historical villas*tourist activity index							20.518
							8.098
Historical districts*service activity index							8.572
 	1						4.054
R2adj	0.297	0.302	0.366	0.486	0.486	0.492	0.496

NOTE DI LAVORO DELLA FONDAZIONE ENI ENRICO MATTEI

Fondazione Eni Enrico Mattei Working Paper Series

Our Note di Lavoro are available on the Internet at the following addresses:

http://www.feem.it/Feem/Pub/Publications/WPapers/default.htm http://www.ssrn.com/link/feem.html http://www.repec.org http://agecon.lib.umn.edu http://www.bepress.com/feem/

NOTE DI LAVORO PUBLISHED IN 2008

		NOTE DI LAVORO I OBLISHED IN 2008
CCMP	1.2008	Valentina Bosetti, Carlo Carraro and Emanuele Massetti: Banking Permits: Economic Efficiency and
		<u>Distributional Effects</u>
CCMP	2.2008	Ruslana Palatnik and Mordechai Shechter: Can Climate Change Mitigation Policy Benefit the Israeli Economy?
		A Computable General Equilibrium Analysis
KTHC	3.2008	Lorenzo Casaburi, Valeria Gattai and G. Alfredo Minerva: Firms' International Status and Heterogeneity in
		Performance: Evidence From Italy
KTHC	4.2008	Fabio Sabatini: Does Social Capital Mitigate Precariousness?
SIEV	5.2008	Wisdom Akpalu: On the Economics of Rational Self-Medication
CCMP	6.2008	Carlo Carraro and Alessandra Sgobbi: Climate Change Impacts and Adaptation Strategies In Italy. An
		Economic Assessment
ETA	7.2008	Elodie Rouvière and Raphaël Soubeyran: Collective Reputation, Entry and Minimum Quality Standard
IEM	8.2008	Cristina Cattaneo, Matteo Manera and Elisa Scarpa: Industrial Coal Demand in China: A Provincial Analysis
IEM	9.2008	Massimiliano Serati, Matteo Manera and Michele Plotegher: Econometric Models for Electricity Prices: A
		<u>Critical Survey</u>
CCMP	10.2008	Bob van der Zwaan and Reyer Gerlagh: The Economics of Geological CO ₂ Storage and Leakage
KTHC	11.2008	Maria Francesca Cracolici and Teodora Erika Uberti: Geographical Distribution of Crime in Italian Provinces:
		A Spatial Econometric Analysis
KTHC	12.2008	Victor Ginsburgh, Shlomo Weber and Sheila Weyers: Economics of Literary Translation. A Simple Theory and
		<u>Evidence</u>
NRM	13.2008	Carlo Giupponi, Jaroslav Mysiak and Alessandra Sgobbi: Participatory Modelling and Decision Support for
\D\.	1.4.2000	Natural Resources Management in Climate Change Research
NRM	14.2008	Yaella Depietri and Carlo Giupponi: Science-Policy Communication for Improved Water Resources
CCI ID	15.2000	Management: Contributions of the Nostrum-DSS Project
CCMP	15.2008	Valentina Bosetti, Alexander Golub, Anil Markandya, Emanuele Massetti and Massimo Tavoni: Abatement Cost
KTHO	1 < 2000	Uncertainty and Policy Instrument Selection under a Stringent Climate Policy. A Dynamic Analysis
KTHC	16.2008	Francesco D'Amuri, Gianmarco I.P. Ottaviano and Giovanni Peri: The Labor Market Impact of Immigration in
KTHC	17.2008	Western Germany in the 1990's Jean Gabszewicz, Victor Ginsburgh and Shlomo Weber: Bilingualism and Communicative Benefits
CCMP	18.2008	Benno Torgler, María A.GarcíaValiñas and Alison Macintyre: Differences in Preferences Towards the
CCMF	16.2006	Environment: The Impact of a Gender, Age and Parental Effect
PRCG	19.2008	Gian Luigi Albano and Berardino Cesi: Past Performance Evaluation in Repeated Procurement: A Simple Model
rkeo	19.2008	of Handicapping
CTN	20.2008	Pedro Pintassilgo, Michael Finus, Marko Lindroos and Gordon Munro (lxxxiv): Stability and Success of
CIII	20.2000	Regional Fisheries Management Organizations
CTN	21.2008	Hubert Kempf and Leopold von Thadden (lxxxiv): On Policy Interactions Among Nations: When Do
CIII	21.2000	Cooperation and Commitment Matter?
CTN	22.2008	Markus Kinateder (lxxxiv): Repeated Games Played in a Network
CTN	23.2008	Taiji Furusawa and Hideo Konishi (lxxxiv): Contributing or Free-Riding? A Theory of Endogenous Lobby
0111	20.2000	Formation
CTN	24.2008	Paolo Pin, Silvio Franz and Matteo Marsili (lxxxiv): Opportunity and Choice in Social Networks
CTN	25.2008	Vasileios Zikos (lxxxiv): R&D Collaboration Networks in Mixed Oligopoly
CTN	26.2008	Hans-Peter Weikard and Rob Dellink (lxxxiv): Sticks and Carrots for the Design of International Climate
		Agreements with Renegotiations
CTN	27.2008	Jingang Zhao (lxxxiv): The Maximal Payoff and Coalition Formation in Coalitional Games
CTN	28.2008	Giacomo Pasini, Paolo Pin and Simon Weidenholzer (Ixxxiv): A Network Model of Price Dispersion
CTN	29.2008	Ana Mauleon, Vincent Vannetelbosch and Wouter Vergote (lxxxiv): Von Neumann-Morgenstern Farsightedly
		Stable Sets in Two-Sided Matching
CTN	30.2008	Rahmi İlkiliç (lxxxiv): Network of Commons
CTN	31.2008	Marco J. van der Leij and I. Sebastian Buhai (lxxxiv): A Social Network Analysis of Occupational Segregation
CTN	32.2008	Billand Pascal, Frachisse David and Massard Nadine (lxxxiv): The Sixth Framework Program as an Affiliation
		Network: Representation and Analysis
CTN	33.2008	Michèle Breton, Lucia Sbragia and Georges Zaccour (lxxxiv): <u>Dynamic Models for International Environmental</u>
		Agreements

PRCG	34.2008	Carmine Guerriero: The Political Economy of Incentive Regulation: Theory and Evidence from US States
IEM	35.2008	Irene Valsecchi: Learning from Experts
PRCG	36.2008	P. A. Ferrari and S. Salini: Measuring Service Quality: The Opinion of Europeans about Utilities
ETA	37.2008	Michele Moretto and Gianpaolo Rossini: Vertical Integration and Operational Flexibility
CCMP	38.2008	William K. Jaeger and Van Kolpin: The Environmental Kuznets Curve from Multiple Perspectives
PRCG	39.2008	Benno Torgler and Bin Dong: Corruption and Political Interest: Empirical Evidence at the Micro Level
KTHC	40.2008	Laura Onofri, Paulo A.L.D. Nunes, Jasone Cenoz and Durk Gorter: Language Diversity in Urban Landscapes:
KIIIC	40.2000	An econometric study
CTN	41.2008	Michel Le Breton, Valery Makarov, Alexei Savvateev and Shlomo Weber (lxxxiv): Multiple Membership and
CIN	41.2006	Federal Sructures
NRM	42.2008	Gideon Kruseman and Lorenzo Pellegrini: Institutions and Forest Management: A Case Study from Swat,
INKIVI	42.2006	9 -
CIEV	42 2000	Pakistan
SIEV	43.2008	Pietro Caratti and Ludovico Ferraguto: Analysing Regional Sustainability Through a Systemic Approach: The
T/T/I/G	44.2000	Lombardy Case Study
KTHC	44.2008	Barbara Del Corpo, Ugo Gasparino, Elena Bellini and William Malizia: Effects of Tourism Upon the Economy
		of Small and Medium-Sized European Cities. Cultural Tourists and "The Others"
CTN	45.2008	Dinko Dimitrov and Emiliya Lazarova: Coalitional Matchings
ETA	46.2008	Joan Canton, Maia David and Bernard Sinclair-Desgagné: Environmental Regulation and Horizontal Mergers
		in the Eco-industry
ETA	47.2008	Stéphane Hallegatte: A Proposal for a New Prescriptive Discounting Scheme: The Intergenerational Discount
		Rate
KTHC	48.2008	Angelo Antoci, Paolo Russu and Elisa Ticci: Structural Change, Environment and Well-being: Interactions
		Between Production and Consumption Choices of the Rich and the Poor in Developing Countries
PRCG	49.2008	Gian Luigi Albano, Federico Dini Roberto Zampino and Marta Fana: The Determinants of Suppliers'
		Performance in E-Procurement: Evidence from the Italian Government's E-Procurement Platform
CCMP	50.2008	Inmaculada Martínez-Zarzoso: The Impact of Urbanization on CO2 Emissions: Evidence from Developing
		Countries
KTHC	51.2008	Michele Moretto and Sergio Vergalli: Managing Migration through Quotas: an Option-theory Perspective
KTHC	52.2008	Ugo Gasparino, Elena Bellini, Barbara Del Corpo and William Malizia: Measuring the Impact of Tourism
		Upon Urban Economies: A Review of Literature
ETA	53.2008	Reyer Gerlagh, Snorre Kverndokk and Knut Einar Rosendahl: Linking Environmental and Innovation Policy
KTHC	54.2008	Oguzhan C. Dincer and Burak Gunalp: Corruption, Income Inequality, and Poverty in the United States
PRCG	55.2008	Carmine Guerriero: Accountability in Government and Regulatory Policies: Theory and Evidence
KTHC	56.2008	Tanmoyee Banerjee (Chatterjee) and Nilanjana Mitra: Export, Assembly-line FDI or FDI with the Possibility of
KIIIC	30.2000	Technology Diffusion: Optimal Entry Mode for Multinationals
ETA	57.2008	Xavier Pautrel: Environmental Policy, Education and Growth: A Reappraisal when Lifetime Is Finite
CCMP	58.2008	Natalia Zugravu, Katrin Millock and Gérard Duchene: The Factors Behind CO2 Emission Reduction in
CCIVII	36.2006	Transition Economies
NRM	50 2009	Benno Torgler, María A.García-Valiñas and Alison Macintyre: Justifiability of Littering: An Empirical
INKIVI	59.2008	
CIEV	co 2000	Investigation Ref. Dec. 10. 11. 11. 11. 11. 11. 11. 11. 11. 11
SIEV	60.2008	Paolo Rosato, Anna Alberini, Valentina Zanatta and Margaretha Breil: Redeveloping Derelict and Underused
CITIN I	61.2000	Historic City Areas: Evidence from a Survey of Real Estate Developers
CTN	61.2008	Ricardo Nieva: Networks with Group Counterproposals
CTN	62.2008	Michael Finus and Dirk T.G. Rübbelke: Coalition Formation and the Ancillary Benefits of Climate Policy
SIEV	63.2008	Elisabetta Strazzera, Elisabetta Cerchi and Silvia Ferrini: A Choice Modelling Approach for Assessment of Use
		and Quasi-Option Values in Urban Planning for Areas of Environmental Interest
SIEV	64.2008	Paolo Rosato, Lucia Rotaris, Margaretha Breil and Valentina Zanatta: Do We Care about Built Cultural
		Heritage? The Empirical Evidence Based on the Veneto House Market

(lxxxiv) This paper was presented at the 13th Coalition Theory Network Workshop organised by the Fondazione Eni Enrico Mattei (FEEM), held in Venice, Italy on 24-25 January 2008.

	2008 SERIES
CCMP	Climate Change Modelling and Policy (Editor: Carlo Carraro)
SIEV	Sustainability Indicators and Environmental Valuation (Editor: Anil Markandya)
NRM	Natural Resources Management (Editor: Carlo Giupponi)
KTHC	Knowledge, Technology, Human Capital (Editor: Gianmarco Ottaviano)
IEM	International Energy Markets (Editor: Matteo Manera)
CSRM	Corporate Social Responsibility and Sustainable Management (Editor: Giulio Sapelli)
PRCG	Privatisation Regulation Corporate Governance (Editor: Bernardo Bortolotti)
ETA	Economic Theory and Applications (Editor: Carlo Carraro)
CTN	Coalition Theory Network